Encyclopedia of Material Culture in the Biblical World

A New Biblisches Reallexikon



Encyclopedia of Material Culture in the Biblical World

A New Biblisches Reallexikon



Encyclopedia of Material Culture in the Biblical World

A New Biblisches Reallexikon

Edited by

Angelika Berlejung (Main Editor)

with

P.M. Michèle Daviau, Jens Kamlah, and Gunnar Lehmann (Area Editors)

Mohr Siebeck

Angelika Berlejung is Professor for "History and Religion of Israel and its Environment" at the Faculty of Theology of the University of Leipzig, an Extraordinary Professor for Ancient Studies at the University of Stellenbosch/South Africa, a Visiting Full Professor for Biblical Archaeology at Bar Ilan University/Israel, and a Full Member of the Saxon Academy of Sciences.

P. M. Michèle Daviau, born 1943; studied Classics, theology, Biblical Studies and Archaeology as well as Near Eastern Archaeology; 1990 PhD; Professor Emerita of Near Eastern Archaeology at Wilfrid Laurier University and Director of the Wadi ath-Thamad Project in Jordan.

Jens Kamlah, born 1962; studied Protestant Theology, Biblical Archeology and Ancient Near Eastern Archeology; 1999 PhD; 2005 habilitation; since 2008 director of the Biblical Archaeological Institute at the University of Tübingen.

Gunnar Lehmann, born 1955; studied Near Eastern Archaeology; 1993 PhD; currently Full Professor for Archaeology at the Ben-Gurion University, Israel.

ISBN 978-3-16-148966-2 / eISBN 978-3-16-161431-6 DOI 10.1628/978-3-16-161431-6

The Deutsche Nationalbibliothek lists this publication in the Deutsche Nationalbibliographie; detailed bibliographic data are available at *http://dnb.dnb.de*.

© 2022 Mohr Siebeck Tübingen, Germany. www.mohrsiebeck.com

This book may not be reproduced, in whole or in part, in any form (beyond that permitted by copyright law) without the publisher's written permission. This applies particularly to reproductions, translations and storage and processing in electronic systems.

The book was typeset by epline in Böblingen using Charis typeface, printed on non-aging paper by Gulde-Druck in Tübingen and bound by Spinner in Ottersweier.

Printed in Germany.

Table of Contents

Foreword (A. Berlejung)	VII
Abbreviations	IX XIII
Introduction to the History and Concept of the EBWI. Chronological Problems and the Chro- nology of the Encyclopedia of Material Culture of the Biblical World	XVII
(<i>G. Lehmann</i>) II. Archaeology and Cultural History	XIX
(A. M. Maeir)	XXIX
III. Epigraphy (K. Beyer)	LIV
IV. Iconography (A. Berlejung)	LXIII
Agriculture and Agricultural Tools	
(O. Borowski)	1
(O. Borowski)	18
Amulet/s (A. Berlejung)	29
Animal Burial/s (J. Kamlah)	37
Animal Horn/s (E. F. Maher)	41
Animal Husbandry (G. Lehmann)	46
Apiculture – Bees, Honey, Wax	
(U. Hübner)	54
Archive/s and Library/Libraries (K. Beyer)	57
Asphalt (J. Klemm)	64
Baking (J. R. Ebeling)	66
Basket and Basketry (O. Shamir)	70
Bath/s and Bathing (F. Hagemeyer)	73
Beer (J. F. Quack)	79
Bridge/s (A. M. Bagg)	83
Building Material/s (<i>N. Franklin</i>)	85
Building Ornaments (J. Dietrich)	93
Calendar/s and Calculation of Time	4.0-
(J. C. VanderKam)	107
Canopy/Canopies and Curtain/s	
(W. Zwickel)	115
Chariot/s and Chariotry (J. L. Wright)	117
City/Cities (G. Lehmann)	129
Clothes/Clothing and Nudity (A. Berlejung)	164
Colors and Dyes (E. Völling)	181
Construction Technique/s (N. Franklin)	187
Cosmetic/s (A. E. Killebrew)	195
Courtyard/s (U. Zwingenberger)	198
Cultic Equipment (J. Bretschneider)	204
Dairy Products and Milk (<i>T. Staubli</i>)	224
Demon/s (N. P. Heeßel)	233
Divination, Media of (<i>R. Schmitt</i>)	238
Divination, Media of (K. Schnutt) \dots	230

Foreword (A. Berlejung)	VII	Drugs and Poisons (U. Hübner)	248
		Enforcement, Torture, and Execution	
Abbreviations	IX	(W. Zwickel)	251
List of Maps and Figures	XIII	Fabric and Textiles (J. H. Boertien)	253
		Fibula/ae (<i>G. Lehmann</i>)	258
Introduction to the History and Concept		Finance (U. Hübner)	260
of the EBW	XVII	Fishing (J. K. Zangenberg)	269
I. Chronological Problems and the Chro-		Food Preparation, Cooking	
nology of the Encyclopedia of Material		(P. M. M. Daviau)	279
Culture of the Biblical World		Forest/s and Forestry (<i>N. Liphschitz</i>)	283
(G. Lehmann)	XIX	Fortifications/Fortresses (K. H. Keimer)	297
II. Archaeology and Cultural History		Furniture (E. Fischer/D. Wicke)	306
(A. M. Maeir)	XXIX	Garden/s and Garden Culture (LA. Bedal)	317
III. Epigraphy (K. Beyer)	LIV	Gate/s (R. Chadwick)	323
IV. Iconography (A. Berlejung)	LXIII	Gem/s (A. Nunn)	333
		Glass (M. O'Hea)	344
Agriculture and Agricultural Tools		Glaze/s and Faience/s (A. Nunn)	358
(O. Borowski)	1	Glue/s (J. Klemm)	373
Altar/s (J. Bretschneider)	18	Hairstyle/s (S. Schroer/P. Wyssmann)	374
Amulet/s (A. Berlejung)	29	Horse/s and Horse Care (D. Cantrell)	389
Animal Burial/s (J. Kamlah)	37	House/s (A. Faust)	395
Animal Horn/s (E. F. Maher)	41	Hunt/Hunting (P. Riede)	408
Animal Husbandry (G. Lehmann)	46	Hybrid Creature/s (O. Keel)	417
Apiculture – Bees, Honey, Wax		Iconography of Animals (Mammals)	
(U. Hübner)	54	(J. Eggler)	431
Archive/s and Library/Libraries (K. Beyer)	57	Iconography of Animals (Non-mammalian	
Asphalt (J. Klemm)	64	Animals) (J. Eggler)	443
Baking (J. R. Ebeling)	66	Iconography of Divine Beings \rightarrow Idol	
Basket and Basketry (O. Shamir)	70	Iconography of Human Beings	4=0
Bath/s and Bathing (F. Hagemeyer)	73	(I. Cornelius)	459
Beer (J. F. Quack)	79	Iconography of Plant/s (J. Dietrich)	475
Bridge/s (A. M. Bagg)	83	Idol/s: Male – Female – Zoomorphic	100
Building Material/s (<i>N. Franklin</i>)	85	(A. Berlejung)	489
Building Ornaments (J. Dietrich)	93	Insignia (A. Berlejung)	530
Calendar/s and Calculation of Time	107	Ivory Carving/s (C. E. Suter)	539
(J. C. VanderKam)	107	Jewelry (A. Golani)	556
Canopy/Canopies and Curtain/s	115	Lamp/s (H. Srzednicki)	571
(W. Zwickel)	115	Leather and Tanning (<i>G. Lehmann</i>)	578
Chariot/s and Chariotry (J. L. Wright)	117	Litter – Garbage – Waste; Recycling	F01
City/Cities (G. Lehmann)	129	(U. Hübner)	581
Clothes/Clothing and Nudity (A. Berlejung)	164	Lock/s and Bar/s (M. Gerhards/	F04
Colors and Dyes (<i>E. Völling</i>) Construction Technique/s (<i>N. Franklin</i>)	181 187	H. M. Niemann)	584 588
		Magic (R. Schmitt)	
Cosmetic/s (A. E. Killebrew)	195 198		596
Courtyard/s (U. Zwingenberger)		Medical Instruments (P. M. M. Daviau)	604
Cultic Equipment (<i>J. Bretschneider</i>) Dairy Products and Milk (<i>T. Staubli</i>)	204 224	Medicine (HH. Krause/C. Manzke) Metal/s, Precious (P. M. M. Daviau)	609 617
Demon/s (N. P. Heeßel)	224 233	Metal Working and Casting (C. J. Gohm)	623
Divination, Media of (<i>R. Schmitt</i>)	233 238	Midwifery and Contraceptive/s	023
Door/s (<i>M. Novák</i>)	238 245	(<i>C. Manzke</i>)	641
POOL 9 (111. 140, m/l)	270	$(0, minimulto), \dots, \dots, \dots, \dots, \dots, \dots, \dots, \dots, \dots, \dots$	071

Millstone/s and Mortar/s (J. R. Ebeling)	648
Mining and Metallurgy (A. Hauptmann)	651
Mirror/s (A. E. Killebrew)	660
Moon/Crescent (I. Cornelius)	662
Mural Painting/s and Frescoes	
(I. Cornelius)	669
Music, Musical Instruments (T. W. Burgh) .	676
Nutrition/Food (H. J. Bruins)	686
Oil and Olive/s (R. Frankel)	700
Ointment/s and Anointing Vessels	
(H. Genz)	709
Oven/s and Hearth/s	
(P. M. M. Daviau/N. M. Heymans)	717
Palace/s (<i>M. Novák</i>)	721
Pottery (G. Lehmann)	733
Raising and Leavening Agents	
(J. R. Ebeling)	767
Resin/s (S. Riehl/L. Wörner)	770
Roof/s (R. Chadwick)	774
Rope/s and Rope Making (Cordage)	
(O. Shamir)	779
Salt (<i>G. Lehmann</i>)	782
Sanctuary/Sanctuaries (J. Kamlah)	785
Scale/s, Measure/s, and Weight/s	
(R. Kletter)	806
Sculpture/s and Relief/s	
(I. Cornelius/R. Wenning)	819
Seal/s and Sealing/s	
(J. Eggler/C. Uehlinger)	832
Shell/s and Egg Shells (P. M. M. Daviau)	861
Ship/s (S. Wachsmann)	864
Siege/s (K. H. Keimer)	869
Spice/s (S. Riehl/L. Wörner)	879
Spinning (J. H. Boertien)	884
Stair/s and Staircase/s (H. M. Niemann)	889
Standard/s (C. S. Ehrlich)	893
Standing Stone/s (P. M. M. Daviau)	898

Stars and Planets (M. Albani)	905
Stock and Storage (<i>T. Staubli</i>)	918
Sulfur (J. Klemm)	936
Sun and Solar Symbolism (D. Bonatz)	937
Synagogue/s (E. M. Meyers)	947
Tavern/Guesthouse/Hostel/Inn	
(C. S. Ehrlich)	957
Temple \rightarrow Sanctuary	
Tent/s (<i>W. Zwickel</i>)	960
Throne/s (A. Berlejung)	965
Timber and Woodworking (H. Genz)	975
Toilet/s (U. Hübner)	981
Tomb/s (<i>J. Kamlah</i>)	983
Tools/Ground Stone (Y. M. Rowan)	1005
Tool/s, Metal (C. J. Gohm)	1011
Tower/s (H. M. Niemann/M. Gerhards)	1028
Toy/s and Game/s (A. Nunn)	1032
Trade and Transport (G. Lehmann)	1040
Vehicle/s (<i>H. Genz</i>)	1051
Village/s and Rural Settlements (A. Faust)	1055
Viticulture (R. Frankel)	1064
Votive/s (A. R. Lisella)	1075
Water Management (A. M. Bagg)	1094
Water Works, Urban Underground Water	
System/s, and Aqueduct/s (A. M. Bagg)	1112
Weapon/s and Armament (K. H. Keimer)	1122
Weaving (J. H. Boertien)	1139
Writing Material/s, Ink, and Writing Tools	
(J. F. Quack)	1146
Indices	
1. Personal Names	1163
2. Divine Names	1171
3. Place Names	1175
4. Index of Subjects	1209
List of Contributors	1231

Foreword

This volume is the result of an ambitious project and an effort to keep pace with the constant growth of archaeological material and the advancing results of research. In fact, the greatest challenge for the editors and the authors was to select the most important from the abundance of existing and constantly newly discovered material and to formulate meaningful syntheses. In a way, then, this book is a companion to the ongoing "work in progress" on realia, and by no means a final word.

During our work on this encyclopedia, we became aware of the great achievement Kurt Galling and his team in Tübingen had accomplished in 1977 when they revised the first edition of the *Biblisches Reallexikon* (1937) and had no recourse to modern technology, the internet, or image editing programs. All this was a great help to us. However, this encyclopedia has been made possible primarily through international collegial cooperation with many senior and promising young scholars who never lost their confidence that this longlasting project would finally succeed, as well as through the assistance of many students.

There were a lot of helping hands who supported us in preparing the manuscript, assisting during the redactional processes, collecting literature and images, producing the drawings and captions, and preparing the indices. We would like to mention the research assistants Laura Gonnermann and Felix Hagemeyer as well as the students Birgit Starke, Carlo Simon Christiansen, Ole Depenbrock, and Helena Lindner in Leipzig; and the student Carolin Manzke (b. Meier) and the research assistant Jakob Kempendorf in Tübingen. Special mention should be made of Günter Müller, whose high-quality drawings provide the EBW with a lasting value and special character, and Claus-Jürgen Thornton, who copy-edited this highly complicated manuscript with expertise, precision, and patience.

Last but not least, we want to express our thanks to all the authors who contributed to this book. We are aware of the fact that it took a very long time until this ambitious project was finished; this forced some of the contributors to accept a long time span between the submission of their articles and publication. We thank all of them for their patience and hope that the final result compensates for the delay.

At the end of a long road, I would like to sincerely thank the area editors for their work and patience. Apart from the cooperation in word and deed during the many challenges that such a project entails, the production of the maps and their contents was the sole responsibility of Gunnar Lehmann. The main editor and the area editors have jointly decided on their selection of and assignment to the individual articles. The same is true for the illustrations, which were produced under the supervision of Jens Kamlah. My special thanks go to them as well as to P. M. Michèle Daviau, from whose expertise on Jordan the book could benefit.

Angelika Berlejung (Main Editor) Leipzig, Februar 2022

Abbreviations

I. Ancient Sources	;	Zech	Zechariah
1. Biblical Literature Mal Malachi			Malachi
		1.2. New Testament	
1.1. Hebrew Bible ar		Mt	Matthew
Gen	Genesis	Mk	Mark
Ex	Exodus	Lk	Luke
Lev	Leviticus	John	John
Num	Numbers	Acts	Acts
Dt	Deuteronomy	Rom	Romans
Josh	Joshua	1 Cor	1 Corinthians
Judg	Judges	2 Cor	2 Corinthians
Ruth	Ruth	Gal	Galatians
1 Sam	1 Samuel	Eph	Ephesians
2 Sam	2 Samuel	Phil	Philippians
1 Kgs	1 Kings	Col	Colossians
2 Kgs	2 Kings	1 Thess	1 Thessalonians
1 Chr	1 Chronicle	2 Thess	2 Thessalonic
2 Chr	2 Chronicle	1 Tim	
Ezra	Ezra	2 Tim	1 Timothy
Neh	Nehemiah		2 Timothy
Tob	Tobit	Tit	Titus
Jdt	Judith	Phlm	Philemon
Esth	Esther	Heb	Epistle to the Hebrews
1 Macc	1 Maccabees	Jas	James
2 Macc	2 Maccabees	1 Pet	1 Peter
Ps(s)	Psalms	2 Pet	2 Peter
Job	Job	1 John	1 John
Prov	Proverbs	2 John	2 John
		3 John	3 John
Qoh	Qoheleth or Ecclesiastes	Jude	Jude
Cant	Canticles (Song of Songs)	Rev	Revelation
Wis	Wisdom of Solomon		
Sir	Wisdom of Jesus Ben-Sira	2. Old Testament P	seudenigranha
Isa	Isaiah	2. Old restament	seddepigidpild
Jer	Jeremiah	Let. Aris.	Letter of Aristeas
Lam	Lamentations		-
Bar	Baruch	3. Rabbinic Literat	
Ez	Ezekiel	5. Nabbinic Literati	uie
Dan	Daniel	Mishnah	
Hos	Hosea	m. ʿAbod. Zar.	ʿAbodah Zarah
Joel	Joel	m. 'Ed.	Eduyyot
Am	Amos	m. Kelim	Kelim
Ob	Obadiah	m. Meg.	Megillah
Jonah	Jonah	m. Menaḥ.	Menahot
Mic	Micah	m. Pesah.	Pesahim
Nah	Nahum	11. I Coușt.	1 coujun
Hab	Habakkuk	Jerusalem (Palestini	an) Talmud
Zeph	Zephaniah	y. Roš Haš.	Roš Haš-Šanah
Hag	Haggai	y. Ros Has. y. Sanh.	Sanhedrin
0		y. 5000.	Sullieu II

Babylonian Talmud b. 'Abod. Zar. 'Abodah Zarah b. B. Mesi^ca Baba Mesi^ca b. Ber. Berakot b. Pesah. Pesahim b. Sanh. Sanhedrin b. Šabb. Šahhat

4. Ancient Authors

. ..

Aelian nat. an.	Aelian, De natura animalium
Apic. coq.	Apicius, De re coquinaria
Aristot. hist. an.	Aristotle, Historia animalium
Aristot. pol.	Aristotle, Politica
Athen. deipn.	Athenaios, Deipnosophistae
Aug. serm.	Augustine, Sermones
Cass. var. ep.	Cassiodorus, Variae epistolae
Cic. Att.	Cicero, Epistulae ad Atticum
Cic. sen.	Cicero, Cato maior de senec-
	tute
Clem. Alex. protr.	Clemens Alexandrinus, Pro-
-	trepticus
Colum. rust.	Columella, De re rustica
Curtius hist. Alex.	Quintus Curtius Rufus, Histo-
	ria Alexandri Magni
Diodorus	Diodorus Siculus, Bibliotheca
	historica
Euseb. hist. eccl.	Eusebius, Historia ecclesiasti-
	ca
Euseb. praep. ev.	Eusebius, Praeparatio evange-
Lucost pracpt ett	lica
Galenus simpl.	Galenus, De simplicium medi-
Galeniae emilpir	camentorum facultatibus
Hdt.	Herodotus, Historiae
Hes. op.	Hesiod, Opera et dies
Hom. Il.	Homer, Illiad
Hom. Od.	Homer, Odyssee
Jos. ant.Iud.	Josephus, Antiquitates
Jos. bel.Iud.	Josephus, Bellum Iudaicum
Jos. c.Ap.	Josephus, Contra Apionem
Mart. epigr.	Martial, Epigrammata
Oppian hal.	Oppian, Halieutica
Philo Flacc.	Philo, In Flaccum
Plat. soph.	Plato, Sophista
Plin. nat.	Pliny the Elder, Naturalis
	historia
Plut. Dem.	Plutarch, Demetrios
Tac. hist.	P. Cornelius Tacitus, Historiae
Theocr. id.	Theocritus, Idyllea
Theod. eran.	Theodoret Cyrrhus, Eranistes
Varro rust.	M. Terentius Varro, De re
varo rasti	rustica
Virgil georg.	P. Vergilius Maro, Georgica
Vitruvius	Vitruvius, De architectura
Xen. anab.	Xenophon, Anabasis
Xen. oec.	Xenophon, Oeconomicus
	Menophon, Occononneus

II. Frequently Cited Works

Major reference works which are not listed below, and journals, periodicals, and series are abbreviated according to Siegfried Schwertner, Internationales Abkürzungsverzeichnis für Theologie und Grenzgebiete = International Glossary of Abbreviations for Theology and Related Subjects (Berlin: De Gruyter, ³2014) and/or The SBL Handbook of Style: For Biblical Studies and Related Disciplines (Atlanta: SBL Press, 2014).

- PRITCHARD, J. B. (ed.), ²1969 (1954), ANEP The Ancient Near East in Pictures Relating to the Old Testament, Princeton PRITCHARD, J. B. (ed.), ³1969, Ancient ANET
- Near Eastern Texts Relating to the Old Testament, Princeton Archives Royales de Mari
- ARM
- ATTM BEYER, K., 1984, Die aramäischen Texte vom Toten Meer, Göttingen
- ATTME BEYER, K., 1994, Die aramäischen Texte vom Toten Meer, Ergänzungsband, Göttingen
- ATTM2 BEYER, K., 2004, Die aramäischen Texte vom Toten Meer, Band 2, Göttingen
- CAD The Assyrian Dictionary of the Oriental Institute of the University of Chicago
- CAT DIETRICH, M./LORETZ, O./SANMAR-TÍN, J. (eds.), 1976, Die keilalphabetischen Texte aus Ugarit, AOAT 24.1, Neukirchen-Vluyn, 1976. 2nd enlarged edition: DIETRICH, M./LORETZ, O./ SANMARTÍN, J. (eds.), The Cuneiform Alphabetic Texts from Ugarit, Ras Ibn Hani, and Other Places, Münster, 1995. 3rd enlarged edition: Münster 2013
- CSAJ EGGLER, J./KEEL, O., 2006, Corpus der Siegel-Amulette aus Jordanien, OBO. SA 25, Fribourg/Göttingen
- KEEL, O., 1995, Corpus der Stempel-CSAPI/I siegel-Amulette aus Palästina/Israel: Einleitung [Introduction], OBO.SA 10, Fribourg/Göttingen
- CSAPI/1 KEEL, O., 1997, Corpus der Stempelsiegel-Amulette aus Palästina/Israel: Katalog Band 1, OBO.SA 13, Fribourg/ Göttingen

CSAPI/2 Keel, O., 2009, Corpus der Stempelsiegel-Amulette aus Palästina/Israel: Von den Anfängen bis zur Perserzeit. Katalog Band 2: Von Bahan bis Tell el-Fir, OBO.SA 29, Fribourg/Göttingen

GGG KEEL, O./UEHLINGER, C., ⁵2001 (1992), Göttinnen, Götter und Gottessymbole, QD 134, Freiburg/Basel/ Vienna

Paleolithic

Mesolithic

Natufian

Paleolithic

Mesolithic

Natufian

GGIG	KEEL, O./UEHLINGER, C., 1998, Gods, Goddesses, and Images	PPNA/PPNB/ PPNC	Pre-Pottery Neolithic A–C
	of God in Ancient Israel, transl. T. H. Trapp, Minneapolis	PN/PNA/PNB	Pottery Neolithic/Pottery Neolithic A–B
HAE 1–3	RENZ, J./RÖLLIG, W. (eds.), Hand-	Chalc.	Chalcolithic
	buch der althebräischen Epigra-	EBA	Early Bronze Age
	phik, 3 vols., Darmstadt; Band 1:	EB I	Early Bronze I
	Die althebräischen Inschrif-	EB II	Early Bronze II
	ten, Teil 1: Text und Kommentar	EB III	Early Bronze III
	(HAE 1), 1995; Band 2.1: Die alt-	EB IV = MB I	Early Bronze IV $=$
	hebräischen Inschriften, Teil 2: Zu-		Middle Bronze I
	sammenfassende Erörterungen, Pa-	IBA	Intermediate Bronze Age
	läographie und Glossar (HAE 2.1),	MBA	Middle Bronze Age
	1995; Band 2.2: Materialien zur	MB IIA	Middle Bronze IIA
	althebräischen Morphologie. Siegel	MB IIB	Middle Bronze IIB
	und Gewichte, 2003; Band 3: Texte	LBA	Late Bronze Age
	und Tafeln, 1995	LB I	Late Bronze I
IPIAO 1–4	SCHROER, S./KEEL, O,. 2005–2018,	LB IIA	Late Bronze IIA
	Die Ikonographie Palästinas/Is-	LB IIB	Late Bronze IIB
	raels und der Alte Orient: Eine	Iron Age I	Iron Age I
	Religionsgeschichte in Bildern,	Iron Age IIA	Iron Age IIA
	4 vols., Fribourg/Basel	Iron Age IIB	Iron Age IIB
KAI	DONNER, H./RÖLLIG, W., ³ 1971,	Iron Age IIC	Iron Age IIC
	Kanaanäische und aramäische In-	Bab. period	Babylonian period
1/01 T	schriften, Wiesbaden	Pers. period	Persian period
KTU	see CAT	Hell. period	Hellenistic period
NEAEHL 1–5	STERN, E./LEWINSON-GILBOA, A./	Rom. period	Roman period
	AVIRAM, J. (eds.), The New En- cyclopedia of Archaeological Ex- cavations in the Holy Land, Jerusa-	Byz. period	Byzantine period
	lem, 5 vols.	IV General and Tec	chnical Abbreviations
OEANE 1–5	MEYERS, E. M. (ed.), 1997, The Ox-	IV. General and rec	
	ford Encyclopedia of Archaeolo-	Akkad.	Akkadian
	gy in the Near East, New York/Ox-	Anat.	Anatolian
	ford, 5 vols.	ANE	Ancient Near East
TADAE 1–4	Porten, B./Yardeni, A., 1986–	anthropom.	anthropomorphic
	1999, Textbook of the Aramaic	Arab.	Arabic
	Documents from Ancient Egypt:	Aram.	Aramaic
	Newly Copied, Edited and Trans-	arch.	archaeological
	lated into Hebrew and English, Je-	Asiat.	Asiatic
	rusalem, 4 vols.	Ass.	Assyrian
TUAT	KAISER, O. (ed.), 1982ff, Texte aus	Bab.	Babylonian
	der Umwelt des Alten Testaments,	B. C.E.	Before the Common Era
	Gütersloh	bibl.	biblical
TUAT NF	JANOWSKI, B./WILHELM, G. (eds.),	Byz.	Byzantine
	2004ff, Texte aus der Umwelt des	ca.	circa
	Alten Testaments, Gütersloh	CAL	calibrated years
Wibilex.de	Das Wissenschaftliche Bibel-	CAL BP	calibrated years before
	lexikon im Internet; https://www.		present
	bibelwissenschaft.de/wibilex/	Canaan.	Canaanite
		cat.	catalogue
		с. е.	Common Era
III. Archaeolo	gical Periods	cent.	century/centuries
		cf.	confer, compare

chap(s).

Christ.

cm

confer, compare
chapter(s) Christian centimeter

col.	column	Mesop.	Mesopotamian
d.	died	mg	milligram
Dem.	Demotic	mill.	millennium/millennia
dtn.	deuteronomic(al)	ml	milliliter
dtr.	deuteronomistic(al)	MT	Masoretic Text
Dyn.	Dynasty	Ν	North
E	East	NF	Neue Folge
ed(s).	editor(s)	Ni.	Niphal
e. g.	for example (Lat. "exempli	no(s).	number(s)
0	gratia")	Nab.	Nabatean
Eg.	Egyptian	nm	nanometer
Engl.	English	NT	New Testament
epigr.	epigraphical	ОТ	Old Testament
esp.	especially	Р	Priestly Source
et al.	and others (Lat. "et alii")	p(p).	page(s)
etc.	et cetera	Palest.	Palestinian
exil.	exilic	Palm.	Palmyrene
f(f)	following page(s)	par.	and parallel(s)
fem.	feminine	pcs.	pieces
fig(s).	figure	Pers.	Persian
frgm.	fragment	Philist.	Philistine
FS	Festschrift	Phoen.	Phoenician
G	Greek	Pi.	Piel
	gram	pl(s).	plate(s)
gr h	height	plur.	plural
ha	hectare/s	polit.	political
Hasm.	Hasmonean	poss.	possibly
HB	Hebrew Bible	rabb.	rabbinical
Hebr.	Hebrew	rel.	
Hell.	Hellenistic	Rom.	religious Roman
Herod.	Herodian	S	South
		scient.	scientific
Hiph. hist.	Hiphil historical	Seleuc.	Seleucid
			Semitic
Hitt.	Hittite	Sem.	
Hoph.	Hophal	sing.	singular
Hurr.	Hurrian	spp.	species (plur.)
ibid.	ibidem	ssp.	subspecies
iconogr.	iconographical	Sum.	Sumerian
i.e.	that is (Lat. "id est")	suppl.	supplement
Isr.	Israelite	symb.	symbolic
Jew.	Jewish	Syr.	Syrian
kg	Kilogram	syst.	systematic
km	Kilometer	tab.	table
L.	Linné	tav.	tavola
1	liter(s)	theol.	theological
Lat.	Latin	theriom.	theriomorphic
lit.	literature	transl.	translated by
Luw.	Luwian	Ug.	Ugaritic
LXX	Septuaginta	v(v).	verse(s)
m	meter	vol(s).	volume(s)
masc.	masculine	W	West
Medit.	Mediterranean		

List of Maps and Figures

List of Maps

Map Introduction #1 XXX
Map Introduction #2 XXXI
Map Introduction #3LV
Map Agriculture #1
Map Agriculture #2 col. 5–6
Map Agriculture #3 col. 7–8
Map City #1 col. 133–134
Map City #2
Map City #3
Map City #4 col. 143–144
Map City #5 col. 145–146
Map City #6
Map City #7 col. 151–152
Map City #8
Map City #9 col. 157–158
Map City #10 col. 159–160
Map Forest #1
Map House #1
Map Metal Working #1 col. 625–626
Map Pottery #1
Map Pottery #2
Map Sanctuary #1
Map Sanctuary #2
Map Scales #1
Map Synagogue #1 col. 953–954
Map Trade #1
Map Water Management #1 col. 1097–1098

List of Figures

Fig. Agriculture #1
Fig. Altar #1 col. 23–24
Fig. Altar #2 col. 25–26
Fig. Amulet #1 col. 31
Fig. Animal Burial #1
Fig. Building Material #1 col. 87
Fig. Building Ornaments #1 col. 99–100
Fig. Clothes #1 col. 169–170
Fig. Cultic Equipment #1 col. 207–208
Fig. Cultic equipment #2 col. 209–210
Fig. Cultic Equipment #3 col. 219–220
Fig. Dairy Products #1 col. 226
Fig. Dairy Products #2 col. 229–230
Fig. Fibula #1
Fig. Finance #1
Fig. Forest #1
Fig. Gate #1 col. 325–326

Fig.	Gate #2	col. 327-328
Fig.	Gate #3	col. 329-330
Fig.	Glaze #1	col. 363-364
Fig.	Glaze #2	col. 368
Fig.	Hairstyle #1	col. 379-380
Fig.	Hairstyle #2	col. 383-384
Fig.	Hairstyle #3	col. 386
Fig.	House #1	col. 401–402
Fig.	Hunt #1	col. 413-414
Fig.	Hybrid Creatures #1	col. 421-422
Fig.	Hybrid Creatures #2	col. 425
	Hybrid Creatures #3	
	Iconography of Humans #1	
Fig.	Iconography of Humans #2	col. 469-470
Fig.	Idol #1	col. 493
	Idol #2	col. 494
Fig.	Idol #3	col. 495
Fig.	Idol #4	col. 496
Fig.	Idol #5	col. 497
	Idol #6	col. 501-502
Fig.	Idol #7	
Fig.	Idol #8	col. 515–516
Fig.	Idol #9	col. 521-522
Fig.	Ivory #1	col. 547–548
Fig.	Ivory #2	col. 551–552
	Lamps #1	
Fig.	Lock #1	col. 586
Fig.	Mask #1	col. 599-600
Fig.	Moon #1	col. 665–666
	Mural Painting #1	
Fig.	Music #1	col. 679
Fig.	Oil #1	col. 704
Fig.	Oil #2	col. 705–706
Fig.	Ointment #1	col. 713-714
Fig.	Ointment #2	col. 715–716
Fig.	Place #1	col. 723–724
Fig.	Place #2	col. 725–726
Fig.	Place #3	col. 729–730
Fig.	Pottery #1	col. 737–738
Fig.	Pottery #2	col.741-742
Fig.	Pottery #3	col. 745–746
	Pottery #4	
Fig.	Pottery #5	col. 757–758
Fig.	Pottery #6	col. 763–764
Fig.	Sanctuary #1	col. 789–790
	Sculpture #1	
	Sculpture #2	
	Seals #1	
	Seals #2	
	Siege #1	col. 871–872
0.	•	

Fig.	Siege #2 col. 875–876
Fig.	Standard #1 col. 895–896
	Standing Stone #1 col. 899
	Standing Stone #2 col. 901–902
	Standing Stone #3 col. 901–902
	Stock #1
	Stock #2 col. 925–926
	Stock #3 col. 927–928
	Sun #1 col. 941–942
Fig.	Synagogue #1 col. 949–950
	Synagogue #2 col. 951–952
	Throne #1 col. 969–970
	Throne #2 col. 971–972
	Tomb #1 col. 989–990
Fig.	Tomb #2 col. 993–994
Fig.	Tomb #3 col. 995
Fig.	Tomb #4col. 999
	Tomb #5 col. 1001–1002
Fig.	Toys #1 col. 1037–1038
Fig.	Vehicle #1 col. 1053
	Viticulture #1 col. 1067–1068
Fig.	Viticulture #2 col. 1069
Fig.	Water Management #1 col. 1103–1104
Fig.	Water Works #1 col. 1115–1116
Fig.	Weapons #1 col. 1125–1126
Fig.	Weapons #2 col. 1128
Fig.	Weapons #3 col. 1128
Fig.	Weapons #4 col. 1129–1130
Fig.	Weapons #5

Sources of the Figures

- Fig. Agriculture #1:1: ²BRL:fig. 66:2
- Fig. Agriculture #1:2: ²BRL:fig. 66:1
- Fig. Agriculture #1:3: ²BRL:fig. 18
- Fig. Altar #1: GITIN 2012:fig. 4
- Fig. Altar #2: Drawings by Günter Müller
- Fig. Amulet #1: Drawings by Günter Müller Fig. Animal Burial #1: Drawings by Günter
- Müller
- Fig. Building Material #1: ²BRL:fig. 50:1–7
- Fig. Building Ornaments #1: Drawings by Günter Müller
- Fig. Clothes #1: ²BRL:fig. 44:1–7
- Fig. Cultic Equipment #1: ²BRL:fig. 45:1–2, 4–6
- Fig. Cultic equipment #2: ²BRL:fig. 45:3, 7–8
- Fig. Cultic Equipment #3: ²BRL:fig. 45:9–11
- Fig. Dairy Products #1: Drawing provided by Thomas Staubli
- Fig. Dairy Products #2: Drawings provided by Thomas Staubli
- Fig. Fibula #1: ²BRL:fig. 25:1–9
- Fig. Finance #1: ²BRL:fig. 56:1–3
- Fig. Forest #1: ²BRL:fig. 90
- Fig. Gate #1: Drawings by Günter Müller
- Fig. Gate #2: Drawings by Günter Müller

- Fig. Gate #3: Drawings by Günter Müller
- Fig. Glaze #1:1–10: WEIPPERT 1988:fig. 3.35: 1–10
- Fig. Glaze #1:11–13: Courtesy of the Penn Museum, images from JAMES/MCGOVERN 1993: fig.68:10, 67:10, 71:4
- Fig. Glaze #2: WEIPPERT 1988:fig. 4.71:1-2
- Fig. Hairstyle #1:1: KEEL 1984:fig. 88
- Fig. Hairstyle #1:2: STAUBLI 1991:fig. 48
- Fig. Hairstyle #1:3: WEIPPERT 1988:fig. 4.3:2
- Fig. Hairstyle #1:4: WEIPPERT 1988:fig. 4.31:1
- Fig. Hairstyle #1:5: SCHUMACHER 1908:pl. 24.
- Fig. Hairstyle #2:1: GGG:fig. 321a
- Fig. Hairstyle #2:2: ²BRL:fig. 31:15
- Fig. Hairstyle #2:3: Drawing provided by Silvia Schroer
- Fig. Hairstyle #2:4: GGG:fig. 215
- Fig. Hairstyle #3: BEN-SHLOMO/DOTHAN 2006: fig. 14:1.3.
- Fig. House #1: Drawings provided by Avraham Faust
- Fig. Hunt #1: ²BRL:fig. 40:1
- Fig. Hybrid Creatures #1: Drawings provided by Othmar Keel
- Fig. Hybrid Creatures #2: ²BRL:fig. 54:1
- Fig. Hybrid Creatures #3: Drawing provided by Othmar Keel
- Fig. Iconography of Humans #1:1: IPIAO 3: fig. 964
- Fig. Iconography of Humans #1:2: WEIPPERT 1988:fig. 4.76:5
- Fig. Iconography of Humans #1:3: BURNETT 2016:fig. 2a
- Fig. Iconography of Humans #2:1: IPIAO 4: fig. 1551
- Fig. Iconography of Humans #2:2: IPIAO 4: fig. 1823
- Fig. Iconography of Humans #2:3: ²BRL:fig. 10:2
- Fig. Idol #1: ²BRL:fig. 30:1
- Fig. Idol #2: ²BRL:fig. 30:2
- Fig. Idol #3: ²BRL:fig. 30:11
- Fig. Idol #4: ²BRL:fig. 30:4
- Fig. Idol #5: ²BRL:fig. 30:5
- Fig. Idol #6:1: ²BRL:fig. 30:10
- Fig. Idol #6:2: IPIAO 3:fig. 934
- Fig. Idol #7: ²BRL:fig. 31:1–5
- Fig. Idol #8: ²BRL:fig. 31:11–12, 14, 16
- Fig. Idol #9:1: WEIPPERT 1988:fig. 4.15:1
- Fig. Idol #9:2: IPIAO 4:fig. 1617
- Fig. Ivory #1: Drawings by Marina Tasca
- Fig. Ivory #2: CROWFOOT/CROWFOOT 1938: fig. 2b, pl. XIV:1, pl. XIV:5, pl. IV:3a, pl. V:3a, pl. X:8a, pl. XVI:7, fig. 5, fig. 12b
- Fig. Lamps #1: ²BRL:fig. 46:1–10
- Fig. Lock #1: KNAUF 2016:fig. 4
- Fig. Mask #1:1: Drawing by Susanne Kohlhaas in BERLEJUNG 2018:no. 16

- Fig. Mask #1:2-3: CORNELIUS 2018:fig. 7-8
- Fig. Mask #1:4a-b: Drawing by Susanne Kohlhaas in Berlejung 2018:no. 39
- Fig. Mask #1:5–10: Drawings by Alessandra Guari in ORSINGHER 2018:fig. 15, 10, 7, 6, 9, 5
- Fig. Moon #1:1: IPIAO 4:fig. 1895
- Fig. Moon #1:2: IPIAO 4:fig. 1619
- Fig. Moon #1:3: ²BRL:fig. 76:2
- Fig. Mural Painting #1:1: Drawing by Luciano Giliberto in KAMLAH/SADER (eds.) 2019:Plan 17
- Fig. Mural Painting #1:2: WEIPPERT 1988: fig. 4.76:4
- Fig. Mural Painting #1:3: IPIAO 4:fig. 1405
- Fig. Music #1:1–2: ²BRL:fig. 57:1–2
- Fig. Music #1:3: IPIAO 4:fig. 1585
- Fig. Oil #1: Drawings provided by Rafael Frankel
- Fig. Oil #2: Drawings provided by Rafael Frankel
- Fig. Ointment #1: ²BRL:fig. 69:4, 5, 3, 9
- Fig. Ointment #2: Drawings by Henrike Srzednicki (b. Michelau)
- Fig. Place #1: Drawings by Günter Müller
- Fig. Place #2: Drawings by Günter Müller
- Fig. Place #3: Drawings by Günter Müller
- Fig. Pottery #1: Drawings provided by Peter Fischer
- Fig. Pottery #2: Drawings provided by Peter Fischer
- Fig. Pottery #3: Drawings provided by Gunnar Lehmann
- Fig. Pottery #4: Drawings provided by Gunnar Lehmann
- Fig. Pottery #5: Drawings provided by Avraham Faust
- Fig. Pottery #6: Drawings provided by P. M. Michèle Daviau
- Fig. Sanctuary #1: Drawings by Günter Müller in KAMLAH 2012:fig. 3
- Fig. Sculpture #1:1: ²BRL:fig. 83:4
- Fig. Sculpture #1:2: ²BRL:fig. 32:5
- Fig. Sculpture #2:1: ²BRL:fig. 83:5
- Fig. Sculpture #2:2: ²BRL:fig. 83:3
- Fig. Seals #1: Drawings provided by Jürg Eggler and Christoph Uehlinger
- Fig. Seals #2: Drawings provided by Jürg Eggler and Christoph Uehlinger
- Fig. Siege #1: ²BRL:fig. 14:1
- Fig. Siege #2: ²BRL:fig. 14:2
- Fig. Standard #1: ²BRL:fig. 22:1–2
- Fig. Standing Stone #1: ²BRL:fig. 49:1
- Fig. Standing Stone #2: ²BRL:fig. 49:2
- Fig. Standing Stone #3: ²BRL:fig. 49:4
- Fig. Stock #1: Drawings by Günter Müller
- Fig. Stock #2: Drawings by Günter Müller
- Fig. Stock #3: ²BRL:fig. 78:27–31
- Fig. Sun #1:1: IPIAO 4:fig. 1363

- Fig. Sun #1:2–4: Drawings by Günter Müller for EBW
- Fig. Sun #1:5: IPIAO 4:fig. 1588
- Fig. Sun #1:6–7: Drawings by Günter Müller for EBW
- Fig. Synagogue #1:1-4: ²BRL:fig. 84:6, 7, 5, 9
- Fig. Synagogue #1:5–6: Drawings by Günter Müller for EBW
- Fig. Synagogue #1:7–8: ²BRL:fig. 84:8, 10
- Fig. Synagogue #2: ²BRL:fig. 84:2–3
- Fig. Throne #1:1: ²BRL:fig. 19:3
- Fig. Throne #1:2: IPIAO 4:fig. 1712
- Fig. Throne #2:1: Drawing by Dirk Wicke in FISCHER 2011:pl. 1
- Fig. Throne #2:2: Drawing by Henrike Srzednicki (b. Michelau)
- Fig. Tomb #1: Drawings by Günter Müller in KAMLAH 2009:fig. 11, 1, 3–4
- Fig. Tomb #2: Drawings by Günter Müller in KAMLAH 2009:fig. 5, 7, 6
- Fig. Tomb #3: Drawings by Günter Müller in KAMLAH 2009:fig. 8–10
- Fig. Tomb #4: ²BRL:fig. 71:4–5
- Fig. Tomb #5: ²BRL:fig. 71:6–9
- Fig. Toys #1:1: HÜBNER 1992:fig. 1
- Fig. Toys #1:2: LEITH 1997:pl. X fig. WD 44
- Fig. Toys #1:3: WEIPPERT 1988:fig. 3.61.
- Fig. Vehicle #1: ²BRL:fig. 89
- Fig. Viticulture #1: Drawing by Oliver Bruderer
- Fig. Viticulture #2: Drawings provided by Rafael Frankel
- Fig. Water Management #1: Drawing by Günter Müller
- Fig. Water Works #1: Drawing by Günter Müller
- Fig. Weapons #1: ²BRL:fig. 17:1–22
- Fig. Weapons #2: ²BRL:fig. 47:1–8
- Fig. Weapons #3: ²BRL:fig. 64:1–10
- Fig. Weapons #4: ²BRL:fig. 7:1–13
- Fig. Weapons #5: ²BRL:fig. 63:1–4

Abbreviations

- ²BRL GALLING, K. (ed.), ²1977 (1937), Biblisches Reallexikon, HAT 1,1, Tübingen
- GGG KEEL, O./UEHLINGER, C., ⁵2001 (1992), Göttinnen, Götter und Gottessymbole, QD 134, Freiburg/ Basel/Vienna
- IPIAO 1–4 SCHROER, S./KEEL, O., 2005–2018, Die Ikonographie Palästinas/Israels und der Alte Orient: Eine Religionsgeschichte in Bildern, 4 vols., Fribourg/Basel

Bibliography

- BEN-SHLOMO, D./DOTHAN, T., 2006, Ivories from Philistia, IEJ 56:1–38
- BERLEJUNG, A., 2018a, Katalog der anthropomorphen Masken der südlichen Levante vom präkeramischen Neolithikum B bis zum Beginn der hellenistischen Zeit (9. Jt.–4. Jh. v. Chr.), in: A. BERLEJUNG/J. FILITZ (eds.), The Physicality of the Other/Die Leibhaftigkeit des Anderen, ORA 27, Tübingen:397–550
- BURNETT, J. S., 2016, Egyptianizing Elements in Ammonite Stone Statuary, in: R.A. STUCKY/ O. KAELIN/H.-P. MATHYS (eds.), Proceedings of the 9th International Congress on the Archaeology of the Ancient Near East, vol. 1, Wiesbaden:57–69
- CORNELIUS, I., 2018, The "Face of Death" and the "The Face of Baal"? Masks from the Stone Age and Bronze Age, in: A. BERLEJUNG/J. FI-LITZ (eds.), The Physicality of the Other/Die Leibhaftigkeit des Anderen, ORA 27, Tübingen: 115–131
- CROWFOOT, J. W./CROWFOOT, G. M., 1938, Samaria-Sebaste 2, London
- FISCHER, E., 2011, Tell el-Far^cah (Süd), OBO 247, Fribourg/ Göttingen
- GITIN, S., 2012, Temple Complex 650 at Ekron, in: J. Kamlah (ed.), Temple Building and Temple Cult, ADPV 41, Wiesbaden:223–256

- HÜBNER, U., 1992, Spiele und Spielzeug im antiken Palästina, OBO 121, Fribourg/Göttingen
- JAMES, F. W./MCGOVERN, P. E., 1993, The Late Bronze Egyptian Garrison at Beth Shan: A Study of Levels VII and VIII, Philadelphia
- KAMLAH, J., 2009, Grab und Begräbnis in Israel/ Juda, in: A. BERLEJUNG/B. JANOWSKI (eds.), Tod und Jenseits im alten Israel und in seiner Umwelt, FAT 64, Tübingen: 257–297
- KAMLAH, J., 2012a, Temples of the Levant, in: J. KAMLAH (ed.), Temple Building and Temple Cult, ADPV 41, Wiesbaden:507–534
- KAMLAH, J./ SADER, H. (eds.), 2019, Tell el-Burak 1, ADPV 45.1, Wiesbaden
- KEEL, O., 1984, Deine Blicke sind Tauben, SBS 114/115, Stuttgart
- KNAUF, E.A., 2016, Richter, ZBK AT 7, Zürich
- LEITH, M.J. W., 1997, Wadi Daliyeh 1, DJD 24, Oxford
- ORSINGHER, A., 2018, Ritualized Faces, in: A. BER-LEJUNG/J. FILITZ (eds.), The Physicality of the Other/Die Leibhaftigkeit des Anderen, ORA 27, Tübingen: 265–305
- STAUBLI, T., 1991, Das Image der Nomaden im Alten Israel und in der Ikonographie seiner sesshaften Nachbarn, OBO 107, Fribourg/Göttingen
- SCHUMACHER, G., 1908, Tell el-Mutesellim 1, Leipzig
- WEIPPERT, H., 1988, Palästina in vorhellenistischer Zeit, Handbuch der Archäologie: Vorderasien 2, Band 1, Munich

Introduction to the History and Concept of the EBW Encyclopedia of Material Culture of the Biblical World

1. Profile and Outline

The Encyclopaedia of Material Culture in the Biblical World (EBW) is a completely revised and updated English version of the former German "Standardwerk" Biblisches Reallexikon (BRL). First published in 1937 by J.C.B. Mohr (Paul Siebeck), Kurt Galling (Tübingen) prepared a second edition (²BRL) which appeared in 1977. The BRL focussed on the material culture from the Neolithic Age to the Roman period, giving attention primarily to the material from the Bronze and Iron Ages. The geographic region covered in the BRL included the modern states of Israel, the Palestinian Authority, the Hashemite Kingdom of Jordan, and parts of Lebanon and Syria. While the temporal span commences long before the cultures directly associated with the Bible - beginning in the late prehistoric periods, more or less at the time of the appearance of permanent settlements and domesticated agriculture - this provides a comprehensive background and starting point for the study of the cultures from this region. Thus, its aim was not to be a Bible dictionary but rather to document and present systematically the archaeological material from the Southern Levant. Its goal was to enlighten the everyday-culture by using the available lexical, epigraphical, iconographical, and archaeological evidence.

In past decades, the BRL has been a reference work for biblical scholars and archaeologists. Since its first publication, the material finds for the entries have increased and many methods have changed. Therefore a new edition became a necessary task. In the year 2007, the publishing house Mohr Siebeck entrusted Angelika Berlejung (University of Leipzig, Germany) as main editor, and P. M. Michèle Daviau (Wilfried Laurier University, Waterloo, Ontario, Canada), Jens Kamlah (University of Tübingen, Germany), and Gunnar Lehmann (University of Beersheva, Israel) as area editors with this English edition titled "Encyclopedia of Material Culture in the Biblical World." In order to stress the continuity to the previous work, this is accompanied by the subtitle "A new Biblisches Reallexikon". Following the trails of the former BRL, the EBW maintains the geographical and chronological framework as well as the main objectives:

- *First*, the EBW presents primarily the records of Palestine (= the Southern Levant) limited by (excluding) the southern fringe of Lebanon and Hermon (north), the Wadi al-Ariš, the Sinai peninsula, and North-Arabia (south), the Mediterranean Sea (west), and the Transjordanian desert (east). If necessary and fitting to the entry, the neighboring evidence from Syria, Lebanon, Egypt, and Mesopotamia is included.
- *Second*, the EBW presents the material from the very first attestation onwards (it therefore differs depending on each entry), yet its focus is the Bronze and Iron Ages including the Persian period. If necessary and fitting to the entry, the Hellenistic and Roman periods are included.
- *Third*, the EBW entries do not only list or mention the material data but try to synthesize and interpret it within the horizon of a history of the Southern Levantine culture, economy, technical development, art, and religion.
- *Fourth*, the EBW presents and documents the material culture based on the archaeological, epigraphical, and iconographical data in historical order.
- *Fifth*, the EBW presents and documents the state of actual research.

Compared to the first and second editions of the BRL, there are some basic changes:

- A. The EBW has a main section with about 120 articles a = nd an introductory part pertaining to I. Chronological Problems and the Chronology of the Encyclopedia of Material Culture of the Biblical World, II. Archaeology and Cultural History, III. Epigraphy, and IV. Iconography.
- B. Compared to the ²BRL, the EBW is not so much a *biblical* handbook. Therefore the biblical evidence is not its main concern. It is a new lexicon on the material culture *in the biblical world*. Accordingly, it is a reference book for biblical scholars as well as for archaeologists.
- C. The EBW has no entries on persons or place names, animals or plants as living beings.
- D. The EBW is an international project. Its articles were written by a team of specialists from 15 different countries.

2. Structure of the Articles

The articles are arranged according to the following structure:

- 1. General introduction. This first paragraph outlines problems, gives definitions, defines criteria of identification, sketches functions, and/or mentions the Hebrew term(s).
- 2. Basic types, major and typical elements, phenomenology. This paragraph also includes information about the geographical distribution, and/or local products/imports.
- 3. Material (with place of origin)
- 4. Diachronical description of the finds. At the beginning the very first and the very last attestation are mentioned.

- 4.1. Detailed description, starting in the Late Bronze Age
- 4.2. Iron Ages
- 4.3. Babylonian-Persian periods
- 4.4. Hellenistic period (short outline)
- 5. Short synthesis. Origin (of the type, motif, etc.), outline of the history of the development, major changes, and main geographical (distribution) area.
- 6. Biblical correlation/attestation (if available)
- 7. Literature

It is clear, however, that this structure does not fit all articles. In these cases, subheadings or italics of the key word in the first sentence indicate what the numbering and paragraph refer to.

I. Chronological Problems and the Chronology of the Encyclopedia of Material Culture of the Biblical World

1. Introduction

Any thorough analysis of the human past or its explanation requires in the first place a temporal sequence of the data. In this sense chronology is not just the study of time as the notion suggests, but rather the dating of the data and, thus, the question "When did it happen?" Chronology, thus, addresses the temporal sequence of events, of human activity and interaction, and eventually the question of when the material evidence of human activity, the archaeological artifacts, were produced and deposited. In a strict sense all chronologies are relative, but for practical reasons in historiography and archaeology there is a distinction of relative and absolute chronology.

A chronology of the human past obviously starts with the early beginnings of human beings. Since the EBW is mainly concerned with the biblical world, it focuses on the LBA through the Hellenistic period ending with Pompey and his campaign in the Levant in 63 B.C.E.

The earliest times of human development before the invention of writing are called prehistory and almost all evidence of human activity in prehistory is archaeological. Thus, archaeological chronologies reach further back in time than historical ones. Written texts did not appear before the end of the 4th mill. B.C.E. in Mesopotamia during the Uruk culture, soon followed by the first Egyptian writing. Historical periods and historical chronologies begin with these early texts at the end of the 4th mill.

2. Relative Chronology

Relative chronology distinguishes a chronological sequence of relevant artifacts, that is, objects of human creation, independent of its age expressed in years. In principle, a relative chronological sequence can be created by sorting units of relevant data in relation to each other into earlier units and later ones. Such units may include historical events and individuals or archaeological artifacts.

A sequence established may reflect the deposition of archaeological finds in the stratigraphy of an archaeological site. Stratigraphy is a basic concept in archaeology and follows the Law of Superposition. This law determines that in the case of archaeological sites with several layers of soil and debris sedimentation the lower layers and their context were deposited earlier than the layers and their context deposited directly on top of them. This simple law creates chronological sequences of archaeological contexts, layers with architecture and artifacts for example. Thus, a relative chronology is established with archaeological data that is in a relative chronological sequence.

Relative chronology can also reflect the sequence of artifacts as established with the help of a typological analysis, such as a seriation statistic. A basic assumption in typological analysis is that similar artifacts are considered as being contemporary. These operations result in chronological sequences of assemblages of material culture that are the main elements in the construction of periodizations. The terminology of periodization often seems to reflect technological or historical change. There are "Bronze Ages" and "Iron Ages," a "Persian period" and a "Byzantine period." Such a terminology blurs the fact that the names of these periods do not reflect the reality of technological change (WEIPPERT 1991). There was, for example, no true bronze (copper and tin alloy) during the "EBA" and iron appeared first during the "MBA."

Political change is also not necessarily reflected in the material culture. Alexander's conquest of the Levant in 333/332 B.C.E. did not cause an immediate change in the material culture in the conquered territories. Despite this, archaeologists labeled the time after Alexander's conquest the Hellenistic period.

Generally, there are artifacts more sensitive to chronological change than others. Seals and coins are an excellent dating tool reflecting political change (MÜNGER 2005), especially seals and coins with inscriptions which provide a link between relative and absolute historical chronology. The dates of the production of objects such as seals and coins provide a *datum post quem* for the archaeological context in which they were found. Seals and coins are relatively rare finds, however, and often remained in use for generations as heirlooms. Thus, they are often found in contexts which date long after the time of their original production.

Ancient ceramics, in contrast, provide excellent data for ancient relative chronologies in the Bronze and Iron Ages. Pottery was first invented during the Late Neolithic periods and became a ubiquitous set of artifacts appearing in large numbers and being sensitive to chronological change. Since pottery breaks easily, ceramic assemblages had to be replaced swiftly and can often – as a general rule – be dated within one or two human generations.

An additional problem arises from the nature of the sources, ancient texts, and material culture. While ancient texts such as royal inscriptions often relate to extraordinary events that were worthy of being recorded, material culture reflects in most cases mundane everyday actions. Except for economic texts such as delivery lists or receipts, ancient texts and their events are thus barely reflected in material culture. Archaeology usually does not provide direct information on human individuals or events that we know from an ancient text, but reflects processes that took place in a day-today routine.

3. Absolute Chronology (Table 1)

Absolute dating of historical and archaeological data in calendar dates is certainly the goal of any chronological analysis. Linking relative archaeological sequences with absolute historical calendar dates requires a dialogue between archaeology and historiographic sciences. Creating an interface for these different approaches proved to be difficult. The distinction of varying temporal dimensions of change in the human past established by the French historian Fernand Braudel provides a methodological foundation for this dialogue. He distinguished between long, medium, and short-term changes in the human interaction with her/his world. Long-term changes are so slow that humans as a rule do not even realize this kind of change. Long-term changes, often called la longue durée (Braudel), include geomorphological processes, or genetic developments of the human body that occur over centuries or millennia.

Braudel's *"histoire conjoncturelle"* studies the medium term developments which include processes of change in social and economic history; economic, agrarian, and demographic systems; the structural history of eras, regions, and societies. These developments take decades or centuries to develop in a slow but somewhat perceptible rhythm for contemporary societies. In antiquity, the settlement of ancient Israel in the central highlands of Palestine or the development of Mediterranean maritime trade relations of Greeks and Phoenicians would have been medium-term processes. In modern times, examples could be the development of capitalism or western democracy. Short-term processes of the "histoire événementielle" are changes measured in days, weeks, months or a few years. Such events occupy the mind of contemporary humans and they often appear to them to be the most important changes that occurred. Thus, ancient texts are preoccupied with the history of events concentrating on single individuals and events such as a war or a shortterm economic crisis.

As a result, historiographic research often focusses on histories of events, while archaeology concentrates on long- and medium-term developments. This difference is to a large extent inherent to the nature of the sources that these sciences analyze, texts and material culture respectively. Texts were created by contemporary humans preoccupied with the events of their lives. The material record studied by archaeologists was created unconsciously over long- and medium-term periods of development. Attempts at cooperation between historiographic sciences and archaeology are often failed dialogues in which each side misses the essential interests and chronological scope of the other.

Methods for absolute dating include historical studies evaluating textual sources and scientific techniques analyzing material culture or objects as main sources. Until the development of scientific techniques such as Willard Libby's radiocarbon dating in 1949, dating in archaeology depended almost entirely on historical methods. Archaeologists relied on the correlation of archaeological evidence with chronologies and calendars that people in ancient times had established themselves. These chronologies and calendars were passed on in historical documents. The two ancient chronologies that are of most importance for the biblical world are the Egyptian and the Mesopotamian historical tradition that go back in time as far as the 3rd mill. B.C.E. (Table 1).

Historical events mentioned in texts of ancient Syria and Palestine during the 3rd through 1st mill. B.C.E. must be connected to either of these traditions and any attempt at absolute dating in ancient Syria-Palestine requires synchronization with Mesopotamia or Egypt, where more secure chronologies have been established. Unfortunately, there is still no secure synchronization between the Mesopotamian calendar and the Egyptian.

3.1. Absolute Historical Dates: The Egyptian Chronology

The Egyptian chronology for the years between 945–330 B.C.E. is reliably dated on the basis of astronomical observations, synchronisms, and the

historically well dated reigns of certain pharaohs. After 664 B.C.E., Greek historiography provides increasingly safe dates. Before 945 there is no coherent framework of secure dates and no fixed points to relate the well known relatively dated sequence. Most relevant original records of this period are lost or are badly damaged such as the papyrus in Turin at the Museo Egizio. This fragmentary list of Egyptian priests of the Ramesside period (ca. 1300 B.C.E.) copied the names and reigns of the first kings from Menes down to the present from the annals. Another important source is Manetho's history of Egypt and king's list in Greek originally written for Ptolemy II Philadelphos that survived only in fragments with many changes and copy errors.

For the years between ca. 1550–1050 B.C.E. the chronology of the Egyptian texts depends on observed astronomical events such as the eclipses of the sun and the moon, the rise of Sothis (Sirius), and the "moon-days" that are based on certain days identified in Egyptian sources as "exactly new moon."

In ancient Egypt two different calendars were in use. The civil one was based on 365 days and a number of extra days to correct the difference the civil calendar gained on the solar year. The Sothic calendar was based on the heliacal rising of the Sothis (Greek for "Dog Star" or Sirius, Egyptian *Sopdet*). Because of differences between the civil calendar and the rise of the Sirius, the Egyptian New Year's Day and the rising of Sothis coincided only every 1,460 years, the so-called Sothis cycle.

Although it is possible to calculate the time of the rise of the Sirius, it is important to take into account the position of the observer who reports his observations. Scientists do not agree on where the Sothis-rise was observed and at least three different observation points are discussed with different dates of the Sirius's rise. Thus, there are three chronologies, a "high" one depending on Heliopolis as point of observation, a "short" one which depends on Thebes, and an "ultra short" one relying on observations at Elephantine.

Among the documented Sothis rises is one during the 7th year of a pharaoh who was either Sesostris II or III and another one recorded during the 9th year of Amenhotep I. The different dates for Amenhotep I would be:

High Chronology	= 1544–1523 в.с.е.
Short Chronology	= 1525–1504 в.с.е.
Ultra Short Chronology	= 1515–1494 в.с.е.

The margin of error is thus a matter of 10–30 years. The chronology recommended in this encyclopedia is the one based on the research of

HORNUNG/KRAUSS/WARBURTON (2006; see also KITCHEN 1992) (Table 2).

3.2. Historical Dates:

The Mesopotamian Chronology and Calendar

In Babylonia, lists of the kings and year names, called "year lists" or "date lists," constitute the foundation of the chronology. The Assyrian chronology is based on eponym lists (list of state officials). Lists of rulers and other officials as well as dated astronomical texts provide a safe chronology up to the year 910 B.C.E. Due to the lack of historical sources from the beginning of the 1st mill. and the transition from the 2nd mill. B.C.E. the absolute chronology for this period is uncertain. There is a relatively dated sequence for the approximately 800 years between the end of the 1st dynasty of Babylon and the Akkadian dynasty of Sargon I. The absolute chronology of this sequence depends on very few baseline observations that provide several options for possible absolute dates.

The absolute dates of the 3rd and 2nd mill. are essentially contingent on *one* Old Babylonian text. This text mentions the rise and the setting of Venus observed during the 8th year of the Babylonian king Ammişaduqa. This text is preserved only in a garbled Neo-Assyrian tradition of the 7th cent. B.C.E. and provides four or five possible dates for the astronomical event and thus for the 8th year of Ammişaduqa. For chronological and historical reasons only three possible options are relevant for the Mesopotamian chronology. These options provide the following dates for the most prominent Old Babylonian king, Hammurabi, with a margin of error as high as 120 years:

Long Chronology	= 1848–1806 b.c.e.
Middle Chronology	= 1792–1750 в.с.е.
Short Chronology	= 1728–1686 в.с.е.

Today the Middle Chronology is probably most widely accepted and supported by dendrochronological studies (MANNING et al. 2016). There is also an alternative and controversial ultra-low chronology (GASCHE et al. 1998) dating Hammurabi to 1696-1654 B.C.E. In general, there is considerable unease among the experts concerning the reliability of the Venus dates observed during the 8th year of the king Ammisaduqa. A comprehensive international research project called "Synchronisation of Civilisations in the Eastern Mediterranean in the Second Millennium B.C." concluded that the Short Mesopotamian Chronology provides a better fit with the currently available dates in the Levant and ancient Egypt (BIE-TAK/CZERNY 2007).

Dates	Egypt	Southern Levant/Jordan	Syria/Lebanon	Mesopotamia
10,200-5000	Neolithic	Neolithic 10,200–5000 Natufian (12,500–9500) Pre-Pottery Neolithic (9500–6500) Pottery Neolithic (6500–5000)	Neolithic	Neolithic (Late Zarzian-Ubaid 3)
5000-3700	Badarian Culture Nagada l	Chalcolithic 5000–3800/3700	Ubaid 4 Late Chalcolithic	Ubaid 4 Early Uruk
3600–3000	Naqada II–III	Early Bronze Age l 3800/3700–3050	Early Bronze Age l 3700–2900	Middle-Late Uruk Jemdet Nasr
3000-2400	Archaic period 1st-2nd Dyn. Old Kingdom 3rd-6th Dyn.		Early Bronze Age II 2900–2400	Early Dynastic I–III
2400–2200	7th-8th Dyn.	Early Bronze Age III 2850–2500/2400	Early Bronze Age III 2400–2250	Akkadian period 2276–2095
2200-1900	1st Intermediate Period 9th-10th Dyn. Middle Kingdom 11th Dyn.	Intermediate Bronze Age 2500/2400–2000 (= Early Bronze Age IV or Middle Bronze Age I)	Early Bronze Age IV 2250–1900	Ur III period 2047–1939
1900–1700	12th Dyn. 2nd Intermediate Period		Middle Bronze Age l 1900–1700	lsin-Larsa period 1939–1728
1700–1600	13th–14th Dyn.	Middle Bronze Age II 1700–1590 (= Middle Bronze Age IIB)	Middle Bronze Age II 1700–1590	Old Babylonian period
1600–1530	15th–16th Dyn. (Hyksos) 17th Dyn.	Middle Bronze Age III 1590–1500 (= Middle Bronze Age IIC)	Middle Bronze Age III 1590–1530	1728-1530
1530-1400	New Kingdom	Late Bronze Age I 1500–1400	Late Bronze Age l 1530–1400	Kassites 1530–1155 . Middle-Assyrian period 1365–911

					Neo-Assyrian Empire 911–612			Babylonian Empire 612–538	Persian period 538–332	Hellenistic period Seleucid Empire 320–129 Parthian Empire after 129); Faust/Katz 2019–2020.
Late Bronze Age II 1400–1300	Late Bronze Age II 1300–1200	Iron Age IA 1190–1150/1125	Iron Age IB 1150/1125–950	Iron Age IC 950–850	Iron Age IIA 850–800	Iron Age IIB 800–740/720	Iron Age III 740/70–538	Babylonian period	Persian period 538–332	Hellenistic period Seleucid Empire 312–63	<i>iblical World</i> 1 after LEHMANN 1996; MAZZONI 200C notions.
Late Bronze Age IIA 1400–1300 (Late Bronze Age II)	Late Bronze Age IIB 1300–1190 (= Late Bronze Age III)	Late Bronze Age III (= Iron Age IA or Late Bronze- Iron Age I Transition) 1190–1130		Iron Age IIA Early 975/925–900/880	Iron Age IIA Late 900/880–830/800	Iron Age IIB 830/800–700/650	Iron Age IIC 700/650–600	Babylonian period (= Iron Age IID) 600–538	Persian period 538–332	Hellenistic period Ptolemaic Empire 323–30 Seleucid Empire 312–63	Table 1: General Chronology of the Biblical World Egyptian chronology after Hornung/Krauss/Warburton 2006; Syria and Lebanon after Lehmann 1996; Mazzoni 2000; FausT/KaTz 2019–2020. In parenthese are alternative notions.
18th Dyn.	19th Dyn.	20th Dyn.	3rd Intermediate Period 21st Dyn.		22nd Dyn. 23rd Dyn.		24th Dyn. 25th Dyn.	Saite-Persian period 26th Dyn.	27th Dyn. 28th Dyn. 29th Dyn. 30th Dyn. 31st Dyn.	Hellenistic period Ptolemaic Empire 323–30	Egyptian chronology after Hornung
1400–1300	1300-1200	1200-1150	1150–950	950-850	850-800	800-720	720-605	605–538	538-332	332–63	

3. Absolute Chronology

ARCHAIC PERIOD 1st Dyn. (2900-2730 B.C.E.) 2nd Dyn. (ca. 2730-2590 B.C.E.) OLD KINGDOM 3rd Dyn. (ca. 2592-2544 B.C.E.) 4th Dyn. (ca. 2543-2436 B.C.E.) 5th Dyn. (ca. 2435-2306 B.C.E.) 6th Dyn. (ca. 2305-2118 B.C.E.) 8th Dyn. (ca. 2150-2118 B.C.E.) **1ST INTERMEDIATE PERIOD** 9th-10th Dyn. (ca. 2118-1980 B.C.E.) MIDDLE KINGDOM 11th Dyn. (ca. 2080–1940 B.C.E.) **2ND INTERMEDIATE PERIOD** 12th Dvn. (ca. 1939–1760 B.C.E.) 13th Dyn. (ca. 1759-1630 B.C.E.) 14th Dyn. (?) 15th Dyn. (Hyksos) (ca. ?-1530 B.C.E.) 16th-17th Dyn. (ca. ?-1540 B.C.E.) **NEW KINGDOM** 18th Dyn. (ca. 1539-1292 B.C.E.) 19th Dyn. (ca. 1292–1191 B.C.E.) 20th Dvn. (ca. 1190-1077 B.C.E.) **3rd INTERMEDIATE PERIOD** 21st Dyn. (ca. 1076-944 B.C.E.) 22nd Dvn. (ca. 943-746 B.C.E.) 23rd Dyn. (ca. 845-730 B.C.E.) 24th Dyn. (ca. 736-723 B.C.E.) 25th Dvn. (ca. 722-655 B.C.E.) SAITE-PERSIAN PERIOD 26th Dyn. (ca. 664-525 B.C.E.) 27th Dyn. (ca. 525-404 B.C.E.) 28th Dyn. (ca. 404-399 B.C.E.) 29th Dyn. (ca. 399-380 B.C.E.) 30th Dyn. (ca. 380-343 B.C.E.) 31st Dyn. (ca. 343-332 B.C.E.) HELLENISTIC PERIOD (332-30)

Table 2: Egyptian Dynasties based on HORNUNG/KRAUSS/WARBURTON 2006

3.3. Historical Dates: The Biblical Chronology (Table 3)

The biblical texts provide a relatively dated sequence for persons and events that occur in the different books of the canon. Due to the heterogeneous nature of these texts some of these dates are completely fictitious (e.g., the sequence and relative chronology between creation, the genealogies of the primeval narrative or the patriarchs, Exodus, and Solomon's Temple building or the arrangement of some selected local rulers in the Book of Judges), while others – starting with the state formation – are generally believed to be based on ancient royal chronicles and considered reliable historical data (Books of Kings). Starting with Saul, David, and Solomon, the bib-

I. Chronological Problems and the Chronology of the EBW

lical tradition provides problematic dates. The 40 years of David and Solomon appear to be standard numbers (one generation) and there were apparently no reliable dates available for the earlier traditions. There is a relatively dated sequence of rulers of Israel and Judah that provides reasonable dates back in history until King Rehoboam. Several problems of the relative chronology in the Books of Kings remain. Was the accessionyear counted as the first regnal year of a king or not? The accession-year is the period from the king's taking the throne until the start of the New Year. Were rulers with the same name confused? How was coregency of two individuals - usually the king and the crown-prince - dealt with? Were there special calendar practices for regnal years?

Although these and other questions cause some discussion about the relatively dated sequence of rulers of Israel and Judah, the various reconstructions of the biblical chronology between the 10th and the 6th cent. B.C.E. differ only within a margin of error of a few years. The absolute dates for this sequence are contingent on the Assyrian and the Egyptian chronologies. Absolute dates provided by events recorded in Mesopotamia or Egypt include, for example, Ahab's participation in the Battle of Qarqar against Shalmaneser III in 853, Jehu's tribute to the same Assyrian king in 841, the fall of Samaria in the fifth year of Shalmaneser V (722), or Sennacherib's campaign against Judah in 701 (GERTZ et al. 2010:608).

3.4. Methods of Exact Sciences

The technical aspects of the various scientific methods to establish absolute dates for archaeological contexts are outlined in the handbook of RENFREW and BAHN (2004) and do not have to be repeated here. The most important methods for the biblical periods are the radiocarbon method and dendrochronology (tree-ring chronology). For certain research designs it might be useful to employ also thermoluminiscence or archaeo-magnetism.

Calibrated radiocarbon dates have played a key-role in recent chronology debates concerning the ANE. These dates do not provide a single undisputed calendar date for samples taken from archaeological contexts. Radiocarbon dates are accompanied by an estimate of the probable error and thus given with the range of a plus/minus term of up to several decades. This range of uncertainty depends on archaeological sampling procedures, counting errors, background cosmic radiation, calibration curves, and other factors involved. Obviously, this uncertainty allows a vivid debate on the matter. To reduce such uncertain

3. Absolute Chronology

Archaeological Periods	Kings of Israel	Kings of Judah	Ancient Near East
	Saul 10th cent.		
on Age IB	Ish-Bosheth		
	10th cent.		
	David		
	10th cent.		
	Solomon 10th cent.		Shishak/Sheshonq
	Jeroboam I	Rehoboam	
	(?)-907	(?)–910	
Iron Age IIA Early	Nadab	Abijam	
	907–906 Baasha	910–908(?)	
	906-883		
	Elah		
	883-882 Zimoni	Asa 908–868 (?)	
	Zimri 882/878	900-008 (!)	
	Omri		
	882/878-871/870		<u>ci i ""</u>
	Ahab 871/870–852/851	Jehoshaphat 868–852/847*	Shalmaneser III 858–824
	Ahaziah	Jehoram	000 027
	852/851-851/850	852/847-843/842*	
on Age IIA Late	Joram	Ahaziah	
	851/850-843/842	843/842 Athaliah	
	Jehu 843/842–816	843/842–838/837	Hazael
		Joash	Bar-Hadad
	Jehoahaz	838/837–799	Adad-narari III
	816–800 Jehoash	Amaziah	810–783
	800–785	799–771	
	Jeroboam II	Azariah (Uzziah)	
	 Zechariah	785/771–734*	
	745	Jotham	
	Shallum	757–742*	
	745		
Iron Age IIB	Menahem 745–738/737		
	Pekahiah		Tiglath-pilesar III
	738/737–736	Ahaz	744–727
	Pekah 735–732	742/734–723*	
	Hoshea		Sargon II
	731–724/723		721–705
		Hezekiah	Sennacherib
		723–695 Manasseh	704–681 Esarhaddon
		694–640	680–669
		Amon	Ashurbanipal
		640/639–638	668–612
		Josiah 638–609/608	Nabopolassar 626–605
		Jehoahaz	020 000
on Age IIC		609/608	
		Jehoiakim	Nebuchadnezzar
		609/608–598/597 Jehoiachin	605–562
		598/597	
		Zedekiah	
		598/597–587/586	

* Includes years as coregent (dates: GERTZ et al. 2010:608)

Table 3: Kings of Israel and Judah

ties radiocarbon dates should be based on short lived samples such as grain that was carbonized within a short period after its harvest. Using samples from wooden beams that were continuously re-used and recycled over a long period will provide a date for the cutting of the beam, but not for the construction of the layer in which such a beam was re-used. This is a potential source of error that has been labeled the "old wood effect."

Dendrochronology or tree-ring dating is an increasingly important dating technique for the ANE. It is dependent on a master sequence of wood species that provide continuous chronological data for a particular region. Such sequences are available, for example, in Anatolia, whereas there is a certain lack of adequate samples for the Southern Levant (MANNING et al. 2016).

4. Chronology Debates and the Chronology of the EBW

The chronology of the ANE and of the Southern Levant in particular is under constant debate. In recent years the chronology of the Chalc., the Bronze Ages, and the Iron Age were modified in accordance with new scientific dates and correlations with the historical record. Comparing the current chronology of the Southern Levant with the chronologies published before 1996 reveals major changes that have not yet been fully published in standard handbooks.

The New Encyclopedia of Archaeological Excavations in the Holy Land (NEAEHL) provides a list of historical and archaeological periods which is largely obsolete today (1993/NEAEHL 4:1529). Recently, a new handbook available only in Hebrew offers an updated comprehensive summary of the chronology of the Southern Levant (FAUST/ KATZ 2019–2020).

Many of the dates presented here are now modified since the 1993 edition of the NEAEHL: the end of the Chalc. and the beginning of EB I are now dated around ca. 3,800 B.C.E. The multi-disciplinary "Associated Regional Chronologies for the Ancient Near East and the Eastern Mediterranean" and the "Synchronisation of Civilisations in the Eastern Mediterranean in the 2nd Millennium B. C." suggested a revision of the chronologies of the Bronze Ages.

As for the end of the LBA there is increasing evidence that this period lasted into the early 12th cent. B.C.E., the traditional date of 1200 B.C.E. as provided, for example, by the NEAEHL should be revised. LB III (or Iron Age IA) of the 12th cent. B.C.E. is characterized by innovations and continuations. Local LBA material culture such as ceramics continues in Iron Age IA, while Cypriot and Mycenaean pottery imports ceased. Among the innovations are the Philistine material culture that appeared in the southern coastal plain and the intensive new settlement in the Central Hill Country. At the same time small Bronze Age citystates continued to exist in the Jezreel valley and the Shephelah that resemble in almost all aspects the material culture of the LBA. Another continuation is the Egyptian domination of at least the southwestern part of the Southern Levant during most of the 12th cent. B.C.E.

Unfortunately, there are a number of alternative names for the ancient periods in the Southern Levant. The Intermediate Bronze Age (IBA) is also called "Early Bronze Age IV" (EB IV) or "Middle Bronze Age I" (MB I). The Middle Bronze Ages I– III can be labeled "Middle Bronze Age IIA, IIB, and IIC." The "Late Bronze Age III" (LBA III) in the terminology of Tel Aviv University is known as "Iron Age IA" at the Hebrew University of Jerusalem.

There has been an especially vigorous debate on the Iron Age chronology of the Southern Levant. Before 1996, the traditional chronology of the 11th through 9th cent. B.C.E. was constructed mainly by correlating archaeological phenomena with biblical narratives and with a Bible-derived chronology. In 1996 Israel Finkelstein proposed to lower the traditional dates of the Iron Age (FINKELSTEIN 1996; 2005). One of Finkelstein's key points was the date of Megiddo Stratum VA/ IVB and the construction of the Iron Age palace in Jezreel. Both sites were excavated during the early 1990s and it soon became clear that the pottery in Megiddo Stratum VA/IVB that was considered to be from the Solomonic period was identical with that of the palace construction at Jezreel that was dated to the times of Ahab. Could it be that the assumed time difference of some 80 years did not find any expression in the development of pottery? Finkelstein concluded that Megiddo Stratum VA/IVB should be dated to the time of King Ahab. Thus, the architecture and artifacts dated previously to the period of King Solomon were now assigned to the Omride period by Finkelstein. This triggered an intensive discussion on the chronology of this period (BEN-TOR 2001; KLETTER 2004; MAZAR 2005; 1997).

The debate shifted soon into an archaeological stalemate that archaeologists have tried to resolve with radiocarbon dating. A comprehensive radiocarbon program was initiated by Ayelet Gilboa, Ilan Sharon, and Elisabetta Boaretto that involved several hundreds of measurements from 21 sites in Israel. This project created the extensive databases necessary for the resolution of the tight chronological problems typical of historical periods involved in this debate. The results of the first phase of this comprehensive dating analysis favored a new, lower chronology (SHARON et al. 2007). After initial refusal, Amihai Mazar also modified the traditional chronology (MAZAR 2005).

Although emphasizing their differences, the leading protagonists thus find themselves now within a margin of difference so small that one can talk now about one chronological system. Finkelstein and Mazar still disagree about some 50 years for the transition from Iron Age IB to Iron Age IIA. Mazar dates this transition into the first half of the 10th cent. B.C.E., while Finkelstein dates it to the second half of that century. Given the lack of precise resolution in ceramic chronology, the difference of 50 years between Mazar and Finkelstein can be integrated into one new scheme. In other regions and periods archaeologists would probably not argue so fiercely about 50 years and one may assume that they do in this case only because these 50 years are considered to be the time of David and Solomon, a topic loaded with ideologies, religious beliefs, and politics.

The controversy is essentially over a transitional phase around 950 B.C.E. This transition from Iron Age I to Iron Age IIA may have occurred at some sites somewhat earlier and at others a few years later. Thus, the transition may have been a process of several decades before and after ca. 950 B.C.E. and it is impossible to achieve a more precise resolution with the techniques available today such as pottery chronology and radiocarbon dating (SHARON et al. 2007).

Most archaeologists agree today on a new subdivision of Iron Age IIA into two phases during the 10th and 9th cent. B.C.E. into the sub-phases Iron Age IIA Early and Late (HERZOG/SINGER-AVITZ 2004; 2006).

The radiocarbon dates oust somewhat the Shishak (Sheshong I) campaign of its prominent role in past chronology debates. Although the list found in Karnak, Egypt, which names at least 154 towns that Shishak claimed to have dominated is mentioned in the Bible for the fifth year of king Rehoboam (1 Kgs 14:25-28; 2 Chr 12:2-12) there are a number of problems using this campaign as a chronological anchor. Shishak's rule was dated to ca. 945-924 B.C.E., his campaign to the Southern Levant is assumed to have taken place in 926/925 B.C.E. (KITCHEN 1973:72-76). It is often overlooked, however, that these dates cannot help dating the chronology of ancient Israel, because Kitchen dated Shishak primarily by references to biblical dates. In the past, archaeologists assumed that destructions found at various sites can be associated with Shishak's campaign. It is now debated whether the sites in Shishak's list were indeed destroyed by this pharaoh.

Yet, there seems to be a correlation between the list of Shishak and the archaeological record of the Southern Levant. In his records the pharaoh made reference to sites in the Negev that were only founded in Early Iron Age IIA. This means that Iron Age IIA had already begun by the time Shishak arrived in the Southern Levant. Moreover, the pharaoh mentioned a flourishing settlement in the Negev, which must have already existed for some time. Thus, the beginning of Early Iron Age IIA must have been before ca. 940–920 B.C.E.

Since we are still lacking sufficient radiocarbon dates for Iron Age IIA Late, the current discussions correlate this phase mainly with the historical biblical narratives. Thus, Iron Age IIA Late could begin with the developments of Iron Age in the Southern Levant under the Omrides after 880 B.C.E. The phase also includes the later Aramean supremacy installed by Hazael and may have ended with the rise of a new powerful Israelite government under Jehoash and Jeroboam II between 800 and 780 B.C.E.

While the beginning of Iron Age IIA is now dated by radiocarbon dates (SHARON et al. 2007), the transition from Iron Age IIA Early to Late and the end of Iron Age IIA Late are still uncertain. At present it is only an assumption to identify the rise of the Omride Dynasty in 882 B.C.E. as one of the major factors in the transition from Iron Age IIA Early to Late. We also do not know precisely the historical impact of Hazael regarding the end of this period. Archaeologists presently only begin to differentiate the developments in the north and the south of the Southern Levant during this period (HERZOG/SINGER-AVITZ 2004; 2006).

Another major question is the end of Iron Age IIB. It is increasingly realized that the material culture of the 8th cent. B.C.E. was not entirely replaced with the Assyrian conquest by assemblages of Iron Age IIC. In fact, most ceramic types of Iron Age IIB continued at sites dated after 700 B.C.E. and the major pottery types of Iron Age IIC were introduced only around 650 B.C.E. This debate is expressed in our chronological table below with dating the transition from Iron Age IIB to Iron Age IIC at "700/650 B.C.E."

Later phases of the Iron Age, the Persian period, and the Hellenistic-Roman chronology are currently not under debate and the relationship between material culture and its archaeological phases with the historical calendar dates remain as outlined in the current standard literature.

The relative chronologies of Jordan, Syria, and Lebanon are based on local pottery styles and regional developments in the material culture which are to some extent interconnected. Relative correlations between these regions are established with the help of imported artifacts. During the LBA these imports are mainly Cypriot and Mycenaean ceramics. During the Iron Age correlations are established especially with the help of Cypriot ceramics. Absolute dates are difficult to establish for the LBA, during the Iron Age the Assyrian and Babylonian records provide chronological bench marks (LEHMANN 1996; MAZZONI 2000).

For Syria and Lebanon, a distinct chronological terminology was developed that closely follows the internal developments in the region (AKKER-MANS/SCHWARTZ 2003; HEINZ 2002; MAZZONI 2000). The Jordanian chronology relates closely to the one established for the Southern Levant. Although Jordan developed a distinct material culture during the Bronze and Iron Ages, the social and economic processes in the country run similar to the ones in the Southern Levant and the absolute chronology of Jordan is currently still dependent on the one developed for the Southern Levant (MACDONALD/ADAMS/BIENKOWSKI 2001; 2000; HOMÈS-FRÉDÉRICQ/HENNESSY STAGER 1986-1989).

5. Bibliography

AKKERMANS, P. M. M. G./SCHWARTZ, G. M., 2003, The Archaeology of Syria: From Complex Hunter-Gatherers to Early Urban Societies (ca. 16000-300 B. C.), Cambridge, U.K. ♦ BEN-TOR, A., 2001, Responding to Finkelstein's Addendum (on the Dating of Hazor X-VII), TA 28.2:301-304 ♦ BIETAK, M./CZERNY, E. (eds.), 2007, The Synchronisation of Civilisations in the Eastern Mediterranean in the Second Millennium B. C., vol. 3: Proceedings of the SCIEM 2000 - 2nd EuroConference, Vienna 28th of May-1st June 2003, DÖAW 37/Contributions to the Chronology of the Eastern Mediterranean 9, Vienna 🜢 FAUST, A./KATZ, H. (eds.), 2019–2020, Archaeology of the Land of Israel: From the Neolithic to Alexander the Great 1–2, Raanana (Hebrew) ♦ FINKELSTEIN, I., 1996, The Archaeology of the United Monarchy: An Alternative View, Levant 28:177–187 ♦ 2005, High or Low: Megiddo and Tel Rehov, in: T. E. LEVY/T. HIGHAM (eds.), The Bible and Radiocarbon Dating, London/Oakville:302–309♦ GASCHE, H., et al., 1998, Dating the Fall of Babylon: A Reappraisal of Second-Millennium Chronology, Mesopotamian History and Environment Series 2, Memoirs 4, Ghent/Chicago ♦ GERTZ, J. C., et al. (eds.), ⁴2010, Grundinformation Altes Testament: Eine Einführung in Literatur, Religion und Geschichte des Alten Testaments, UTB 2745, Göttingen ♦ HEINZ, M., 2002, Altsyrien und Libanon: Geschichte, Wirtschaft, Kultur vom Neolithikum bis Nebukadnezar, Darmstadt HERZOG, Z./SINGER-AVITZ, L., 2004, Redefining the Centre: The Emergence of State in Judah, TA 31:209-244 ♦ 2006, Sub-dividing the Iron Age IIA in Northern Israel: A Suggested Solution to the Chronological Debate, TA 33.2:163–195 ♦ HOMÈS-FRÉDÉRICQ, D./HEN-NESSY, J.B. (eds.), 1986–1989, Archaeology of Jordan, vol. 1: Bibliography and Gazetteer of Surveys and Sites, vol. 2: Field Reports: Surveys and Sites, Akkadica Suppl. 3, 7, Leuven ♦ HORNUNG, E./KRAUSS, R./WARBURTON, D. A. (eds.), 2006, Ancient Egyptian Chronology, HO 83, 1. Abt.: Der Nahe und der Mittlere Osten = Handbook of Oriental Studies, Sect. 1: The Near and Middle East, Leiden et al. KITCHEN, K.A., 1973, The Third Intermediate Period in Egypt (1100–650 B. C.), Warminster♦ 1992, Egypt, History of (Chronology), ABD 2:322–331 ♦ KLETTER, R., 2004, Chronology and United Monarchy: A Methodological Review, ZDPV 120:13-54 ♦ LEH-MANN, G., 1996, Untersuchungen zur späten Eisenzeit in Syrien und Libanon: Stratigraphie und Keramikformen zwischen ca. 720 bis 300 v. Chr., AVO 5, Münster 🜢 MACDONALD, B./ADAMS, R. B./BIENKOWSKI, P. (eds.), 2001, The Archaeology of Jordan, Levantine Archaeology 1, Sheffield & MANNING, S. W., et al., 2016, Integrated Tree-Ring-Radiocarbon High-Resolution Timeframe to Resolve Earlier Second Millennium BCE Mesopotamian Chronology, PLoS ONE 11.7:doi:10.1371/journal.pone.0157144 MAZAR, A., 1997, Iron Age Chronology: A Reply to I. Finkelstein, Levant 29:157–167 ♦ 2005, The Debate over the Chronology of the Iron Age in the Southern Levant: Its History, the Current Situation, and a Suggested Resolution, in: T. E. LEVY/T. HIG-HAM (eds.), The Bible and Radiocarbon Dating, London/Oakville:15–30 ♦ MAZZONI, S., 2000, Syria and the Periodization of the Iron Age: A Cross-Cultural Perspective, in: G. BUNNENS (ed.), Essays on Syria in the Iron Age, ANES Suppl. 7, Louvain:31-60 ♦ MÜNGER, S., 2005, Stamp Seal Amulets and Early Iron Age Chronology, in: T. E. LEVY/T. HIGHAM (eds.), The Bible and Radiocarbon Dating, London/Oakville:381-404 & REN-FREW, C./BAHN, P., 2004, Archaeology: Theory, Methods, and Practice, London & SHARON, I., et al., 2007, Report on the First Stage of the Iron Age Dating Project in Israel: Supporting a Low Chronology, Radiocarbon 49.1: 1–46 ♦ STAGER, L.E. (ed.), 2000, The Archaeology of Jordan and Beyond (FS James A. Sauer), Studies in the Archaeology and History of the Levant 1, Winona Lake WEIPPERT, H., 1991, Metallzeitalter und Kulturepochen, ZDPV 107:1-23.

Gunnar Lehmann

II. Archaeology and Cultural History

1. Objectives and Methods

Archaeology can be defined as the study of the human past, based on the discovery, analysis, and interpretation of various kinds of physical evidence. Broadly speaking, archaeology aims to understand the evolution of the human species, and the development and change in culture, society, and daily life of ancient humans from all periods.

The evidence on which archaeology is based is the material remains of, and related to, human activity. This can include: objects created by the humans themselves (such as stone \rightarrow tools, \rightarrow pottery, coins [\rightarrow finance], architecture, etc.); biological remains of humans (such as skeletons, feces, etc.); ecofacts – evidence on the ecological and biological surroundings of ancient humans; and environmental information – on the physical environment and surroundings of ancient humans.

Archaeological evidence is attained in various ways. This can be done through excavations of archaeological sites (on land or underwater), through surface survey (collecting archaeological finds from the surface of sites without excavation), from various types of remote sensing (such as aerial photography, ground penetrating radar, magnetometry, LiDAR scanning, etc.), as well as various ecofacts and geofacts which can be collected from the archaeological sites and their surroundings.

It is important to remember that the preservation of the human past is very partial, at best. Some materials (particularly organic) most often do not survive, and added to that, the long time since the periods of use, and various destructive activities and processes (such as corrosion, erosion, later building activities, etc.) can destroy the remains as well. Due to this, archaeologists attempt to recover evidence of the past from a wide range of types of evidence, utilizing a broad range of scientific disciplines and perspectives whether from the human and social sciences, and to the biological and exact sciences. In fact, archaeology is one of the most inter- and multi-disciplinary fields of research that exists, due to its utilization of such a broad range of scientific perspectives for the study of the very diverse archaeological remains.

Archaeology is a relatively young field of enquiry. While the interest in the past and its physical remains existed even in the ANE and classical antiquity, the beginning of modern archaeology, and its development out of "antiquarianism," is seen only in the late 18th and early 19th cent. C. E. At this time, the techniques of archaeological excavation and the understanding of archaeological sites went through important developments, and in particular, the understanding of the principles of stratigraphy and object typology. In the last few decades, archaeology has developed substantially as well, with the incorporation of a broad range of analytic perspectives regularly used in the archaeologist's "toolkit."

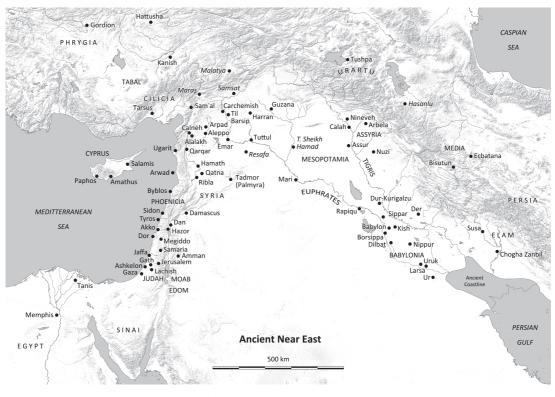
2. History of Research

The archaeology of Palestine has often been embroiled in ideological and political issues. For many years, the study of the periods from the late Prehistoric periods (ca. 10,000 B.C.E.) and up to and including the Roman and Byzantine periods (ca. 1st cent. B.C.E.–4th cent. C. E.) was subsumed under the title of "Biblical Archaeology."

There are those who claim that the term – "Biblical Archaeology" – should not be used, as it shows preference to a specific written source, which carried a lot of religious and ideological baggage. Accordingly, some would prefer the terms, "Archaeology of Palestine" (as used in the present review), "the Archaeology of the Southern Levant," or "the Archaeology of the Bronze and Iron Age Eastern Mediterranean."

A second issue around which there is much controversy in and relating to "Biblical Archaeology" is whether or not this field is used – and misused – in the context of modern political and religious ideologies. In the past, and in some cases, even today, discoveries, or in some cases, lack of discoveries, have been used to buttress ideological views – claims that this or that find proves that the Land of Israel 'belongs' to the Jews, or that it doesn't; or claims that this or that find corroborates and disproves a specific biblical story – and thus strengthening, or weakening, religious beliefs.

The scientific discipline of the archaeology of Palestine – and "Biblical Archaeology" – began in the mid-19th cent. C. E., when scholars from various western (mainly colonial) countries (Edward



Introduction map #1: Ancient Near East

Robinson [USA]; Charles Warren/Charles Wilson [UK], Charles Clermont-Ganneau [France]) commenced the study of the history, cultures, and archaeological remains of the "Biblical Lands" - the ANE (\rightarrow map Introduction #1). The impetus behind these early researchers was both to clarify the cultural background of the Bible in the context of Judeo-Christian traditions and culture, but also, to enable the various western powers to stake political claims in the region. The British Palestine Exploration Fund (PEF) was the leading institution in the first few decades, but French, German, American, and even Russian societies were involved in early archaeological exploration of the region. Towards the end of the 19th and the early 20th cent., excavations commenced in the region, both in Israel/Palestine, but also in adjacent regions. Prominent archaeologists of this stage were figures such as William M.F. Petrie, Frederick Jones Bliss, R.A. Stewart Macalister, Gottlieb Schumacher, and Louis-Hugues Vincent, with early excavations conducted at urban sites such as Jerusalem, Gezer, Gath (Tell es-Safi), Tell el-Farah (S), Jericho, and Megiddo. At the same time, exploration and excavations in Egypt and Mesopotamia, and the decipherment of ancient Egyptian and Akkadian, added substantial sources. That said, most of these early excavations were conducted in a rather haphazard manner, both in the excavations themselves and in their subsequent publications.

After the First World War, during the time of the British Mandate in Palestine (1922-1948), archaeological research in Israel/Palestine and neighboring lands increased considerably, and large-scale excavations were conducted at many sites. After World War II, the archaeology of the region in general and of Palestine in particular, went through a substantial development. Western scholars and institutions continued to work in the region, and archaeology in Israel, conducted extensively by Israeli scholars, developed, with excavations and surveys conducted at many sites and regions in Israel. While excavation methods substantially improved during this period, a major stumbling block was the lack of comprehensive publications of many of these excavations.

More recently, in the last two decades or so, extensive excavations, with extensive remains, continued to be carried out in Israel and surrounding countries (\rightarrow map Introduction #2). Of particular importance are the substantial methodological and theoretical developments that have occurred in the archaeology of Palestine in the last few dec-



Introduction map #2: Archaeological and historical sites in the Southern Levant.

ades, which previously was not always a strong point of archaeological research in this region. In addition, the early focus on urban sites has been complemented by a closer view on rural sites and landscape archaeology. At most sites, meticulous excavation methods are employed, along with an expanding utilization of inter- and multi-disciplinary research designs, and a heightened awareness of theoretical perspectives in the planning, carrying out, and interpretation of archaeological excavations and research. Similarly, a substantial improvement in the amount of excavations that are published (including online) is seen in recent years, while the relationship between direct, and 'naïve' connections between the finds and the Hebrew Bible are much less common among contemporary practitioners in the field. By and large, modern archaeology in this region has become a highly sophisticated branch of archaeology, many times being at the very forefront of archaeological research in the world.

3. Diachronic Cultural History

For the chronological scheme used, see above, section I on chronology; for the settlement history please consult (\Rightarrow map City#1–10, col. 134–159).

3.1. Neolithic Period (ca. 10,200–5000 B.C.E.)

The Neolithic period in Palestine, and in the ANE in general, is a period of cardinal importance in human global history. During this period the processes of "Neolithization" (also known as the "Neolithic Revolution") took place, in which a gradual process of the appearance of domesticated \rightarrow agriculture and sedentary, village-based lifestyles appeared. These processes began towards the end of the previous Epipaleolithic period (and in particular in the Natufian culture), developed in a non-linear manner during the Neolithic, and some aspects even continued to develop later, but overall, major components of this major change in human subsistence and culture can be placed within the Neolithic period. During this period, many important 'firsts' and developments occurred, including the appearance of various technologies (such as the management of fire, water, plastic materials such as \rightarrow pottery), social hierarchy, extensive amplification of ritual (particularly communal), and long-range connectivity. All these processes were part of the shift from the multi-millennial traditions of hunter-gather subsistence patterns, to a growing emphasis on cultivation, domesticated agriculture, agropastoralism, side by side with population growth, and the concomitant development of related socio-economic structures. The rise of the Neolithic cultures is often connected to environmental conditions, in particular the end of the "Younger Dryas" – the final cold and dry spell of the last glacial period, ca. 10,000 B.C.E., along with the intensification of practices that began to occur in the late Epipaleolithic period, such as incipient sedentism, gathering of wild grains, and the first evidence of plant domestication. All these set the stage for the process of Neolithization, even if this was a very nonlinear process.

Pre-Pottery Neolithic A (PPNA)

The PPNA, while showing some continuity with the Natufian culture, displays a major change in settlement patterns and types. A concentration of settlements of varying sizes emerges, many of which are situated in the Jordan Valley. The large site of Jericho stands out with its spectacular and unique wall and \rightarrow tower, most likely of ceremonial nature.

Most of the architecture, particularly domestic, was oval in plan, with the beginning of use of sundried mudbrick. PPNA subsistence integrated cultivation, foraging, and \rightarrow hunting, with limited domesticated species such as fig, lentils, and broad bean. Hunting of small and medium size animals is seen, even if less than in previous periods. The only domesticated animal in this period is the dog, which was present in the Natufian as well.

Chipped and \rightarrow ground stone objects display changes in this period, among which the appearance of specific types of arrowheads, sickle blades, and axes, along with shallow lower grinding stones, seemingly related to the proliferation of cereal consumption. While poorly preserved, there is evidence of a sophisticated \rightarrow basketry production tradition. Burial is usually within settlements, at times within \rightarrow houses, including post-mortem skull removal, a practice originating in the Natufian culture. Ritual objects, including anthropomorphic and zoomorphic figurines are found. Evidence of long-range connectivity is seen as well, exemplified by the distribution of marine mollusks (Mediterranean and Red Sea), and stones of distant origins (obsidian and greenstone), with certain sites perhaps serving as hubs for this \rightarrow trade. The reasons for the demise of the PPNA are not clear, perhaps related to climatic changes.

Pre-Pottery Neolithic B (PPNB)

The PPNB represents the floruit of the Neolithic. While in the early PPNB there are relatively few sites, during later phases of this period there was extensive settlement in sites of varying sizes – from small to "mega-sites," in various parts of the region. The ongoing improvement in climate conditions enabled the expansion and development of settlement and \rightarrow agriculture.

Domestic architecture in the PPNB shifted to large roomed rectangular structures, most probably the abodes of nuclear families. Houses were built of mudbrick with extensive use of lime plaster on the floors and walls (\rightarrow construction technique). Throughout the PPNB there is a lot of evidence of cultic and ritual activities. This includes defined ritual areas, at times with \rightarrow standing stones. Some sites have cultic buildings (e.g., 'Ain Ghazal), while at others (e.g., Kfar Hahoresh) there is a combination of ritual and burial activities. Similarly, the cave of Nahal Hemar in the Judean Desert was a repository for \rightarrow cultic equipment, related to an as yet unknown ritual site. Ritual paraphernalia includes baked clay and stone figurines (mainly in the north), stone \rightarrow masks (in the Cisjordanian central hills), and lime plaster \rightarrow sculptures (Jericho, 'Ain Ghazal).

Burials were usually located within settlements, but at times at separate sites, with burial customs continuing older customs such as post-mortem removal of skulls, which at times were even modeled with plaster or tar. At the same time, other types of \rightarrow tombs were known, such as in pits, cists, and hearths.

Subsistence became more diverse, combining farming, foraging, hunting, herding, and \rightarrow fishing. Non-fired pottery vessels ("white ware") appear as harbingers of the pottery in the next period. Finds from the Nahal Hemar cave provide evidence of \rightarrow basketry, matting, and \rightarrow weaving (the latter using flax), as well as long-range exchange of exotic items from a broad range of regions, covering the entire ANE. The floruit of the PPNB came to an end quite suddenly, perhaps relating to the rapid climate deterioration that occurred ca. 6,200 B.C.E. (the "8,200 yr. B. P. event").

Pottery Neolithic A (PNA)

While the new appearance of \rightarrow pottery is indicated in this period's name, in fact the early parts of this period show much continuity with the PPNB. Two main cultures are known in the Mediterranean regions in this period, the Yarmoukian and the Lodian/Jericho IX. It is debated whether they are regional or chronological differentiations, perhaps in fact a bit of both. At various sites in the Jordan Valley and the coastal plain, as well as in the Transjordanian highlands, there is evidence of full-scale domesticated agriculture, with farming of wheat, barley, and legumes, along with sheep, goats, cattle, and pigs. Sha'ar ha-Golan, the largest of the Yarmoukian sites, has indications of site planning, and perhaps even hints to later urban concepts as well. A hallmark of the Yarmoukian culture are the various stone and clay human figurines, with the unique pointed heads, coffee bean eyes, and accentuated female thighs (\rightarrow idol). Very few burials have been found, most likely indicating that the dead were disposed in a manner which did not survive in the archaeological record.

Pottery Neolithic B (PNB)

The final stage of the Neolithic period, PNB, or the Wadi Rabah Culture, is a much debated period, with some suggesting (because there is no evidence of a break) that it should be characterized as the "Early Chalcolithic." Some aspects show continuity with the PNA, while others are harbingers of Chalc. cultural traits. This period is characterized by small settlements in the Mediterranean zone and small-scale seasonal sites in the arid zones. The shift to full-scale agropastoral subsistence occurred in this period, with a broad spectrum of domestic plants and animals, with hunting representing a small component. The handmade ceramic repertoire have several distinctive features, such as "bow rims" and black and red burnished wares. In the lithic repertoire, sickle blades are common, and stone and clay sling shots, and \rightarrow weaving implements are known as well.

3.2. Chalcolithic Period (Chalc., ca. 5,000–3,800/3,700 B.C.E.)

The Chalc. represents the next stage of socio-political complexity and technological development, bridging the appearance of \rightarrow village life in the Neolithic period, and the appearance of urbanism and related aspects in the EBA. While there is continuity between the PNB and the Chalc., crucial differences in settlement types and patterns, technology, burial, and subsistence occurred during the Chalc. This period was first identified at Tuleilat el-Ghassul in the Jordan Valley (therefore also the "Ghassulian" period). While in earlier research it was thought that the appearance of the Chalc. culture represents the influx of immigrants into the region, this is less accepted today. A dominant aspect in the Chalc. is regionalism. Subsistence patterns in the Chalc. indicate an intensification in comparison to the previous period. The majority of the population was sedentary, with widespread cereal and legume cultivation, at times with rudimentary irrigation (\rightarrow water management). The use of a broad range of domesticated animals (sheep, goat; \rightarrow animal husbandry) appears to have been intensified in this period, with the appearance of specialized pastoralism, focused on milk and/or wool production. Excavations and surveys indicate a complex matrix of settlements from this period, from small to very large sites, possibly indicating incipient polities (perhaps "chiefdoms"). The typical dwelling, of varying sizes, is a broad room structure often with a \rightarrow courtyard. At sites in the Northern Negev, the above ground construction is supplemented with extensive subterranean complexes.

A dramatic change seen in the Chalc. is in technology and craft production. Common types include the "V"-shaped bowl, chalices (often with fenestrated stands), large bowls and basins, various types of jars and cooking pots, and large storage pithoi, and the well-known ceramic "churn" – one of the hallmarks of this period, perhaps connected to the production of milk-related products (\Rightarrow dairy products).

Specialized metal production and \rightarrow metal working was an innovation of this period (see the finds from the Nahal Mishmar and Nahal Qanah caves). Copper-based objects of two types are known: utilitarian objects, made in open molds usually from oxide rich copper ores; and ritual/prestige items made usually of arsenical (or antimony or nickel rich) copper using the complex "lost-wax" technique. The ores used were both from nearby sources, as well as distant ones, and long range trade is also seen in other materials. The complex metallurgical technology corresponds to the rise in socio-political complexity at the time.

Burial practices in the Chalc. represent continuity of Neolithic traditions, and with new practices. Along with intra site burials, a range of new traditions are seen. This includes burial in clay and stone "ossuaries" of various types, often elaborately decorated with faces, noses, horns, breasts, etc. These are seen in cave or other types of burials (\rightarrow tombs). The "Cave of the Warrior" from the Judean Desert is a burial of a single male, with exceptionally well-preserved organic objects, including a shroud, a bow and arrows, sandals, and a wooden bowl. The lack of blatant socio-economic differentiations in burials, may perhaps indicate that despite the complexities noted above, Chalc. society was not overly hierarchical. Cult and religion during the Chalc. are extensive. The \rightarrow sanctuaries ('Ein Gedi, Gilat) include several structures of various sizes and shapes along with a wide range of installations. Of particular note are the symbolically laden → mural paintings from Tuleilat el-Ghassul and at Abu Hamid in Transjordan.

3.3. Early Bronze Age (EBA, ca. 3,800/3,700–2,500/2,400 B.C.E.)

The EBA is a period of immense importance in the cultural history of Palestine, the first period in which "urban" entities appeared. The process, definition, and the appearance of urban sites and related structures is a complex, drawn out, and highly debated issue. For the first several centuries of the EBA, rural life was the norm, and only in the transition between the late EB I and EB II substantial evidence appears of urban entities. Urbanism continues during EB II and EB III, to disappear in the next period, the Intermediate Bronze Age. During the EBA, we witness the appearance of new and previously unseen types of settlements, social hierarchy, public construction/projects, technologies and connectivity, setting the stage for much of the social and political structures seen in Palestine in pre-classical times.

Early Bronze Age I (EB I)

In previous research a break was seen between the Chalc. and EB I, but recent research demonstrates an extended cultural continuity between the periods. That said, regions that had been previously extensively settled were abandoned, and the village culture that developed had guite different socio-economic structures. The basis for these changes was a focus on the production of agricultural staple goods. Many of the central aspects of the Chalc. world order disappear, such as the importance of agro-pastoralism, the production of copper and \rightarrow ivory objects, and the complex ritual. The villages of EB IA were dispersed throughout all the Mediterranean zones of Palestine. The typical house of this period was an oval, broad room structure, with perhaps the earliest appearance of very simplified → fortifications. EB I metallurgy seems to have focused on utilitarian copper objects, with evidence of small-scale production at sites. Copper ores were from the Arabah Valley, from Feinan and Timna. Burials during the EB IA reflect the changes in society and ideology during this period. The enormous cemeteries found on the southeastern side of the Dead Sea Plain are comprised of shaft burials with several chambers, used by families over an extended time. Minimal evidence of social, economic, and gender differentiation, indicate the relatively noncomplex social structure, seemingly family oriented with little larger communal social structures. The dispersed and socially non-complex nature of the EB IA villages, with limited resources, community cohesion, and economic connections came to an end in a gradual manner.

These patterns changed in the EB IB. While village life continued to be at the center of the socioeconomic structures in Palestine, one sees an impressive growth in numbers, size, and complexity. Thus, during the later EB IB there is extensive evidence of sprawling mega-villages and various signs of socio-economic centralization. The size of some of these sites is quite impressive, at times reaching ca. 20 ha. While at some sites the houses are multi-roomed rectilinear structures, other sites have structures of mixed plans, including ovoid and rectilinear side by side. In most villages there appear to be house compounds with multi-rooms and various domestic installations.

The most impressive architecture of this period was found at Megiddo. In the lowest levels of the area with cultic precinct throughout the entire Bronze Age, three \rightarrow sanctuaries dating to the EB IB were revealed. The two earliest are courtyard temples with broad rooms at the back. Noteworthy are the incised decorations of ritual nature that were found on the courtyard paving. There is extensive evidence of regional burial customs from this period: In the Mediterranean regions, the common burial is in a communal cave tomb, in Lebanon the tradition of pithos burials from the previous period continues, while in Transjordan, dolmens and other megalithic burials are common.

Connectivity between Egypt and Canaan is paramount in the EB IB. Although some contact existed in the early EB IB, in the later phase of the EB IB, parallel to the unification of Egypt (traditionally ascribed to King Narmer), the character of the contacts with Egypt changed. Throughout Southwestern Canaan, sites with evidence of Egyptian and Egyptianizing material culture are found. At first understood as evidence of an Egyptian conquest and colonization, this could be the result of a system of trade emporia/diasporas, collecting Canaanite agricultural produce, whether peacefully or forcefully, for transshipment to Egypt. The large fortified site of Tell es-Sakan, near Gaza, served as the apparent royal center of the Egyptian activity in the region, with various sites serving different functions in this network. A glyptic tradition is evident as well, displaying influence, though very distant, of Mesopotamian motifs. This is seen in some jars that are decorated with cylinder seal impressions (most often using the tête-bêche motif), as well as a few stamp seals with animal motifs.

Late in the 4th mill. B.C.E., the EB IB "world order" comes to an end. Throughout the entire region most of the village sites are abandoned, and in the following period, new and different sites are occupied. In the south, the Egyptian presence ends. It appears that weaknesses in the socioeconomic structure of the EB IB village society brought about its collapse.

Early Bronze Age II (EB II)

The flourit of urbanism in Palestine occurs during the EB II. This includes a mosaic of fortified settlements, various signs of societal integration, supraregional production and distribution, reflecting a common cultural ethos, and the disappearance of cemeteries. Recent radiometric dating of the EBA has shown that this period is quite brief (100–150 years), as opposed to several centuries in earlier literature.

The shift in the settlement pattern during the EB II is dramatic. Not only were many settlements abandoned, or destroyed and later resettled, many new sites in different regions were settled. A dense mosaic of fortified sites are found in all the Mediterranean regions. The fortified sites of the EB II are of various sizes. Urban planning was closely integrated with the fortifications, with houses and neighborhoods built in relation to them. At times, internal divisions can be seen in the settlements, whether through actual walls dividing different neighborhoods, or clusters of buildings in specific parts of the site. At several sites there is evidence of a gradual development of urbanism. The expansive excavations at several sites enable glimpses of the general urban fabric of these cities.

There are several types of houses in the EB II cities. At Arad and other related southern sites, the iconic "Arad house" with a broad room structure set in a courtyard is common. In central Palestine, variations on this house are seen, while in northern regions there are courtvard compounds. Larger scale architecture has been identified at several sites. An outstanding characteristic of the EB II is the standardization of \rightarrow pottery production. In Northern Palestine, a unique metallic ware (South Levantine Metallic ware; SLMW) is found at scores of sites, most likely produced at sites in the Northern Jordan Valley and the Beqa'a. This ware is not only used extensively in the northern regions, but it is exported to the south, as well as to Egypt, where it is found in the royal tombs at Abydos (and known as "Abydos Ware"). Similarly, pottery produced at Arad has been identified at sites in the Negev and Sinai. Very few cemeteries of this period have been identified, and in fact not many tombs are known. This appears to mirror the changes in kinship relations during this period, from a clan-based structure, to larger, site-oriented socio-political structures.

The economic structure and trade patterns of the EB II stand out in comparison to the periods before and after it. The character of the \rightarrow trade between Canaan and Egypt changed to that of trading partners, probably centered, from the Palestinian side, at a small number of nodal centers, such as Tel Arad and Tel Beth-Yerah. As opposed to the Egyptians who were present in Palestine and procured agricultural produce and natural resources from the locals in the EB I, these EB II centers collected the traded products and transshipped them, overland, in specific types of locally produced ceramic vessels, to Egypt. More so, the procurement of specific resources in areas far from these centers, such as copper and turquoise from Sinai, and bitumen and copper from the Dead Sea and the Arabah, were conducted under the auspices of these trading centers. Perhaps, the best example of this are the EB II settlements in Southern Sinai, near the ore locations, which have clear connections with Arad. Evidence of this trade is seen in contemporaneous Egypt, particularly in high status tombs. The reciprocal trade from Egypt is reflected in Egyptian pottery, stone palettes, and other objects, found at various sites in Palestine.

Towards the end of the EB II – perhaps because of internal social processes within the urban elites or due to external reasons – many sites were abandoned, others were destroyed and subsequently rebuilt, and regions that were in the EB II settlement system were almost completely abandoned.

Early Bronze Age III (EB III)

While the urban character of the settlement in Palestine continues, significant changes occur in relation to the preceding period: there is a change in the character and dispersal of settlements. Almost all excavated sites from this period are on mounds, many of which are reoccupied during this period. Trade connections between Egypt and most of Palestine declined because the Egyptian trade with the Levant shifted north, centering on Byblos and other regions to the north. Quite a few sites in Palestine provide a continuous, and dense, stratigraphic sequence for this period. Massive, well planned and well built \rightarrow fortifications at numerous sites are of a completely different character from the previous period. Large-scale public buildings, whether \rightarrow palaces, temples, or for other functions, are found. These public projects, and the communal efforts required for them, indicate a change in the socio-political structure in the EB III, and the appearance of social differentiation, between elites and "commoners" in the urban entities during this period. The very fact that such impressive fortifications were needed is evidence of tension between - and perhaps even within these EB III polities.

Interestingly, the mortuary landscape did not substantially change between the EB II and EB III, despite the many changes seen in other facets of life. Few new cemeteries are seen, and few show continuity between the two periods. An interesting mortuary tradition developed at Bab edh-Dhra, where above ground burial structures (so-called "charnel houses") were built, in which multiple burials were placed, perhaps each structure representing the dead of a certain family lineage. Despite the social differentiation seen in the EB III settlements, there is no evidence of exceptional tombs of local elites. Production technology, crafts, pottery, and trade during the EB III reflect both continuity and change. While often EB III pottery is coarser and less finely produced then in the EB II, large serving and storage vessels are typical of the EB III, perhaps reflecting the social needs of the EB III elites, such as for feasting events. A noteworthy development during this period is the appearance of the "Khirbet Kerak Ware" (KKW) pottery. This pottery (first found at Tel Beth-Yerah), reflecting pottery production and use of the Kura-Araxes cultures (originating in Northwestern Iran and Eastern Turkey, but spreading from there to the Levant), display production methods, forms, and decorations completely foreign to Palestine. The KKW pottery assemblage, along with other unique facets appearing with it, clearly reflect the arrival in Palestine, during the early EB III, of populations from regions northeast of Palestine. These newcomers settled at sites mainly in Northern Palestine, and at least in beginning, remained in well-defined "communities of practice." With time, in later phases of the EB III, these migrant communities were integrated into the local populations.

The end of EB III was a long, drawn out affair. Some of the urban sites were abandoned at an early stage, others around 2500 B.C.E., while a few continued until ca. 2400. This indicates that the demise of the EB III urban culture was not the result of monolithic causes (whether external or internal), but rather due to a complex set of processes, occurring over an extended period. Aspects of societal tensions between various elite groups on the one hand, and between elites and non-elite elements might be one set of causes. Another influential aspect might have been the rise in political and economic complexity in contemporaneous central and Northern Syria. There is evidence of Egyptian military expeditions to Palestine during the Old Kingdom (during the 5th-6th Dyn.), and they may have been one of the factors behind the collapse of the urban EBA culture. That said, seeing these military actions as having a primary role in the demise of the urban EBA is unlikely, as many urban sites were abandoned prior to these campaigns. No less important is the process of transition from the urban to the non-urban lifestyles characteristic of the next period, the IBA.

3.4. Intermediate Bronze Age (IBA, 2,500/2,400–2,000 B.C.E.)

The IBA presents a very different set of lifestyles and subsistence patterns, combining a mainly rural, along with semi-nomadic/nomadic lifestyles, the former primarily, but not only, in the Mediterranean zones, the latter particularly, but not only, in the arid zones. Current research indicates that grosso modo, the IBA can be divided into two phases, which seem to be reflected both in aspects of the material culture (as discussed below), but also in a transition to a drier climate (the so-called "4.2K event") in the late 3rd mill. B.C.E. As opposed to earlier research narratives. which suggested that the majority of the IBA population was of semi-nomadic/nomadic character, excavations in the last few decades have demonstrated that, by and large, sedentary rural life was the norm, in most parts of Palestine, both Mediterranean and arid. While many of the mounds that were settled during the EB III were abandoned, some continued with smaller-scale settlements. Very few settlements continued into this period as urban sites, save for a few on the Lebanese coast, perhaps to be explained in light of their connections with Syria and trade with Egypt and Mesopotamia. The extensive settlement in the Negev Highlands has been dated by radiocarbon almost exclusively to the early phase of the IBA, in fact overlapping with the end of the EB III in northern areas of Palestine. These settlements served as way stations for the trade of copper between the Arabah and Egypt, commencing yet at the end of the EB III, and continuing into the first part of the IBA. While in the past these settlements were seen as reflecting semi-nomadic populations, the architectural, botanical, and faunal data does not support this. Most importantly, the dating of this settlement phenomenon to the early IBA, before the drier period following the "4.2K event," explains how such a dense settlement pattern developed in this arid region.

On the other hand, settlement sites in the northern Jordan Valley and Transjordan have been dated to the second half of the IBA, both based on radiometric dates and pottery parallels from Syrian sites. This perhaps can be seen as evidence of connections (possibly trade in pastoral products) with the highly developed urban culture that existed in central and Northern Syria at this time. In fact, the vibrant continuation of developed urban life and complex socio-political structures in Syria (and in particular, at Ebla), enables us to see IBA Palestine as a peripheral zone of the Syrian urban core. Hints to this are seen in imports and imitations of Syrian-style pottery, the first appearance of small amounts of tin-bronze objects, limited luxury items of possible northern origins (such as the silver goblet from 'Ein Samiye), and the apparent appropriation of Syrian drinking vessels and habits during this period.

In IBA village sites in the north, rectilinear architecture is the norm, with groups of loosely planned courtyard complexes with multiple rooms. On the other hand, in the arid zones, the common architectural plan is of irregular clusters of rounded, simply built stone structures, often with a pillar supporting the \rightarrow roof (which in some cases was made of stone as well). At times, these structures are grouped together, perhaps reflecting the abode of an extended family. Some of these sites have hundreds of such structures, probably indicative of extended occupation of the site.

During the IBA there is extensive evidence of cemeteries in most regions in Palestine, often associated with nearby settlements. A broad range of \rightarrow tombs are known, which can be broadly divided into shaft cave tombs and built tombs, dolmens and other megalithic structures in basaltic regions, and tumuli in the arid zones. The cemeteries most probably reflect the clan and territorial ideology of IBA rural society, strikingly different from the urban landscape of the preceding EB II–III.

Craft and production demonstrate the villageoriented economic base of the period, and some ceramic connections with Syria. Agricultural practice, as seen through the archaeobotanical and zooarchaeological evidence in the Mediterranean regions, indicates small-scale \rightarrow animal husbandry (caprines, cattle, pigs). In arid zone sites there is some evidence of caprine herding practices, and less evidence of agricultural practices, strengthening the case for a copper \rightarrow trade-related function of many of the Negev Highland sites. Similarly, while some imported objects are known, they are quite limited, particularly if one takes into account the long duration of the IBA. It is clear that this period is more than just a brief interlude between the urban EBA and the urban MBA. Rather, it represents a long period in which rural lifestyle was the norm, socio-economic complexity was minimal, and Palestine was on the periphery of the vibrant urban cultures of central and Northern Syria.

3.5. Middle Bronze Age (MBA, 2000–1500 B.C.E.)

During the 20th cent. B.C.E., the ANE seems to have gone through what might be seen as an awakening of connectivity, perhaps related to climate improvement at this time, and to socio-political developments in various regions. In Egypt we see the rise of the Middle Kingdom with the 12th Dyn., in Anatolia the period of the Old Assyrian caravan karums (trading centers), and in Mesopotamia, the 1st Babylonian Dyn. (in the early 19th cent.), preceded by the Isin-Larsa period (late 21st/20th cent.). Due to these supra-regional socio-economic developments, some gradual, some more abrupt, changes are seen in Palestine, from the beginning of the MBA and onward. This includes new patterns of settlement, particularly the appearance, development, and spread of urbanism, changes in social structure and economy, evidence of connectivity with other regions in the ANE, new technologies, and most importantly, the first evidence of writing systems used in Palestine, as well as several written references to the region, in Egyptian and Mesopotamian sources. These processes begin in Palestine in the mid/ late 20th cent., and continue for an extended period. In fact, in the interior of Palestine, the full effects of this are seen only in the 18th cent. By and large, this period can be seen as the second urban period in Palestine, and the first time that this region plays a full-scale role in long-range and international webs of connectivity. While some new populations (e.g., "Amorites") may have arrived in Palestine at the beginning of and throughout the MBA, much evidence of population and cultural continuity with the preceding IBA can be

seen. In the MB I, with the rise of urbanism in Palestine and the regeneration of intense international trade in the ANE, polities, mostly small \rightarrow city states, begin to form, at first along the international routes (\rightarrow map Trade #1, col. 1045) and later, in MB II, in inland regions as well. It is clear that a major engine behind this process of regeneration was the beginning of participation in supra-regional trade. Towards the end of the Middle Kingdom, in Egypt there is evidence of a significant Western Asiatic presence, particularly in the eastern Nile Delta, which, during the subsequent 2nd Intermediate Period in Egypt (14th-17th Dyn., ca. parallel to MB II) leads to the formation of the "Hyksos" Dynasty in Upper Egypt, with strong connections with the Levant, and in particular, the meteoric rise of Avaris (Tell ed-Dab^ca), the Hyksos capital. Evidence of connectivity between Egypt and Palestine, and Palestine and regions to the north are seen at the time. With the rise of the Old Babylonian period in the latter part of MB I, the Syro-Mesopotamian sphere is a mosaic of large city states/kingdoms. Northern Palestine becomes part of this system, with Hazor serving as the southernmost link in the chain of these kingdoms. Evidence of this is clearly seen in the Akkadian letters found in Mari, with reference to trade and diplomatic relations, and with corresponding Akkadian documents found at Hazor as well.

Middle Bronze Age I (MB I)

Finds in the coastal plain, from Lebanon southwards, nicely illustrate the early stage of the MBA. Perhaps the most important site of the MB I is Tel Aphek, where a dense stratigraphy commencing from very early in the period was found. A sequence of palaces at the site, spanning the MBA, give a glimpse of the emerging political order – that of small polities situated on mounds, with a surrounding web of villages. A similar picture seems to emerge from the northern valleys, and further east in the Beth-Shean Valley, such as at Tell el-Hayyat and Tel Kitan. Both are village sites with a long MBA sequence, with \rightarrow sanctuaries that are first built in the early MB I.

Middle Bronze Age II (MB II)

During this period, the settlement in Palestine, in just about all the Mediterranean ecological zones, and some marginal zones as well, reaches a peak rarely seen in other periods. A closely woven matrix of settlements dots the land, covering the full range of settlement types. It has been estimated that more than 700 urban and rural sites existed in Palestine during MB II, and the overall population assessed at ca. 140,000 people. All these sites in the various ecozones were closely connected in a socio-political settlement hierarchy. Most likely, the dominant polities were micro-regional, small-sized city states, each ruled by a charismatic local leader and family. It can be assumed that in some cases, several of these were integrated or dependent on a large polity, forming a larger and more powerful polity. In the northeast, Hazor at ca. 100 ha in size, with massive \rightarrow fortifications, temples, and at least one if not two \rightarrow palaces, and with its strong connection with the Syro-Mesopotamian world (seen in the correspondence with Mari and in material culture) represents a kingdom which controlled major parts of Northeastern Palestine (and probably portions of Southern Syria as well). Its influence may have been felt as south as the Jezreel Valley, where other polities take over. Fortified sites probably controlled small kingdoms in these fertile areas, representing a much smaller scale type of polity, which was common in other parts of Palestine to the south. Regional differences in material culture indicate that from the Jezreel Valley and to the south, a southern oriented influence, towards Egypt (and during MB II, probably connected to the Hyksos in Egypt), was more common. On the north coast, Kabri is of note. The palace at Kabri, with its outstanding Aegean floor and \rightarrow mural painting is particularly important. Whoever ruled from this palace managed, at a relatively early stage of MB II, to bring Aegean craftsmen to Kabri to produce ar-

chitectural decorations typical of Crete and the Aegean. Most probably, the ruler(s) of Kabri controlled Northwestern Palestine, extending their rule to the west, to the Mediterranean Sea. and to the east to somewhere in the Upper Galilee, perhaps bordering with the Kingdom of Hazor. In the southern coastal plain and the Northwestern Negev, the sites of Ashkelon (on the coast) and Tel Haror (more inland), represent two important polities. A very different picture is seen in the central hills. While a chain of fortified sites are found in MB II, the scale of these cities, the polities they represent, and the regional settlement patterns around them, are much smaller. A case in point is Jerusalem. While fortified with massive stone walls (particularly surrounding the water source), over all, the MBA remains are somewhat limited (probably both due to size but also to preservation due to later activities). Around Jerusalem there is a network of villages, mainly to the west and southwest, but much less dense than in many other parts of the country.

Middle Bronze Age Material Culture

While first appearing sporadically in the MB I, large scale \rightarrow fortifications are one of the most characteristic aspects of MB II Palestine. In lowland areas the main feature of these fortifications are impressive earthen ramparts, comprised of well-planned layers of sediments, often with a built core (of brick or stone) and rarely with evidence of a wall on top. \rightarrow Gates, and occasionally \rightarrow towers are built into the ramparts. In hilly regions, there are more stone-built fortifications, often constructed with large so-called "Cyclopean" masonry. Both these types of fortifications at times also have a built glacis (revetment), and at times a moat. Based on analyses of settlement in some of the sites, only a portion of the area enclosed by these fortifications was in fact occupied. Thus, perhaps these fortifications may have served as an attempt by the ruling elites to force "domestication" - to an urban oriented ideology and compliance - on the population of Palestine. Domestic structures, both in cities and in smaller settlements are usually courtyard \rightarrow houses, of differing sizes. A variety of \rightarrow sanctuary types (the most common being the Syrian inspired "Migdol" temple) are known from MBA sites. In the cities, larger examples are found, while in the rural sites, smaller versions of these temples exist.

Technology during the MBA goes through several impressive developments, reflecting the socio-economic complexity and connectivity of MBA Palestine: Large scale and quite impressive \rightarrow water management systems are seen at several sites, including Gezer and Jerusalem, indicating an understanding of water tables and related issues, and demonstrating both impressive engineering abilities and comprehension of the strategic need for protecting and accessing water in times of insecurity. Extensive use of the potter's wheel, well-levigated and very well-fired wares, finely-made and decorated vessels, and massive production, demonstrate the impressive leap in the potter's craft during this period. A broad range of \rightarrow pottery types are known during the period, many demonstrating highly skilled potters' craft, with a wide dispersal of types both in Palestine and beyond. Certain pottery families of Palestinian origin are traded far and wide, and in some cases imitated in other regions (e.g., the "Tell el-Yahudiyeh Ware"); they are evidence of the role that Palestine played in the international trade of this period. Similar developments can be seen in other technologies as well. Bronze (tin alloyed copper) becomes common in Palestine. New types of weapons along with various tools appear, produced using sophisticated bronze casting techniques. Of note is the use of sophisticated production techniques in \rightarrow jewelry production, including fine examples of granulation and cloisonné decorations. These methods, along with the production of metal objects and the finely fired ceramics, indicate a significant rise in the pyro-technological abilities during this period.

Literacy, and writing technology, appear in Palestine during the MBA (see section III on Epigraphy). The earliest alphabetic writing during the MBA is the so-called "Proto-Sinaitic writing." Attested in Egypt and in particular at the copper and turquoise mines at Serabit el-Khadim in Sinai, it was probably formed by speakers of Canaanite who interacted with Egyptians, as the early alphabetic signs clearly show influence from Egyptian hieroglyphs.

Mortuary customs are an important part of MBA society. In the earlier phases of the MBA, single burials, often so-called "warrior burials," were common, perhaps hinting both to connections with the IBA traditions, and also to the slow transition to an urban culture. As the MBA develops, more and more multiple interment, multigenerational "family" \rightarrow tombs are found that were used for extended periods. These are often in the form of shaft tombs, a clear continuation of IBA mortuary architecture, but also in other types, such as built tombs made of stone or mudbrick. Tombs of upper echelon parts of society are known as well. At Hazor (and similarily in Megiddo), empty cavities under the apparent \rightarrow palace in the lower city have been interpreted as a royal hypogeum (burial), similar to royal burials found in Syria.

The processes leading to the end of the MBA can be connected to the end of the "Hyksos" rule in upper Egypt. It is now clear that the transition between the MBA and the LBA was not due to a monolithic event (such as the destruction of Avaris and the "expulsion" of the Hyksos from Egypt), but rather was a drawn-out multipronged and multi-causal process. Internal competition between the various MBA polities, along with growing external pressure from early New Kingdom Egypt, and perhaps the arrival of new ethnic elements (Hurrians?), may have contributed to this.

3.6. Late Bronze Age (LBA, 1500–1130 B.C.E.)

The LBA represents the first period in which Palestine fully enters the historical stage. Due to the written sources it is clear that the region of Palestine, during the LBA, can be referred to as Canaan and the overarching culture as Canaanite. The historical framework for the LBA is based, first and foremost on Egyptian history, from the end of the 2nd Intermediate Period and the rise of the New Kingdom with the beginning of the 18th Dyn., while the 20th Dyn., dating to the 12th cent., is seen by some as being parallel to the last phase of the LBA.

Throughout the early 18th Dyn., various Egyptian kings record military campaigns and the retrieval of taxes from Palestine, indicating that Canaan was under Egyptian control. During the reign of Thutmose III, there are extensive campaigns to Palestine, including the well-known battle of Megiddo, against a coalition of Canaanite cities. Subsequently, the Egyptian control of Canaan was solidified. The Battle of Kadesh in central Syria (1274 B.C.E.), between the Egyptians and the Hittites and their allies reinsured the Egyptian presence in Canaan, at least until the late 13th cent. In the late 19th and early 20th Dyn. there is extensive evidence of Egyptian activities in Palestine, particularly in the region of the Northwestern Negev and Gaza. During the reign of Ramses III incursions of the so-called Sea Peoples into this region are seen, and attempts by the Egyptians to counter this. While some see the early 12th cent. as the final stages of the LBA, others relate to this as the early phases of Iron Age I.

Some caveats are required: While it is tempting to connect the many historically attested Egyptian military campaigns to specific destruction levels at various sites of Palestine, there were other events during this period, which might have contributed to some of these destruction levels. The character of the Egyptian empire in Canaan needs to be carefully assessed. While it is agreed that throughout the LBA there was a continuous, if fluctuating, Egyptian rule, a matrix of ca. 20-30 mostly small scale polities existed throughout Palestine. It is clear that the Egyptian involvement, control, and even imperial rule in Canaan changed throughout the LBA and attempts to see this as a simplistic imperial, colonial framework is inaccurate. Egyptian control seems to have been manifested at various central sites, with minimal intervention beyond. There were Egyptians at some sites, most likely representatives of the Egyptian rule in Canaan. And, there clearly was an entanglement of Egyptian and local customs in the interaction between Egyptians and local Canaanites, most probably creating hybrid cultural manifestations, "third spaces" and "contact zones," with transcultural material assemblages that might challenge simplistic identifications of this or that group. It is only during the very end of the LBA and the beginning of Iron Age I that a more intensive Egyptian presence is felt in Canaan, primarily in the southwest, where there is evidence of Egyptian activity, including "Governors' Residences," substantial amount of Egyptian pottery and other material culture, and hieratic inscriptions often relating to taxation. It has been suggested that this represents a last Egyptian attempt to hold on to territories in Canaan, as a response to the changes - and new identity groups - appearing in the LBA/Iron Age transition.

Late Bronze Age Material Culture

A fascinating and oft-noted aspect of the LBA in Palestine is the dialectic between the material characteristics of this period - that of a period with evidence of connectivity and prosperity, but at the same time decline and abandonment. On the one hand, the LBA is an international period with extensive evidence of international \rightarrow trade (including in exotica) and diplomatic relations, urban \rightarrow sanctuaries, \rightarrow palaces, and \rightarrow tombs with rich remains. Opposing this is the evidence such as the lack of \rightarrow fortifications (perhaps due to Egyptian pressure), public architecture, substantial shifts in settlement patterns and a decline of population, a technological decline in \rightarrow pottery production, and the overall trend in the settlement pattern to fewer sites.

A major reason for these dichotomies could be the over-exploitation of Palestine by the Egyptian New Kingdom Empire, which nevertheless enabled a small elite to have access to the international connectivity of this period. Perhaps the elites, at a limited amount of sites, practiced a conspicuous consumption of elite and exotic goods to legitimize their social standing – particularly in light of the Egyptian domination existing throughout this period. The social need to do this – and the burden this placed on the non-elite parts of society –, may have caused the decline in other aspects of material life – and perhaps – a trend towards nomadization of settled populations. Society in Palestine was comprised of elites, sub-elites, and nonelites in urban and rural sites, along with various marginal groups, often of nomadic nature, in peripheral regions. Thus, a complex socio-economic structure, with various urban, rural, and nomadic elements, contributed to the decline.

Pottery goes through a major change in the LBA, in what appears to be a substantial technological decline. As opposed to the high quality wheel made wares of the MBA, in the LBA, there is much less use of the wheel and more handmade vessel types. In addition, in the local pottery there is a rather limited set of vessel types. Provenience studies of LBA pottery shows that much of the daily, plain pottery was produced in small-scale local workshops, quite different from the centralized pottery production of the MBA. Interestingly, despite the localized production, there is a surprising homogeneity in the shapes and decoration in the local LBA pottery, perhaps indicating shared values and symbolism in LBA Canaan.

Imported pottery (from Egypt, Crete, Cyprus) embodied an important facet of LBA material culture, the international connectivity of this period, as well as the social dichotomies noted above. While representing only a small overall percentage of the pottery from this period, examples are found in just about any site (settlements or tombs) throughout LBA Palestine.

Various crafts and technologies are known in the LBA. Bronze remains the most common metal in use, with Cyprus being the major source of copper throughout most of the period. The local Palestinian copper sources in the Arabah were not utilized during most of the LBA, save for the 13th cent., when the Egyptians mined copper there (\rightarrow mining). Tin, the other major component of bronze, was imported from far away, with isotope analyses indicating possible sources as far as Cornwall in the west and Afghanistan in the east. Well-made metal and \rightarrow ivory prestige objects found in temple and elite contexts were part of the "international style" of this period and the lifestyle of the elites. \rightarrow Seals include Egyptian made and locally produced scarabs of various types, along with cylinder seals of either local or imported types. Among the latter, Mitannian style cylinder seals from Mesopotamia are quite common.

Egyptian hieroglyphic writing (both formal and hieratic) is seen at various sites. For the most part, they represent writing of Egyptian scribes stationed in Palestine, but most probably, there were also local scribes with knowledge of Egyptian writing. In addition, there is extensive evidence of scribes writing in Akkadian, particularly as reflected in the mid-14th cent. Akkadian Tell el-Amarna letters, in which kings/mayors of sites in Canaan, wrote to the king of Egypt (cf. the Tell el-Amarna \Rightarrow archive). Two types of Levantine alphabetic writing systems are known: The archaic Canaanite alphabetic writing (from the MBA) continues to be used, and three examples of the Ugaritic cuneiform alphabet (see below, section III on epigraphy) have been found at sites in LBA Palestine.

The few domestic \Rightarrow houses and \Rightarrow palaces in LBA Palestine are usually the "courtyard type" (e.g., Hazor). LBA temples can be divided into several types: 1) So-called "Syrian" temples, monumental symmetrical structures, that continue traditions seen already in the MBA. 2) Temples with a raised cella ("holy of holies"), perhaps reflecting Egyptian influences. 3) Irregular temples which have indirect entrances and a symmetric plans. \Rightarrow Cultic equipment is diverse, among which *massebot*, ceramic stands and chalices, metal and ceramic \Rightarrow idols of gods and goddesses, and \Rightarrow votives, objects of various materials, often imported from afar, are very common.

A diverse set of burial customs are known in the LBA, with both temporal and regional differentiations in types and popularity, perhaps reflecting various cultural and identity influences. Extra-mural cave burials of various types, with multiple interments, are quite frequent in the LBA, but mostly in the hill regions, seen by some to reflect the customs of the regions further away from Egyptian control and presence. Some of these burials show continuity between the MBA and LBA or between the LBA and early Iron Age. Pit burials, most often with a single interment, but usually grouped together in formal cemeteries, are also common in the LBA. These burials appear primarily in the coastal and inland valley areas, areas with a more emphatic Egyptian presence, reflecting the appropriation of Egyptian mortuary worldviews by local populations. Several other types of burials can be noted, such as: intra-mural, stone built burials placed under structures in contemporaneous use, at times found in association with palaces; pithos burials, burials in clay coffins.

Hazor remains the largest and most impressive site in Palestine, continuing its role in the MBA and its commonality with Syro-Mesopotamian culture. The lofty political status of Hazor is evidenced in the Tell el-Amarna texts, where only the king of Hazor is referred to using the Akkadian term for king – *šarru* – while other rulers in Palestine are termed mayors. The archaeological remains at Hazor reflect a similar picture. Several temples in the upper and lower city can be noted. Many of these temples are built with unique, monumental architectural elements, noteworthy among them being the basalt "orthostats" that line the temple walls, at time in the forms of lions, an architectural embellishment with Syrian and Hittite connections. Large remains of an apparent palace in the upper city, several \rightarrow gates, and other public and private constructions can be added to this. In addition, evidence of cuneiform and Egyptian texts and objects, all indicate the close and intense involvement that Hazor had in LBA international connectivity. Finally, an interesting and highly debated aspect is the final destruction of Hazor. The destruction occurs in the mid-13th cent., much earlier than other destructions and abandonments at the end of the LBA (see below). Various suggestions have been raised to identify the agents of this destruction, whether local (an internal revolt), or external (Egyptians? Israelites? Sea Peoples?), and this appears to still be an open question. Other important sites of the LBA are Beth-Shean (turning during the 13th and early 12th cent. into a regional Egyptian center), Megiddo (continuing as a Canaanite city state until the Iron Age I, sometime in the late 11th cent.), and Lachish (during the LBA/ Iron Age I transition, in the early 20th Dyn., under direct Egyptian control).

Late Bronze/Iron Age Transition

Starting from the mid/late 13th cent. B.C.E., and well into the mid/late 12th cent., the eastern Mediterranean in general, and the Levant in particular, witnessed major changes in the social, political, and economic makeup, with many of the basic building blocks of the LBA world order disappearing. The Hittite Empire collapses, the Egyptian Empire loses its control in Canaan by the midto-late 12th cent., the Mycenaean palace polities break down, the volume of international trade is significantly reduced, many of the Canaanite cities are abandoned or destroyed, and new cultural and ethnic groups appear throughout the region. This includes the so-called Sea Peoples, the Israelites, the Arameans, and various other groups. While during the LBA there are diverse written sources from throughout the ANE, from the early 12th cent. onwards, until well into the late 11th and early 10th cent., there are few contemporaneous written sources relating to the historical situation in the Southern Levant. Due to this, this period is very much a "Dark Age." The Hebrew Bible, while seemingly relating to this period, is really of tangential utility as a historical source when dealing with this period, as the various narratives regarding the formation of Israel and related issues appear to be based on later understandings, and constructed memories. As opposed to earlier views that claimed that the cities of LBA Canaan were destroyed or abandoned around 1200 B.C.E., they in fact go through a much more extended and complex process. While some LBA cities are destroyed during the 13th cent., others are destroyed sometime in the 12th cent., or at the very end of the 11th cent. Also the Egyptian presence varies regionally. No less importantly, there are distinct cultural continuities between the LBA and Iron Age, along with hints to the societal changes that are often connected to the appearance of the various cultural groups of the early Iron Age (e.g., Israelites, Philistines), which seem to begin already in the late 13th cent. Thus, this transition period cannot be seen through the lens of monocausal processes, but rather a matrix of varied processes and influences, environmental (climate changes) and cultural, that brought about slow, but very substantial changes in the next period, the Iron Age.

3.7. Iron Age I (1130-975/925 B.C.E.)

The Iron Age brought about a drastic turn from the LBA world order, with regional territorial and/or ethnic kingdoms in the Levant in general and Palestine in particular, with identity groups that were partly new to the region, and until later phases of the Iron Age, were not under the domination of larger imperial powers.

The fragmented identity groups of the Iron Age begin to appear in Iron Age I. One must be aware that these various identity groups (Israelites, Judeans, Philistines, etc.) may represent, more than anything else, later ideological fabrications, only partially, if at all, representing the actual identity groups, and their shifting character, that existed during Iron Age I.

The Israelites and the Central Hills/Upper Galilee

For many years, research on the appearance of the Israelites was divided into several distinct schools of thought: 1) that archaeological evidence of the Israelite conquest could be found (e.g., Albright and Yadin); 2) a process of gradual settlement by peoples coming from outside of Canaan (e.g., Alt and Aharoni); and 3) those who believed that the appearance of the early Israelites should be explained primarily as an internal phenomenon, mostly made up of peoples originating in Canaan, who during the early Iron Age realigned their identity (e.g., Mendenhall and Gottwald).

Recent research has negated the "conquest view" because there is no evidence of large scale

destructions at sites that are mentioned in the biblical texts regarding the supposed conquest, and for the most part, there is a lot of similarity between the material culture of the new rural settlements in the central hills and the previous Canaanite culture. And beyond this, there is virtually no evidence of substantial related changes – and the appearance of cultural markers that could be identified as "Israelite" in other regions of Palestine, particularly on the coast and in the valley regions.

The dominant view nowadays is that the early Israelites who gradually appeared in peripheral regions in the central hills and Upper Galilee from the late 13th cent. and onwards, were comprised of a substantial amount of local Canaanite elements (most of whom were rural and nomadic elements who previously were in the central hills region), some people deriving from the lowlands Canaanite urban matrix, along with some groups who may have entered the region in a gradual manner, perhaps from areas to the east and northeast of Canaan (seen in the early Iron Age sites in Eastern Samaria). In other words, it appears that all three processes mentioned above, and others, occurred at varying degrees (even if "conquest" was minimal), in this time of change.

During the early Iron Age (perhaps even starting in the late 13th cent.), there is substantial archaeological evidence of the appearance of many new sites in the central hills region (several hundred according to surveys), in particular in the region between Jerusalem in the south and the Jezreel Valley in the north. Additional sites are known on the western foothills of Samaria, in the hills in the eastern fringes of Samaria, and in the Northern Galilee. Very few of these sites are found in the region of Judah, from around Jerusalem and southwards. Further south, in the Northeastern Negev, in the Beer-Sheba and Arad valleys, several sites were founded in Iron Age I.

Most of these "Israelite settlement" sites are built at new locations, previously unsettled, but in some cases they are built on sites that were occupied in earlier periods. Most of these sites can be characterized as small, enclosed \rightarrow villages with very simple, mainly domestic, architecture, in some cases with structures seeming to be early appearances of the common "four-room house" (\rightarrow house 2.3.). The finds at these sites are primarily utilitarian pottery (storage jars [such as the well-known "Collared-Rim Jars", \rightarrow pottery 4.2.] and cooking vessels), with few prestige and/ or imported items.

Several small sized cultic sites from this period have been identified. At Shiloh, a site which appears to have a cultic function in the MBA and LBA as well, evidence of apparent mid/late Iron Age I cultic activity was found, but its character is not clear. On the northeastern side of Mt. Ebal, just to the north of Shechem/Nablus, there is an early Iron Age cultic enclosure with a large structure (possibly an altar) within (as well as other smaller structures) dating to the late 13th and early 12th cent. A small-scale cultic site was found in north-eastern Samaria, at the so-called "Bull Site." These three sites are most likely representative of the fragmented social groups in central hills during Iron Age I, with localized cultic centers and most probably complex kinship interrelations.

Even if there is much continuity and similarity with cultures in LBA Canaan (pottery types, ritual objects, subsistence patterns), the overall material culture assemblage seen in these "settlement sites" in the hill country indicates the formation of new cultural identities in rather defined geographic zones. No less significant is that many aspects in the early Iron Age "Israelite" sites do continue into Iron Ages II-III Israelite and Judean cultures. This includes: the so-called "four-room house" which becomes very common in Iron Age II Israel and Judah; and an apparent lack of consumption of pig - at least in Judah, but not necessarily in Israel (but it should be stressed that both aspects cannot be used, per se, as a sine qua non identification of an Israelite/Judean site).

Very few burials dating to Iron Age I have been found in the regions associated with the Israelite culture in the central hills and the Galilee. Perhaps there was a change in burial customs – to methods which leave less archaeological remains – reflecting ideological changes between the LBA and Iron Age, in the populations in these regions, including, perhaps, changes in kinship relations and structures.

The processes that occurred in the central hills and Galilee regions during the Iron Age point to a complex interplay of local and non-local groups resulting in the formation of new identity groups during the Iron Age I period. Nevertheless, during the transition between Iron Ages I and II (somewhere in the 10th cent.), many of the peoples in the various regions noted above, coalesced into larger groups that served the basis for the peoples, ideologies, and group identities of the Kingdoms of Israel and Judah (see below).

Philistines and Sea Peoples

and the Southern Coastal Plain

During the LBA/Iron Age transition, there is substantial evidence of movements of peoples, originating from diverse regions in the Eastern, Central, and Northern Mediterranean, who reach the Southern Levant. Some of these are termed as the "Sea Peoples." The Philistines, a sub-group of the Sea Peoples, were one of the dominant cultural groups in Palestine during Iron Age I and were located in the southern coastal plain of modern day Israel/Palestine, more or less between the Yarkon River in the north and Gaza in the south, and from the Mediterranean Sea in the west to the Shephelah (Judean Foothills) in the east. The archaeological evidence of the early Iron Age Philistine culture is extensive (see, e.g., Ashdod, Ashkelon, Tel Miqne/Ekron, Tell es-Safi/Gath, Tel Qasile). The Philistine material culture includes an impressive pottery tradition, including unique decorated vessels, cultic and other objects, a very unique diet (eating pigs and dogs), and differences in \rightarrow food preparation (appearance of \rightarrow ovens and hearths), new agronomic traditions, specific cult practices, and many other aspects. Current research suggests that the Philistine culture of the early Iron Age does not derive from one non-local region, but rather consists of various groups of diverse non-local origins. These groups were of varied socio-economic character, and may have included groups who were originally of pirate-like nature. These non-locals settled side-by-side with Canaanites who continued living in these sites. Together, they formed what has been termed a "transcultural" or "entangled" culture.

The Iron Age I socio-economic and political structure of the Philistines appears much more developed than that of the Iron Age I highland settlements. The Philistine culture was an urbanoriented, relatively complex culture; the contemporaneous cultures in the highlands to the east were much less hierarchical, complex, and technologically advanced. Based on the archaeological remains it seems very likely that the Philistines were socially, economically, and perhaps militarily, dominant throughout the Iron Age I (and perhaps well into Iron Age IIA as well). During the late Iron Age I and the transition to Iron Age II, the Philistine culture becomes more and more similar to the surrounding cultures, but still retains - in fact until the end of the Iron Age unique identifying material traits. The settlement pattern in early Iron Age Philistia is quite different from that of the previous period. The urban sites in Iron Age I Philistia, built on previously settled LBA sites, show fortifications, temples, and other public buildings, as well as domestic structures exhibiting combinations between foreign and local building traditions, daily life, and other aspects. The pottery of Iron Age I Philistia is considered among the most characteristic aspects of the Philistine culture. During the early Iron Age I, with the appearance of various facets of the early Philistine culture, a distinct pottery group appears, which has been classified as a locally made version of the Late Helladic IIIC pottery. This well-made, monochrome decorated pottery, in shapes deriving from the Aegean cultures, which is called Myc IIIC, Monochrome or Philistine 1, represents the initial stage of the Philistine culture. During the late 12th and 11th cent., the Philistine pottery goes through further development, changing to bichrome or Philistine 2, and later the poorly executed monochrome Philistine 3. In the late Iron Age I/early Iron Age IIA, a new group of decorated pottery appears, the Late Philistine Decorated Ware, with white and black decorations on red burnished vessels, seemingly a combination of the original Philistine decorative traditions, mixed in with Phoenician inspired shapes and finish, common in this period and also seen in other regions in Palestine. In addition, genetic studies have shown that pigs of Southeastern European origin were brought to the region in the early Iron Age, most probably by foreign groups who were part of the Philistines.

A few formal cemeteries have been located at sites in Philistia (Tell es-Safi/Gath, Ashkelon, Azor, Tel 'Erani). The burial types include multigenerational cave burials, in natural or manmade cavities, burial in pithoi, cremation, and pit burials with or without built structures. While in the past it was assumed that the "anthropoid" burial coffins found at various sites in Palestine are associated with the Philistines, this appears to be related to the Egyptian presence in Palestine in the LBA/Iron Age I transition. Recent bioarchaeological study of human remains from these Iron Age I cemeteries supports views that see a complex makeup of the Philistine population.

Phoenicians and Canaanites

in the Northern Coast and Valleys

The Phoenicians are the continuation of the LBA Canaanite culture and population along the coastal regions of the central and Northern Levant, from the Carmel coast in Israel until the southern part of the Syrian coast. While many sites were abandoned or destroyed at the end of the LBA or the beginning of Iron Age I, some sites show continuity between the LBA and Iron Age I, with the "Canaanite" traditions continuing (Megiddo, Beth-Shean, and Tel Rehov). In the second stage of the Iron Age I, sites on the northern coast show intense commercial connections with Cyprus and Egypt, and some connections with even further locations, such as silver from the west and ceramics from the Aegean. This indicates some continuity of LBA trade patterns, but more so points to the beginning of the Phoenician \rightarrow trade networks, well-known in Iron Age II.

Arameans

Early evidence of the Arameans in Northern Syria are documented in the Assyrian texts from the 11th cent. and onwards. Archaeological finds from several sites in the area of present-day northeastern Israel, southeastern Lebanon, and Southern Syria indicate that already in Iron Age I, groups that may have later identified with the various Aramean groups in this region during Iron Ages II-III (such as the Geshurites), were likely forming in this region. Several of these sites show well-organized \rightarrow villages, while at late Iron Age I Tel Hadar, a well-built \rightarrow fortification, and a large grain storage facility were found, perhaps indicating this site served as a center of an early Aramean polity in this region. Whether one can identify the occupants of these sites specifically as "Arameans" at this stage is questionable and one should take into account the possibility that they represent other local groups in various stages of societal development during this formative stage in Canaan.

Transjordanian Cultures

The Iron Age I finds from Transjordan represent the early stages of the formation of the cultures and polities known in the region during Iron Ages II-III - for instance, Ammon, Moab, and Edom. The early Iron Age is evidenced throughout Transjordan, but it appears to be quite different from the areas to the west of the Jordan (e.g., less Philistine but more Aramean influences; more evidence of \rightarrow tombs, little evidence of literacy). During the early Iron Age, sites in the Eastern Jordan Valley seem to be more connected to the west. In central Jordan, there is evidence of several fortified sites during the early Iron Age. In semi-arid regions of central Jordan, in Moab, small to medium sized village sites, some with rudimentary fortifications, appear during this period. In Southern Jordan, in the area later defined as Edom, there is evidence of nomadic groups (e.g., the cemetery near Feinan), most likely evidence of the Shasu nomads mentioned in Egyptian sources, who were probably involved in the \rightarrow mining activities during Iron Age I (Feinan and Timna), and in asserting control over the trade routes (\rightarrow map Trade#1) that traverse the Arabah Valley. In fact, these may be central reasons for the Edomite ethnogenesis at this time.

3.8. Iron Age II (ca. 975/925-600/586 B.C.E.)

Four sources of information can be used for reconstructing the history of Palestine in Iron Age II: the archaeological finds, the Hebrew Bible, various Ancient Near Eastern texts (Assyrian, Babylonian, Egyptian, Aramaic, etc.), and inscriptions found in Palestine. The archaeological finds make up the primary source for the cultural and historical reconstruction of this period due to the relative lack of inscriptions and the debated historicity of the relevant biblical texts. The latter went through a long and multifaceted process of formation, redaction, and editing, and thus, must be used extremely judiciously when attempting to correlate with the archaeological remains.

The Iron Age II in Palestine, while representing complex and diverse processes, can be generally summarized as a period in which at first, local, regional polities (of various types and scale) are formed, based on real or constructed group identities, which develop within the context of the broader socio-economic processes occurring in the Iron Age Eastern Mediterranean region. Later in the Iron Age, the influence and presence of the Assyrian Empire becomes dominant, with the various local polities slowly swallowed by, or under the shadow of, the Assyrian conquests and domination. This imperial domination continues until the end of the Iron Age, even if replaced briefly by the Egyptians and then finally by the Babylonians. The rich archaeological remains from Iron Age II Palestine, in conjunction with various written sources (including the Hebrew Bible) that relate to this period, enable a robust, if at times highly debated understanding of this period.

Early extrabiblical texts relating to this region – such as Pharaoh Shishak/Sheshonq's list, the Tel Dan Inscription, and the Mesha Stela – indicate the existence of the Judean and Israelite Kingdoms in the 10th–9th cent. In addition, from the late 9th cent. onward, Assyrian texts (e. g., Shalmaneser III's Black Obelisk) provide a good comparative background for the chronology and historical framework of these kingdoms and other polities in Palestine.

Iron Age IIA (Early 10th Cent.-830 B.C.E.)

Iron Age IIA is both a continuation of patterns and processes that commenced in Iron Age I, as well as various new characteristics, though the stages in these developments are not similar in all regions.

Along the Lebanese coast, from the early 10th cent. onward, the Phoenician culture develops impressively. Along the northern coast of Israel, similar developments can be seen, clearly a southern extension of the Phoenician core region. In the mid-9th cent., the port at Dor seems to have gone out of use, possibly as the site was taken over by the Israelite Kingdom, during the reign of King Ahab of the Omride Dynasty, reflecting a change in the political influences.

The Northern Jordan Valley sees important developments in settlement during the 10th and 9th cent. The cultic precinct and \rightarrow fortifications at Tel Dan are built and expanded during Iron Age IIA, most probably already in the 10th cent. and continuing to develop in the 9th cent. While the affiliation of this site during the 10th cent. is debated, it is clear that in the 9th cent. the site was controlled by the Israelite Kingdom until its destruction, apparently by Hazael of Aram (Tel Dan inscription). Likewise, the Iron Age IIA levels at Hazor are debated, although it appears that already in the 10th cent. there was substantial activity, continuing into the 9th cent. The fortifications at Hazor are of particular importance, with a six chamber \rightarrow gate and a casemate wall in the first stage, both of which were cancelled out in later when the fortifications expanded to include the entire upper tell, most likely during the Omride Dyn., in the mid-9th cent.

On the eastern side of the Sea of Galilee, evidence of large fortified sites with Aramean material culture indicates that this region was under Aramean control during Iron Age IIA, perhaps at first the Aramean Kingdom of Geshur, and later under Aram Damascus.

Further south in the Jordan and Jezreel Valleys, Iron Age IIA is well represented. During the mid-9th cent., many sites in the region and beyond show impressive development, indication of the Kingdom of Israel during the reign of Ahab, reflected as well in the biblical narratives and Ahab's role in the battle of Qarqar (853 B.C.E.) as depicted in the Kurkh stela of Shalmaneser III of Assyria.

Excavations at Tel Rehov revealed a thriving, though unfortified, 25 ha \rightarrow city, with a dense Iron Age IIA sequence, with three destruction layers dating between ca. 980 and 830 B.C.E., among which might be the Shishak (ca. 925 B.C.E.) and Hazael (ca. 830 B.C.E.) destructions. Noteworthy as well are the \rightarrow houses at Tel Rehov whose plans are different from the typical "four-room houses" at other sites in the region (and built with wood foundations, also an unusual characteristic for this period), a unique apiary, a small \rightarrow sanctuary, and the largest collection of inscriptions from any site in Iron Age IIA Palestine. It has been suggested that this site had a central role in the transportation of copper $(\rightarrow mining)$ from the Arabah, to Phoenicia and beyond.

In the Northern Central Hills, being the core region of the Kingdom of Israel, which appears in this period (most probably not earlier than the late 10th cent.), various sites are newly founded in this period. Some are built on earlier occupations such as Samaria, that was founded in the early 9th cent., as the royal capital, until its final destruction in 722 B.C.E. Gezer, located on the southwestern edge of the Samaria hills is extensively settled and fortified during the Iron Age IIA. The clear 10th cent. dating of the Gezer fortifications, perhaps reflects activities of the Judean Kingdom (Solomon?) or of the early Israelite Kingdom. During the 9th cent. Gezer was destroyed in the campaign of Hazael of Aram, ca. 830 B.C.E., as seen at Gath, Tell Zayit, and other sites.

In the southern central hills (Judah) there are fewer Iron Age IIA sites than in Samaria, continuing trends seen in Iron Age I. There is evidence of settlement activity in late Iron Age I and early Iron Age IIA Jerusalem. While a possible Iron Age IIA palace (on the summit of the "City of David") and fortifications (in the "Ophel") have been suggested, this is highly debated. Ceramic and stratigraphic remains from the "City of David" indicate that there was a settlement during early Iron Age IIA. During late Iron Age IIA, in the 9th cent., there is more evidence of the urban development of Jerusalem. This includes (re)building fortifications (including reuse of MBA fortifications) and expansion of the access to the Gihon spring. Among the finds are imported pottery from Philistia (and local imitations) and Mediterranean fish (\rightarrow fishing), and hundreds of Phoenician-style an-epigraphic bullae, all of which indicate that Jerusalem was involved in inter-regional trade at the time. This appears to indicate that during Iron Age IIA, Jerusalem was the center of a small polity, but not the capital of a large kingdom during the reign of Solomon, as portrayed in the Hebrew Bible. That there was some cultic diversity in Judah is indicated by the temple (in "Syrian temple" plan) excavated to the west of Jerusalem, at Mozah. Various locally made \rightarrow cultic equipment and \rightarrow votives or \rightarrow idols were found, and objects deriving from Philistia as well. Further to the south a small number of Iron Age IIA sites are known in the region (e.g., Hebron).

The Iron Age IIA settlement pattern in the Judean Shephelah is of much interest. During Iron Age I, there were a few sites in this region, which some have suggested to identify as Canaanite This pattern goes through a gradual change during Iron Age IIA. Early in the period (and perhaps even in late Iron Age I, ca. 1000 B.C.E.), the fortified sites of Khirbet Oeivafa and Khirbet er-Rai are constructed, the latter on the remains of an earlier Iron Age I site. The cultural affiliation of these sites, Judean, Canaanite, Philistine, or Israelite, has been discussed. While their affiliation with the early Kingdom of Judah should be seen as a possibility, it should be noted that the Iron Age IIA phases at both sites are short lived, probably destroyed by the neighboring Kingdom of

Gath, by far the largest polity in the region in late Iron Age I and early Iron Age IIA. Slightly later, during Iron Age IIA, other sites are newly settled. The dating and significance of sites in the Shephelah have been debated. Is there evidence of the expansion of Judah into the Shephelah at this time, or did this occur only in late Iron Age IIA and early Iron Age IIB (late 9th/early 8th cent.), after the destruction of Gath by Hazael (ca. 830 B.C.E.)? Further south, in the Northern Negev, changes are seen as well. While the Iron Age I sites in the Beer-Sheba and Arad Valleys are abandoned, several new sites appear. This includes the founding of the small village site at Tel Sheba, which towards the end of Iron Age IIA is apparently fortified. Similarly, early in Iron Age IIA a small village is founded at Arad, and later in the period the first of a series of fortresses (continuing into Iron Age II; see below) is founded. In the Negev Highlands more than 30 fortresses (of varying size and shape) were constructed, along with small rural sites of various kinds. A popular explanation of these sites are that they are evidence, during the mid-10th cent., of the United Monarchy's expansion into, and control of, this region. More so, the many sites in the region noted in the Shishak/Sheshonq's list, depicting a military campaign ca. 925 B.C.E., is to be seen as evidence of an attempt by the Egyptians to take over this region and the control of the trade routes - just after the division of the United Monarchy into two separate kingdoms. Radiometric dating of several of the fortress sites indicates that at least some of them date to after the Shishak raid. Furthermore, analyses of the ceramics from some of these sites (and in particular the handmade "Negebite ware"), indicate a close connection between these sites and the copper producing sites in the Arabah Valley, which were active at this time. Accordingly, the Negev Highland sites might reflect not the Judean, but the Edomite control of both the copper mining and related desert routes for its transportation, throughout the Iron Age IIA, part and parcel of the process of development, and amplification of Edomite socio-economic complexity and connectivity, during this period.

The settlement pattern of the central and southern coastal plain (Philistia) during Iron Age IIA develops as well. The city of Tell es-Safi/Gath reaches its maximum size (ca. 50 ha), most probably the largest and most powerful city state in Palestine in general. At the time, the site includes a fortified upper and lower city, with extensive remains of public and private architecture. Evidence of trade connections with various regions (including Phoenicia, Greece, and Cyprus) and copper from the Arabah, appear to indicate its supra-re-

gional role, both politically and economically. At the same time, Tel Migne-Ekron, the Philistine city just to the north of Gath becomes much smaller, perhaps under the influence of Gath. Along the coast, Ashdod is large and fortified in Iron Age IIA, and it appears that Ashkelon, while fortified, is less intensively settled during this period. In addition to the large cities, the Iron Age IIA rural sector in Philistia is active as well. While some of the rural sites of late Iron Age I are abandoned, quite a few rural sites are known from this period. Of particular interest is the cultic repository found at Yavneh, evidence of a yet undiscovered sanctuary dating to early Iron Age IIA and a similarly dated rural temple at Nahal Patish in the northeastern Negev.

Iron Age IIA develops differently in the various regions in Transjordan. In the northernmost region, the Gilead, an independent polity did not form during the Iron Age. Rather, throughout Iron Age II, starting from the mid/late Iron Age IIA, the region seems to have changed hands several times, between the Israelites and the Arameans.

Further south, in the region of the Ammonite Kingdom, more extensive evidence exists, both in the Northern Jordan Valley and the highlands. The citadel of Amman may have been fortified already in the 10th cent., as well as minimal evidence from Tall Jawa and Tell el-^CUmeiri, primarily dating to the 9th cent. Tombs and the Amman Citadel Inscription (Iron Age IIA or early Iron Age IIB), in which Milkom is mentioned, may be seen as additional evidence of the rise of the Ammonite polity.

The adjacent region of Moab also witnesses in Iron Age IIA the emergence of the Moabite polity. Several sites in this region are founded or continued during Iron Age IIA, particularly in its second half (9th cent.). At Khirbet 'Atarus, biblical Ataroth, evidence of a late Iron Age I/early Iron Age IIA site, with a temple, was discovered. This level was destroyed in the mid/late 9th cent., and the site and temple were rebuilt. These two phases may possibly reflect events mentioned in the Mesha Inscription in which the king of Moab claims to have captured and destroyed the Israelite city of Ataroth and its temple (ca. 850-830 B.C.E.), a supposition strengthened by the recently published inscribed altar from the 'Atarus temple. Evidence of the second half of Iron Age IIA was found as well at Dhiban, capital of the Moabite Kingdom, where the monumental Mesha Inscription was discovered. This inscription along with other finds from Iron Age IIA sites in the region, as well as a few tombs dated to this stage, are indicative of the early stages of the development of the Moabite Kingdom.

ing Iron Age IIA. Excavations at Feinan and at Timna in the Arabah Valley, along with radiometric dating of the finds, have conclusively demonstrated that both sites were extensively used for copper extraction. A massive fortress at Khirbet en-Nahas in Feinan, next to copper processing areas, and a camp ("Slaves Hill") with evidence of imported objects, (even purple dyed) textiles (\Rightarrow clothes; \Rightarrow fabric and textiles) and foodstuffs at Timna, indicate that those involved in this copper production - most probably non-sedentary elements of the early Edomite polity - played a major role in Iron Age IIA trade and economy. Not only did they control the copper production, but the \rightarrow trade routes in the region and long-distance trade as well. Metal objects from Greece and Egypt, made from Arabah copper, are indicative of this. It appears that one of the objectives of Shishak's campaign ca. 925 B.C.E., and likewise of Hazael of Aram ca. 830 B.C.E., may have been to take control of the copper production and trade. We must conclude that the Edom polity seems to have commenced in the Arabah, and only later, in Iron Age IIB/C, settled at sites in the southern Transjordanian highlands.

Iron Age IIB (830–700/650 B.C.E.)

Aram Damascus retains its dominance in the region, up until the early 8th cent., but this soon changed with Adad-narari III's campaigns to Syria in 796 B.C.E. and the tribute received from various kings in the region, including Bar-Hadad, the son of Hazael, and Joash of Israel. But it is not until the military campaigns (from 734 B.C.E. onwards) of Tiglath-pilesar III, that the Assyrian involvement returns, and changes the region successively from north to south with a peak in the reign of Sargon II (722 B.C.E. destruction of Samaria) and Sennacherib (campaign to the Levant 701 B.C.E.). However, during this interim of ca. 60 years, the various kingdoms in Palestine thrived, including the reign of Jeroboam II of Israel and Amaziah of Judah. In the 9th/8th cent., the success of the Aramaic language and its alphabet script can be observed. This seems to be indebted to the political expansion of the Kingdom of Damascus and to the rise, administration, and finally the mass deportations by the Neo-Assyrian Empire. Aramaic subsequently became the lingua franca of the Neo-Assyrian, the Neo-Babylonian, and the Persian Empires (then as Achaemenid Official Aramaic).

Iron Age IIB is a well-known phase due to several issues. To start with, it is a period of relative prosperity, intensive settlement, and development of socio-economic complexity, which are reflected in the archaeological remains. From ca. 733 B.C.E. onward, there are many destructions at sites throughout the region that left well-preserved archaeological assemblages, which enable scholars to define the material culture of this period. For example, the destruction level of Lachish, Level III, representing Sennacherib's conquest of the site, serves as the *fossile directeur* of late 8th cent. material culture of Southern Palestine.

The Phoenician coast, while often mentioned in written sources, is insufficiently known archaeologically. Despite this, evidence of the 8th cent. is known at various sites, foremost at Tyros which was the dominant Phoenician city in this period as well. Further south, on the coast of the Western Galilee, sites as Akhziv, Tell Keisan, and Tell Abu Hawam, probably represent the regional dominance of Tyros during this period.

The Galilee, and the Northern and Central Jordan Valley are extensively settled during Iron Age IIB, undoubtedly reflecting the floruit of the Kingdom of Israel in the first half of the period. At Dan, apparently the northernmost city of the Kingdom of Israel, extensive fortifications and the expansion of the cultic precinct are seen. At Hazor, which probably served as the regional administrative city of the Israelite Kingdom, the upper city continues to be occupied and its fortifications, water system (\rightarrow water management/ works), and other elements bolstered and expanded. All of these sites witness major destructions, and often subsequent abandonment, in the campaign of Tiglath-pilesar III in 733 B.C.E.

In the Jezreel Valley, a similar pattern is seen. Megiddo is a major center of the Israelite Kingdom, heavily fortified, with public buildings, a complex water system, and other elements. According to some views, it is during the reign of Jeroboam II that Megiddo reaches its zenith in the Iron Age, manifested inter alia in two complexes of \rightarrow horse stables.

The core region of the Israelite Kingdom, the Northern Central Hills, represents a full spectrum of settlement hierarchy, from urban sites of various sizes and hundreds of rural sites of varying scales. The capital, Samaria, stands out as the primary city with an estimated size of ca. 50-60 ha, making it one of the largest sites in Iron Age Palestine. The acropolis was comprised of a fortified enclosure with various elaborate structures, poorly preserved due to later construction. Three large, well-built structures in the citadel are worth noting: 1) a poorly preserved but impressively built structure on the southern side of the citadel, most likely remains of the \rightarrow palace of the Israelite kings. 2) The "House of Ivories," on the northern side of the citadel, where a large collection (> 500 items) of well-made \rightarrow ivory inlays was found (though mainly in later contexts). 3) The "Ostraca House" on the southwestern side of the citadel, in which 100 sherds inscribed with ink inscriptions ("ostraca") were found. These ostraca, most probably dating to the reign of Jeroboam II, record shipments of fine wine (\rightarrow viticulture) and \rightarrow oil, sent from various locations that can be identified in the region around Samaria, to the palace. They reflect the political structure of the kingdom, and may very well be seen as evidence of the complex client-patron relationships between the king and various local elites living in surrounding regions. Recent reanalysis of the finds from the site appear to indicate that the city continued to exist after the Assyrian conquest in 722 B.C.E., serving as the capital of the Assyrian province Samaria.

The southern central hills, the core region of the Kingdom of Judah, was likewise intensively settled during Iron Age IIB. As opposed to the settlement pattern in the north, in the Kingdom of Judah, the distribution of various types of settlements was less even. At the top of settlement hierarchy was Jerusalem, which grew in the second half of the 8th cent. to around 50-60 ha, similar to the size of Samaria. But, there were fewer sites of medium to large size, both in Judah and in other regions under Judean control. By far, a much higher percentage of sites in Judah was of smaller scale, most of which were rural sites. Jerusalem during the 8th cent. expands way beyond earlier periods, to include, in addition to the Temple Mount and the City of David, extensive settlement on the "Western Hill," as well as extra-mural settlement to the north. The city was surrounded on all sides by cemeteries. In the latter part of the 8th cent., most likely in preparation for the Assyrian campaign in 701 B.C.E., the city's fortifications are substantially expanded northwards, and the city's water system substantially expanded with the carving out of "Hezekiah's Tunnel" (with an inscription hewn into the tunnel walls), which moved the waters of the Gihon Spring (on the eastern slopes of the City of David), underground, to within the fortifications of the city, to the west of the City of David (to the "Pool of Siloam," → water works 4.2.-4.3.). The preparations for the Assyrian campaign, prior to 701 B.C.E., are manifested in other aspects throughout Judah (e.g., fortifications). The *lmlk* jars (\rightarrow seal 4.5.) represent royal sanctioned provisions for the kingdom. The circumstances leading to the expansion of Jerusalem during the Iron Age IIB are explained by some as reflecting a slow and steady rise in the socio-economic complexity of Judah during this century, by others as a result of the fall of the Kingdom of Israel in 722 B.C.E. Just to the south of Jerusalem

the palace at Ramat Rahel may have been founded in the late 8th cent. (or in the early 7th cent.). Whether this palace was a Judean palace, or an Assyrian administrative center for tax collection is debated. Various other sites can be noted in the Judean Mountains. At Mozah, the sanctuary that was founded in Iron Age IIA continues to function throughout Iron Age IIB. In addition, the site becomes a redistribution site for agricultural products, with grain storage facilities and an apparent public building. The change in the function of the site, and its apparent transition into a royal administrative site associated with Jerusalem, may reflect a pattern of centralization. An assortment of rural sites is known in the Judean Hills, many of them located around Jerusalem. The latter represent the beginning of an agricultural settlement pattern that will intensify during Iron Age IIC. \rightarrow Tombs from this period, found throughout the Southern Judean Hills, are additional evidence of the settlement activities in this region.

During Iron Age IIB, most likely due to the destruction of Philistine Gath in late Iron Age IIA, the Judean Kingdom expands into the entire Shephelah, resulting in an increase of settlements. This includes enlargement of sites that were already Judean, sites that had not been settled previously, and numerous other sites in the region, of various sizes and classes - some of them fortified. Lachish III, the southern fossile directeur, is of particular importance for the study of the region. It is the second most important site in Iron Age IIB Judah, the administrative center of the southwest of the kingdom. It was heavily fortified, with fortifications and a massive city gate. In its center there was a large administrative fortress/palace surrounded by a fortified enclosure with storage rooms, possible stables, and the fortress/palace itself placed on a raised podium. The impressive archaeological remains of the battle over the city and its destruction in 701 B.C.E., along with Assyrian texts and the monumental carved reliefs $(\rightarrow$ sculpture) depicting the \rightarrow siege found in Sennacherib's palace in Nineveh, provide the general background for the end of the extensive settlement of this region by the Kingdom of Judah.

The Northern Negev sees a rise in settlement intensity during Iron Age IIB, representing the southern portion of the Judean Kingdom. The site of Tel Sheba most probably served as the administrative center of the Kingdom of Judah in this region. Several phases of late Iron Ages IIA and IIB were discovered at the site (Strata V–II), but it is Stratum II, the final Iron Age IIB phase of the city, destroyed in 701 B.C.E., that is of particular note, often referred to as the type site for understanding urban planning in Iron Age Judah. The site (ca. 1.2 ha) was enclosed by a casemate wall, with a massive \rightarrow gate with an external and internal gate. A peripheral road ran parallel to the city wall, with domestic structures of the "four-room house" type (\rightarrow house 2.3.) built in between (with the broad room at the back of the houses incorporated into the casemate wall). Various public buildings and constructions were incorporated into the Stratum II site. This includes an elaborately hewn water system (which collected water from flashfloods in the nearby wadi; \rightarrow water management; \rightarrow water works), storage buildings, and a large administrative structure ("governor's palace"). The possible evidence of a temple includes the scant remains of a dismantled building with deep foundations, and a dismantled stone horned \rightarrow altar, parts of which were reused in Stratum II structures. It has been suggested that these cultic remains may serve as evidence of the cultic reform of Hezekiah (2 Kgs 18:4; 2 Chr 31:1; 32:12), and the temple was dismantled, right before the final destruction of the site in 701 B.C.E. The finds from Tel Sheba (from Arabia, Mesopotamia, and Egypt) indicate that the site participated in international trade during this period. Of similar importance is the fortress at Arad. Built already during Iron Age IIA, it was thoroughly rebuilt in the 8th cent. The massive, solid fortification wall replaced the earlier casemate wall, a large water system was hewn in the bedrock in the center of the fortress. A temple was built in the northwestern corner of the fortress which consisted of a \rightarrow courtyard with a large altar, leading to the main broad room, with a small cella (holy of holies) accessed by three steps at the back wall of the main room. In the first stage of the temple, the cella has a \rightarrow standing stone at its back and two incense altars on the steps leading up to it (recent analyses show that cannabis was included in the incense \rightarrow drugs). The temple was used in two stages of Iron Age IIB. It was dismantled, perhaps also related to the cultic reform of Hezekiah. This level was destroyed in the late 8th cent., apparently during Sennacherib's campaign.

Further south, in the Negev Highlands and beyond, there was less activity than in Iron Age IIA (above) and in Iron Age IIC (below). A small number of desert fortresses were occupied, most probably guarding the trade routes in the region. In the Arabah, two large fortresses from Iron Age IIB can be noted, at 'Ein Hazeva, and at Tell el-Kheleifeh.

An additional noteworthy site in this region is Kuntillet 'Ajrud, situated in the Eastern Sinai, ca. 50 km south of Kadesh-Barnea. Here, on a small hill a fortified structure was found. In the entrance and adjacent rooms of the building, \rightarrow mural paintings and decorated vessels where found, which in addition to rich iconographic depictions, included texts, written mostly in Northern Israelite Hebrew and Phoenician. These inscriptions mention "YHWH of Teman," "YHWH of Samaria," and "Asherah." The building also contained storage vessels, a communal cooking area, and due to the arid conditions, a broad range of well-preserved organic remains (\rightarrow clothes, \rightarrow basketry, plants, \rightarrow spices). The pottery from the site is predominantly Israelite (very little Judean) and no local "Negebite" pottery was reported. Based on the finds and the radiometric dating, most date the site to the early 8th cent., connected to the Israelite Kingdom, serving as a caravanserai on the trade route traversing Eastern Sinai from north to south.

Following the destruction of Gath in late Iron Age IIA, the geopolitical situation in Philistia shifted. Tel Miqne-Ekron replaces Gath as the main inland Philistine city, while it appears that Ashdod, Ashkelon, and Gaza continue to flourish. The incorporation of Philistia within the Assyrian Empire, and the continuing pressure of the Assyrians in the direction of Egypt, play a major role in Philistia during Iron Age IIB.

Iron Age IIB is a period of uneven growth and settlement in Transjordan; some regions prospered and developed, others less. In Gilead, there are relatively few sites from this period, and apparently, after the Assyrian conquest in 732 B.C.E., the region is quite abandoned. In Ammon, numerous sites are known (the capital Amman, Tall Jawa, and Jalul). Tell Deir 'Alla is of particular interest in light of the so-called "Balaam Text," an ink inscription written on the wall plaster of an apparent cultic structure (found in fragments on the floor of the building). The fragmentary inscription (first half of the 8th cent.) is written in a dialect whose identity is debated (Aramaic? Ammonite? Gileadite?) and mentions Balaam, son of Beor, who is reminiscent of the prophet of the same name in Num 22-24. Another unique aspect of Ammonite material culture is a group of stone statues with an Egyptian-style "Atef" crown (→insignia), perhaps symbolizing Ammonite kings or deities (\rightarrow idol).

The remains from Ammon and Moab (capital Dhiban) seem to indicate that the settlement in this region developed throughout the 8th cent. While the region was conquered by the Assyrians in 732 B.C.E., and these two kingdoms became Assyrian vassals who had to pay tribute, by and large, the socio-economic picture did not change much.

In Edom, Iron Age IIB brings changes in settlement pattern, with the highlands of Edom settled substantially for the first time during the Iron Age. The capital at Buseira is settled and fortified at this time. While in the past, Iron Age IIB settlement in Edom was connected to a supposed Assyrian interest in the Feinan copper mines, recent excavations at Feinan have demonstrated that the mines were not active in the 8th cent. It would appear that other factors were behind this new settlement pattern, perhaps related to trade routes from Arabia.

Iron Age IIC (ca. 700/650-600/586 B.C.E.)

In this period the Assyrian imperial rule in the region was strongly felt. In regions that the Assyrians had annexed (e.g., Samaria, Phoenicia, and Philistia), various sites with Assyrian palaces and fortresses are found, with clear evidence of the presence of Assyrian officials and soldiers. In other regions, where local vassal kingdoms continued to exist (e.g., Judah, Ammon, Moab, and Edom), a strong Assyrian influence is seen, manifested in various aspects of the material culture (such as Assyrian and Assyrian-style pottery, dress codes [→clothes]) – and reflected in the textual sources as well.

In the 7th cent., the Judean Kingdom flourished, even if its expansion to the west had been curtailed by the Assyrians at the end of the 8th cent. Both in the heartland of Judah, in and around Jerusalem, in the eastern part of the Shephelah, and in the Northern Negev and the Judean Desert, extensive settlement activities can be seen. Largescale building in and around Jerusalem (including the palace at Ramat Rahel), along with that at many rural sites, are indicative of this prosperity, mirroring the Assyrian evidence that the Judean Kingdom and its king Manasseh were loyal Assyrian vassals. This evidence of a flourishing 7th cent. Judah fits in well with the commonly held view of this period, and in particular, the second half of this century, as a period of cultural "renaissance" - a time to which some scholars would date various biblical texts (in particular, the "Deuteronomistic texts"). Only towards the end of the 7th cent., when the Assyrian control of the Levant waned, and the Babylonians and Egyptians vied for control of this region, this period of growth and flourishing ended. What followed, was a time of political instability in the Judean Kingdom, up until the final destruction of Jerusalem, and the Judean Kingdom, in 586 B.C.E.

There is rather extensive evidence of writing and literacy in the Judean Kingdom in Iron Age IIC, with well-known examples such as the Arad letters (found in the fortress), the Lachish letters (found in the city gate, dated to right before the Babylonian destruction in 586 B.C.E.), and numerous inscribed bullae (\rightarrow seal). Most importantly, according to most scholars, the Hebrew language used in these texts is virtually identical to the "classical Biblical Hebrew" seen in those biblical texts that are dated to the late Iron Age – providing circumstantial evidence for their dating. Burial in Iron Age IIC is known from various regions. In Judah, the common burial, continuing from Iron Age IIB, is the cave burial with benches, multi-generational \rightarrow tombs that seem to imitate the form of the common "four-room house."

The region of Philistia played an important role during this period. On the one hand, it was jumping board for the repeated attempts by the Assyrians to invade Egypt, and numerous sites with evidence of the Assyrian army are seen, particularly in Southern Philistia and the Northwestern Negev. In addition, the Philistine cities, including Gaza, Ashkelon, and Ekron, flourished at the time. Ashkelon became a large international port, while Ekron became one of the largest producers of olive \rightarrow oil in the Eastern Mediterranean. At Ekron, of particular note is the large temple with its \rightarrow votives - and the building inscription of king Ikausu/Achish with a list of his ancestors, and a deity read by most as "Patgaia" - perhaps evidence that an Aegean originating goddess continued to be worshipped in Philistia until the end of the Iron Age. The fate of the Philistine cities was sealed in 604 B.C.E., and there is ample archaeological evidence of the campaign of Nebuchadnezzar of Babylon which destroyed the remaining Philistine cities (Ashkelon, Ashdod, Ekron, and Gaza), and exiled the surviving population to Babylonia.

3.9. Babylonian and Persian Periods (600/586–332 B.C.E.)

Babylonian Period

The Babylonian period is a poorly known and highly debated period, due to both a lack of certainty in the archaeological definition of the material culture of this short time span, and in light of few written sources. In Northern and Central Palestine, the Babylonians may have continued Assyrian imperial control, with possible evidence of this at Hazor and Samaria. In Judah, the picture is somewhat different. While most of the region of the former Kingdom was devastated in the Babylonian conquests at the end of Iron Age IIC, and most of the inhabitants were killed or exiled, in the area north of Jerusalem (Benjamin) there is evidence of continuity of settlement. In particular, Tell en-Nasbeh becomes the major site in the region. In addition, the palace at Ramat Rahel continues to serve as a center for imperial control. In Transjordan there is a serious lowering in the intensity of settlement in almost all regions, with few sites with a clear sequence from this period. The Babylonian policy in Palestine was quite different from that of the preceding Assyrian Empire. Save for minimal interest as a source of plunder, the scorched earth policy, particularly after rebellions, left Palestine in a state of degradation, and accordingly, with relatively few archaeological remains from this phase.

Persian Period

The beginning of the Persian period is marked by the conquest of Babylon by Cyrus the Great in 539 B.C.E. From this point, the Achaemenid Empire rules the Levant – as part of their much larger empire - which ends with the conquests of Alexander in 332 B.C.E. The effects on the material culture of Palestine did not appear at the beginning of the period, rather, they become more obvious after a few decades. In general, in the Persian period there is a rise in the intensity of the settlement in many regions, which is particularly dominant in light of the situation in the previous Babylonian period. While differentiation between the early and later Persian period is not always easy, it appears that more activity occurred in the region in the latter half, particularly in the 4th cent., when the Persians lost control of Egypt (in 399 B.C.E.), and Palestine became the southwestern border of the Persian Empire.

Palestine, which was within the Persian Satrapy of Eber Nari, was divided in regional provinces (Pahwa), ruled by a governor, including Yehud (Judah), Samarina (Samaria), Idumea (Southern Judah), and several others. These subdivisions, may not only have been bureaucratic, but might reflect the ethnic identity of the majority of the population in each area. Many regions of Palestine are densely settled during the period, although most of those that are archaeologically known are of non-urban character, even at sites which in previous periods had urban settlements. While Jerusalem itself is quite minimal in size, at nearby Ramat Rahel, an impressive palace, continuing the palaces of earlier periods was found, most likely the seat of the local governor for the Persian Empire. To the north of Judah, in Samaria, early evidence of the Samaritans is seen, including the early phase of the temple at Mt. Gerizim, and as seen in the cache of papyri from Wadi ed-Daliyeh in Southern Samaria. Throughout Palestine there are many small sites connected to the Persian control, including numerous forts and administrative structures. Farmsteads are known as well, perhaps reflecting elites controlling rural agricultural zones. Along the Phoenician and Philistine coast, various cities (Akko, Dor, Ashkelon, and Gaza) were settled and go through a revival during the Persian period.

In Transjordan, there appears to be some continuity between the Babylonian and Persian periods, and evidence of settlement in several regions.

Overall, the material culture of the Persian period is quite uniform in character. The local pottery is quite similar all over Palestine, and in the 5th and 4th cent. there is a lot of imported Cypriot and Greek pottery of various types. While few cities of the period have been excavated, evidence of well-built fortifications, city plans (some with grid [Hippodamian] plans), and impressive ashlar masonry is known. The typical house of this period is a courtyard structure, and the ubiquitous "fourroom house" of the Iron Age disappears. Sanctuaries and favissae are known at several sites, both within cities and on isolated mountain tops (Mizpe Yamim). Large, well-built structures that are found at various sites and at strategic locations are interpreted as fortresses or administrative structures. Coinage (\rightarrow finance) begins to substantially appear during this period, both imported coins from various Mediterranean regions, as well as local mints, such as in Yehud, Samaria, and the Gaza region. Clay and bronze figurines of various types (also of Egyptian deities) are quite common during this period $(\rightarrow idol)$ – save for in Yehud, the latter perhaps for religious reasons. In figurines, iconographic motifs (\rightarrow seal), and clothing (\rightarrow clothes), the Greek cultural influence is felt, something that will become more pronounced in the Hellenistic period. The tombs in the period are varied, whether in large cemeteries with single pit or cist burials and family cave burials. The archaeological evidence from Persian period Palestine shows a region on the periphery of the extensive Persian Empire, with intensive contacts with other regions in the Eastern Mediterranean, Egypt, and the west. The regional subdivision of Palestine during the period seemingly reflects ethnic and religious divisions, some of which continue in later periods as well.

3.10. Hellenistic Period (332-63 B.C.E.)

The Hellenistic period is divided by several historical events, which are not always easy to discern in the archaeological evidence. The period commences with the conquest of the ANE, including Palestine, by Alexander the Great (332 B.C.E.) and ends with the Roman conquest in 63 B.C.E. Following Alexander's death in 323 B.C.E., and two decades of conflict by his successors (the Diadochi wars), most of his empire was divided between Seleucus I and the Seleucid Empire that followed (based in Turkey and Syria), and Ptolemy I and the Ptolemaic Empire that followed (based in Egypt). These two kingdoms vied for control of Palestine, with the Ptolemies ruling Palestine during the 3rd cent., and the Seleucids during the 2nd cent. Towards the end of the 2nd cent. and the first half of the 1st cent., large parts of Palestine came under the rule of the local (non-Davidic) Hasmonean Dynasty.

To a large extent, the early Greek rule in Palestine continued that of the Persian Empire, and at most sites in Palestine continuity can be seen in the archaeological levels. During the 3rd cent., under Ptolemaic rule, Idumea and the coastal regions appear to have prospered. Most of the internal regions, including Judea, Samaria, and Transjordan, while settled, had few urban sites. Jerusalem was a small city, as was Samaria and Shechem, and though a Samaritan temple existed in Mount Gerizim, it was of small-scale.

While in many aspects there is much continuity during the Seleucid rule (2nd cent.), various sites seem to have gone through a process of development (Straton's Tower [later Caesarea]; Ashdod [Azotus], Mareshah). Jerusalem's fortifications are extended during this period, the temple of Mt. Gerizim becomes a religious center. Larger quantities of imported pottery (wine amphoras from Rhodes, imported Eastern Terra Sigillata fine ware) found in the region in the 3rd cent. point to international \rightarrow trade.

In 164 B.C.E., the Hasmoneans revolt against the Seleucids, starting a confrontation lasting some six decades, until the Hasmonean rule was fully established under Alexander Jannaeus in 103 B.C.E., who founded the impressive palaces at Jericho, and built, and in some cases expanded, a series of fortresses and fortifications, mainly along the eastern borders of Judea. Evidence of the development of Jerusalem at this time can be seen in the archaeological remains, both within the city and various impressive tombs surrounding the city (in the Kidron Valley next to Jerusalem, and the Tomb of Jason further to the west). During these decades, repeated military campaigns, as well as evidence

of various military related construction can be seen in the region. In general, this is a period in which an ongoing tension between local traditional lifestyles and the influence of Hellenistic civilization and the slow weakening of Seleucid rule is seen, under the shadow of growing Roman power in the Eastern Mediterranean. A case in point can be seen in various facets of Hasmonean culture. Hasmonean coinage, symbolizing their political independence (as with other Hellenistic polities), was unique in that it didn't depict human figures, adhering to Jewish religious norms. And while the Hasmoneans, particularly the elites, were very much connected to the opulence of the Hellenistic world and lifestyle, the symbolic ties to their past could be seen in their adoption (along with the Samaritans) of an archaic style script, reminiscent of the scripts of Iron Age Hebrew.

4. Bibliography

FAUST, A./KATZ, H., 2019, Archaeology of the Land of Israel: From the Neolithic to Alexander the Great (Hebr.), Raanana ♦ GREENBERG, R., 2019, The Archaeology of the Bronze Age Levant: From Urban Origins to the Demise of City-States, 3700-1000 BCE, Cambridge World Archaeology, Cambridge, U.K. ♦ MACDONALD, B./ADAMS, R./BIENKOWSKI, P. (eds.), 2001, The Archaeology of Jordan, Levantine Archaeology 1, Sheffield ♦ MAGNESS, J., 2012, The Archaeology of the Holy Land: From the Destruction of Solomon's Temple to the Muslim Conquest, Cambridge, U.K. ♦ MAZAR, A., 1990, Archaeology of the Land of the Bible: 10,000-586 B.C.E., ABRL, New York ♦ STEINER, M. L./KILLEBREW, A. E. (eds.), 2014, The Oxford Handbook of the Archaeology of the Levant c. 8000-332 BCE, Oxford Handbooks in Archaeology, Oxford § STERN, E., 2001, Archaeology of the Land of the Bible, vol. 2: The Assyrian, Babylonian, and Persian Periods (732-332 B.C.E.), ABRL, New York ♦ TAL, O., 2006, The Archaeology of Hellenistic Palestine: Between Tradition and Renewal (Hebr.), Jerusalem ♦ YASUR-LANDAU, A./CLINE, E. H./ROWAN, E. (eds.), 2018, The Social Archaeology of the Levant: From Prehistory to the Present, Cambridge.

Aren M. Maeir

III. Epigraphy

1. Introduction

Epigraphy is the study of ancient inscriptions and usually refers to words, symbols, or designs made, carved, engraved, or otherwise inscribed on some (usually non-porous) object, such as wood, metal, stone, or bone. In recent times, however, clay, papyrus, parchment, and other writing media have also been included among inscriptional materials. Paleography is a sub-field of epigraphy which intends to augment, refine, and revise script typologies. Its premise is that scripts develop through time and that this development can be discerned in an empirical fashion, described, and used as the basis for script typologies and dating. This chapter focuses upon the study of the inscriptions of ancient Israel and its environs and the scripts that appear in such inscriptions (cf. for LBA-Iron Age IIA inscriptions from the Southern Levant \rightarrow map Introduction #3, p.LV). The utilized scripts' principle (system of signifying; see below) and form, the \rightarrow writing materials, the languages, the typology of the texts, the determination of absolute chronology, the archaeological context, all play a role in epigraphy (on the epigraphic and paleographic methods see ROLLSTON 2010:4–7). The picture of the history of ancient Israel, drawn retrospectively by the Hebrew Bible, does not agree with the current results of the archaeology and epigraphy of Palestine. Thus, only the combination of biblical exegesis with the archaeology and epigraphy of Palestine may yield a more coherent and complete picture of the political and religious history of ancient Israel.

2. The Origins of Writing

Many early scripts began as pictography. Apart from the highly archaic hieroglyphs (used on monuments until the 3rd cent. B.C.E.), most early scripts simplified quickly to abstract sign forms of a linear script. Meanwhile, they branched out geographically and often diverged into a conservative lapidary "print"-script with unconnected letters and a more progressive cursive script. The letter form ranges from little works of art (archaic hieroglyphs), symmetrical constructions (Old South Arabic, classic Greek), more complicated cuneiform constructions (Sumerian, Akkadian, etc.; Ugaritic), simple compositions of round and straight lines (most scripts), to primitive scribbling. Originally all four possible directions of writing were used, but later on the scripts' directions were mostly right-left (in many Asian scripts and in Etruscian) or left-right (in Greek and Latin).

Throughout much of the 2nd mill. B.C.E. there was a Northwest Semitic script tradition ("early alphabetic") but it was not standardized. Until the 12th cent. B.C.E., the letters could rotate around their center or their axis, when writing directions changed. During the 2nd mill., several developments occurred: (1) The stance of the letters became more standardized; (2) the direction of writing was consistently sinistrograde; and, (3) the number of consonants was reduced to twentytwo. Because of these developments, the convention is to refer to this stage of the script as Phoenician rather than early alphabetic. However, these changes did not occur simultaneously, but all were completed by about the mid-11th cent. B.C.E. There are a number of Phoenician inscriptions from the Phoenician homeland that provide substantial data about the Phoenician script of the late 11th, 10th, and early 9th cent. (ROLLSTON 2010:19-35). In addition, there are a number of important Phoenician inscriptions that were produced outside of the borders of Phoenicia, for instance, in Syria or Israel (Kefar Veradim bowl, Gezer Calendar, Tell Zayit abecedary), during this early period as well. There is data to state that the Old Hebrew (or Moabite Hebrew) script became a distinct script during the 9th cent. B.C.E. (Mesha inscription). Among the most important of the distinctive features of the fledgling Old Hebrew script is the curvature of the terminal portions of the downstrokes of several letters (Kap, Mem, Nun; ROLLSTON 2010:42). In the 8th cent., the Aramaic script started to separate from the Phoenician script. There are several major features of the Aramaic script that distinguish it from the Phoenician script. For example, the heads of Bet, Dalet, and Resh had opened in the Aramaic script and these open-headed forms are regnant from the late 8th cent. onward.

Despite all those changes certain majuscules of the Latin script exist that reflect the remnants of the original picture 4,000 years later. These would include, for instance: A - a bull's head with



Introduction map #3: Distribution of early West Semitic alphabetic inscriptions.

horns (rotated 180°), C - a stick, H - a fence (rotated 90°), K – a hand with spread fingers, M – the water surface, N – a snake, O – an eye, Q – a loop, R - a head, T - a cross. Initially texts were written in a scriptio continua even disrespecting the ends of lines. Since the 10th cent. B.C.E., however, words could be separated by vertical lines or dots; since the 7th cent. B.C.E., they could be separated by spaces. From the 4th cent. B.C.E. on. certain Aramaic letters developed a special word internal form, which created final letters from the old letter forms. D and R also merged. Like other Aramaic alphabets (except the Samaritan Old Hebrew script), the "Hebrew square script" evolved from the imperial Aramaic script, in the 3rd cent. B.C.E. (about 100 years after the demise of Hebrew as a spoken language; ATTM:55-58; ATTME:34-36, 67-70), into which the Hebrew Bible was transcribed from Old Hebrew script into the Hebrew square script. The cursive form of the Hebrew square script was used until ca. 135 C.E. (YARDENI 2000). The Nabatean cursive continues in the Arabic script (GRUENDLER 1993), the Arsacid cursive in the middle Persian Pahlavi and Avesta scripts, the Syriac cursive in the Jacobite Serto (HEALEY 2000).

Numbers are mostly written out in literary texts; exceptions to this rule are the imperial Aramaic translations of the Ancient Persian, Elamite, Babylonian Behistun-inscription of Darius I (TADAE 3: fig. C.2; 5th cent. B.C.E.) and 4Q554 a new/ heavenly Jerusalem from Oumran (about Christ's birth). In contrast, numbers (in combination with \rightarrow scales, measures, or weights) had been in use in economical texts for a long time. In Ugaritic texts, a vertical wedge is used for "1" and "60," a "Winkelhaken" for "10," which are combined in various arrangements to create numbers. In Hebrew and Aramaic texts, Egyptian hieratic signs are used (HAE 2.2:48-51; ROSENTHAL 1964:pl. 5): A vertical stroke = "1,"four vertical strokes = "4," exceptionally, nine vertical strokes = "9," individual signs for "5," "10," "20" to "9,000" also exist. In Phoenician, horizontal dashes on top of or next to each other could be used for "10"; in the Samaria-ostraca a "t-like" sign was apparently used for "4." The so-called Arabic numerals are actually Indian. Measures and weights are often written in abbreviated form. In the 2nd cent. B.C.E., one began to use the letters in the order of the alphabet as numerals following the Greek archetype (still like this in Old Arabic; KAI 52-53; ATTM:329-330). Looking at this phenomenon from the other side, this suggests the calculation of a word's or name's code. The only biblical examples for this so-called "Gematria" are Gen 15: 2 Abraham's servant "Eliezer" = Gen 14:14 his "318" people and Rev 13:18 "Emperor Nero(n)" (= [[[[]]] קסר נרו[

3. Scripts

An appreciation of the original documents of the biblical environment first presupposes knowledge of the scripts used within those documents. If the common sense is indicated by pictures or signs alone, without being tied to a certain wording (e.g., traffic signs), it is not yet considered as script. Script only exists where non-spoken instruments (i. e., signs that do not equal, clearly on their face, whole concepts) mark units of speech sound and, therefore, texts can be rendered graphically with such instruments. For each specific country, the creation of script is the step from prehistory to history. Basically, paleography (the study of ancient writing systems and the deciphering and dating of ancient manuscripts) distinguishes between four different types of scripts. A) Word scripts, that is, independent, original creations with many one-consonant words of their own language, as necessary basic units that are agglutinative (have morphological affixes that may be attached to a base word). These include: Sumerian cuneiform script since ca. 3200 B.C.E. and, apparently, not fully independent from it; Egyptian hieroglyphs since ca. 2700 B.C.E., which contains hundreds of word signs, syllable signs, and word class signs; and the Cretan picture and Linear A scripts with at least 100 signs. B) Syllabic scripts, that is, dependent, later creations with many one-consonant words of a foreign donor language as basic syllables. These include the Akkadian cuneiform script, which is still more complete than any nonpointed Semitic alphabet (meaning a Semitic language alphabet with only consonants and no vowels; see C below). Without the Akkadian cuneiform script many important facts about the Canaanite and Aramaic of the 3rd and 2nd mill. B.C.E. would still remain unknown. The syllabic scripts also include Luwian picture script and Cretan Linear B script. C) Consonantal scripts, that is, syllables consisting of the first consonant and a following short or long vowel (basically any syllables sounding roughly alike) are built acrophonically (which is the use of a symbol to represent phonetically the initial sound of the sound object) using the 29 multi-consonant Canaanite letter names. This was a new concept because no acronyms existed in the inflected Semitic languages for objects easily representable by other systems. Consonant scripts include the various Semitic alphabets. D) Sound scripts, that is, all consonants and vowels are recognized as basic elements of the language and,

therefore, each is written with a single letter or sign: the Greek alphabet and, under its influence since the 5th cent. C. E., the Hebrew, Aramaic, and Arabic sacred texts, which were subsequently vocalized by pointing. Actually, this category includes any script dependent on or arising from the Greek script, particularly the Latin script.

Isolated word scripts that are without syllable scripts derived from them, or that lack comprehensible parallel texts, cannot be deciphered (e.g., Proto-Elamite, Proto-Byblic, and other scripts of the 3rd to 2nd mill. B.C.E.). A script, therefore, is significantly improved, only if it is taken over and adapted by a different speech community, which is not biased by tradition and familiarization with the original script and, consequently does not dread radical interventions. For someone phonetically untrained, it is impossible to dissect a syllable into individual sounds, as modern experiments have shown (SCHMITT 1951; 1952). The Akkadian cuneiform script, whose sign inventory had been significantly reduced to a smaller number of signs of the types Consonant-Vowel and Vowel-Consonant by about 1900 B.C.E. through the Amorite (Canaanite) Hammurabi (some consonants, thereby, were not distinguished as in non-pointed Aramaic or Arabic) and was the most complete of all scripts until 850 B.C.E., when Greek unintentionally discovered the vowels as individual sounds while trying to read Phoenician guttural letters like 'Alp or He (which the Greek language lacked), reading them, therefore, as /a/ or /e/. The same thing had already happened about 1400 B.C.E. involving the Hurrians of Ugarit and the Ugaritic letter $/^{\circ}/, ^{\circ}alpu =$ ^a/i/u. They dissected the Ugaritic letter into the three syllables/signs a, I, u (Ugaritic: 'a, 'i, 'u). It seems, however, that the Hurrians did not notice that they had therewith isolated the vowels and had created freely usable vowel letters from syllables. Similar processes can also be observed at the transfer of the alphabet from the Phoenicians to the Arameans in the 11th cent. B.C.E., when similarly written forms with Waw were pronounced /w/ in Phoenician and /u/ in Aramaic, and forms with Yod were pronounced /y/ in Phoenician and /i/ in Aramaic (e.g., אבי Phoenician 'abiya, Aramaic 'abi "my father's"). This resulted for the Arameans (and through them also for their Canaanite and Arab followers) in a dual function of the socalled vowel letters Waw and Yod (and since the 9th cent. B.C.E. also He and 'Aleph) as (1) either short or long consonants (like it always had been for any consonant) or (2) as irregular writings for long medial and final vowels (in classic Syriac, classic Arabic, and Mandaic, where those writings were regular expressions). Therefore, those

letters are frequently written twice in early Jewish Aramaic when used as consonants. Since the 3rd cent. B.C.E., they could also represent short vowels. Before Greek or Latin influence, the writing of Bet and Waw was understood as a syllable; for instance, a Bet would indicate that the syllable ba/e/i/o/u had to be read as bo/u. Later (with Greek or Latin influence), it was understood as a phonetic transcription of equitable consonant and vowel letters. Only Phoenician, Old South Arabic, and Early North Arabic withstood the Aramaic influence and retained their consonant script. The number of ambivalent letters was even larger for the Arameans and their Canaanite (including Hebrew) and Arab heirs, because the Phoenicians had discarded seven of the original 29 Canaanite letters, which they did not need anymore through consonant assimilation. This ambivalence increased after the 1st cent. B.C.E. because of the dual pronunciation of the letters b, g, d, k, p, and t. Unfortunately, most Canaaneans and the Arabs still had need of those letters because of their unreduced inventory of consonant sounds. However, because only Non-Semites invented additional letters (usually attached to the end of the alphabet after the letter Taw - for instance, the Hurrians in Ugarit, or the Greeks), the Semites assigned multiple readings to individual letters, for instance, for Šin: /š/, /s/, or /t/ (following the Phoenician Canaanite sound shift). Due to those limitations in any Semitic alphabet, other texts are necessary to determine the pronunciation of the Semitic languages. Such texts would include cuneiform (e.g., the incantations from Uruk; 2nd cent. B.C.E.), Demotic (e.g., Papyrus Amherst 63; 4th cent. B.C.E.), Greek (e.g., the Secunda of Origen; 3rd cent. C. E.), or Latin writings of Semitic texts.

Because the inventor of the Semitic alphabet script (about 2000 B.C.E.) had only denoted consonants and did not perceive this as a limitation, he most likely did not know cuneiform script but, rather, was under the influence of a vowel-less script, which only expressed consonants (probably the Egyptian hieroglyphs which some of his letters seem to resemble). The sites where the earliest exemplars of alphabetic script have been discovered (Luxor, Sinai, Gezer; since the 19th cent.) and some of the letter names (Dag, Waw) suggest a Canaanite from the Palestinian-Egyptian border region as inventor. Due to its (at first) completely missing or (later) incomplete rendering of vowels, the alphabet was generally usable only within the same speech community, although it prevailed within the Egyptian sphere of influence, probably because of the straightforwardness of script and writing materials. In the 14th cent., this script reached Ugarit and, therefore, the Babylonian sphere of influence. Later Aramaic advanced in the direction opposite to Southern Palestinian, after it had been used for international correspondence from the 8th cent. B.C.E. on (ATTM:28; ATTM2:16; GZELLA 2015). It is uncertain, which of the two traditional letter orders (attested in cuneiform alphabet script since the 14th–13th cent.) is the original one: our Phoenician, Greek, Old Arabic order or the Egyptian South Arabic Ethiopian order, beginning with *hl\m*. The modern Arabic alphabet was subsequently arranged by a similar appearance of letters.

4. Writing Materials and Text Genres

Besides its storage (\rightarrow stock and storage) place (e.g., stable parts of buildings, caves, desert sand), the lifespan of documents depends primarily on the durability of the \rightarrow writing materials in use. The main writing materials were usually the cheapest ones available. The oldest transportable writing material that was widely used were tablets made of soft clay inscribed with texts in cuneiform script (4th mill. B.C.E. until the beginning of the 1st mill. C. E.) and the cuneiform alphabet (14th–10th cent. B.C.E.; a Ugaritic-Hurrite reproduction of the alphabet letters). Cuneiform documents were often additionally sealed and enclosed in an equally inscribed clay "envelope." The clay was hardened by drying or (even harder) by burning (either in a special \rightarrow oven or accidentally in a fire). Many such tablets, therefore, have been preserved until today. The clay bullae of the 1st mill. B.C.E. often only contained a \rightarrow seal impression and mostly outlived the documents made of wood, \rightarrow leather, or papyrus to which they were attached (PEDERSÉN 1998:248). Various other materials were inscribed in alphabet script with ink: the large Aramaic square ostraca like the Assur-letter (HUG 1993: 19–21; ca. 650 B.C.E.); smaller triangular or square ostraca - partly copies of attached leather or papyrus documents; glosses on Assyrian and Babylonian clay tablets (OELSNER 2006; 7th-4th cent. B.C.E.); inscribed pot sherds like the Hebrew petition of Yavneh-Yam (westnorthwest of Gezer; KAI 200; about 625 B.C.E.); the spirally inscribed East Aramaic magic bowls (MÜLLER-KESSLER 2005; NAVEH/SHAKED 1993; 4th-7th cent. C. E.); sometimes even interior walls like those South Canaanite Aramaic inscriptions on plaster in Sukkoth/ Tell Deir 'Alla (ATTM:14; ca. 800 B.C.E.; cf. the \rightarrow mural painting of a sphinx above the inscription, \rightarrow fig. Mural Painting#1:3, col.673). Texts meant for public display and eternity were engraved in stone; matters of a more private nature were often only carved primitively. Those texts were either written or rather engraved on natural rocks, which were at most smoothed out beforehand. These include, for instance, the only monumental Hebrew rock inscription (KAI 189) in the Siloam canal of Jerusalem (about 700 B.C.E.; \rightarrow water works 4.2.– 4.3.); the inscription from a \rightarrow tomb in Khirbet el-Kom including the formula of "blessing through YHWH and his Asherah" which is important for the study of religious history (JAROŠ 1982:32; DIET-RICH/LORETZ 1992; 8th cent.; three similar inscriptions can be found in Kuntillet 'Ajrud/Northeastern Sinai; AHITUV/ESHEL/MESHEL 2012; HAE 1:47-64); the oldest known alphabetical graffiti from Egypt (from 1900 B.C.E. on; ATTM2:44); and thousands of early North Arabic (MÜLLER 1982: 17-29) and Nabatean graffiti (6th cent. B.C.E.-3rd cent. C. E.), along the routes of the caravans) or ready-made stone pillars, boundary stones, statues, tablets, \rightarrow altars, coffins, ossuaries and commodities of basalt, granite, marble, limestone, or bricks. Inscriptions on basalt stelae are well known from the Moabite 34-line inscription of the king Mesha (about 830 B.C.E.) from Dibon, east of the Dead Sea (KAI 181); the much-discussed fragmentary Aramaic inscription from Dan/Hermon, which includes the house of "David" and does not record the short imperfect consecutivum (ATHAS 2003; 2006; ATTM2:15; ca. 800 B.C.E.); and the Aramaic royal inscriptions from Northern Syria (KAI 201-202, 216-221; 9th-8th cent. B.C.E.), including the treaties from Sefire (KAI 222-224; earlier than 740 B.C.E.). Stelae, however, were known prior to this: Sumerian royal inscriptions (3rd mill. B.C.E.); Phoenicia (KAI 1.4-7; Byblos, 10th cent. B.C.E.; about the same age as the limestone tablet of the Phoenician[!] Gezer \rightarrow Calendar [KAI 182; HAE 1:30–37, cf. an \rightarrow amulet from the 7th cent. B.C.E., KAI 27]); Northern Syria (in Aramaic and Ya'udic/Sam'alian language; 9th and 8th cent. B.C.E.; KAI 201-202, 214-221; Aramaic Assyrian: ABOU-ASSAF et al. 1982). Since ca. 300 C. E., floor mosaics in \rightarrow synagogues could contain texts with as many as 29 long lines (ATTM:378-382), which concerned mostly building history. Inscribed bronze objects are attested from 2000 B.C.E. (Proto-Byblic), such as Phoenician arrowand spearheads with their owners' names (KAI 20-22; 12th–11th cent. B.C.E.), bowls (Kefar Veradim, 10th cent. B.C.E.; ROLLSTON 2010:27-28; KAI 31; 8th cent. B.C.E.), and an Ammonite bottle (Au-FRECHT 1989:203-211; 7th cent. B.C.E.). Gold and silver as writing materials were first attested in Assyria. Besides the Phoenician gold medallion of the 8th cent. B.C.E. (KAI 73) and the two Hebrew silver amulets of the 5th cent. B.C.E. from Ketef Hinnom (BERLEJUNG 2008; 2011; cf. Num 6:23-26), many

Aramaic amulets of the 4th-7th cent. C.E. also exist (BERLEJUNG 2015). They are made primarily of silver, but also of copper, bronze, lead, or gold and generally found coiled up in a casing (ATTM: 336; ATTM2:311; ATTME:235ff; NAVEH/SHAKED 1993; Mandaic lead: ATTM:61, n. 1; ATTM2:38; like Neo-Assyrian, PEDERSÉN 1998:248). A unique artifact is the Hebrew account of hidden treasure, found on a 240×30 cm copper scroll from Oumran (ATTM2:290-299; BROOKE/DAVIES 2002; shortly before 70 C.E.). An Aramaic \rightarrow ivory tablet was found which was originally from Damascus (KAI 232; 9th cent. B.C.E.). A letter from Simon ben Kosiba to his lower-rank leaders was written on a wooden tablet (ATTM2:284; 134/135 C.E.). Folding writing tablets made of wood or ivory and covered with wax were used in Assyria and Sam'al in the 2nd to 1st mill. B.C.E. (PEDERSÉN 1998:248, 250), and are similar to the hinged writing boards found in the Ulu Burun shipwreck (PAYTON 1991). While leather ("parchment" if specially treated) and papyrus had been known as writing materials in Egypt since the 3rd or 2nd mill. B.C.E., both materials became prevalent from the middle of the 1st mill. B.C.E. For example, the Imperial Aramaic correspondence of the Persian Satrap Arsames (TADAE 1:fig. A6.3-16; end of the 5th cent. B.C.E.) was written on leather, as well as most Hebrew and Aramaic biblical or apocryphal manuscripts from Qumran (ranging from the 7.34 m long Isaiah scroll made of 17 leather scraps to the phylacteries [tefillin; small leather scrolls inscribed with biblical quotations; 1st-2nd cent. C. E.]). Papyrus, on the other hand, was the material of choice for almost any letter (ever since a Hebrew letter from the Dead Sea [ATTM:283-285; 1st half of the 7th cent. B.C.E.], the Aramaic Adon letter [TADAE 1:fig. A1.1; 604/603 B.C.E.], and a Phoenician letter [KAI 50, 6th cent. B.C.E.]) or private contract (since the 7th cent. B.C.E.; the oldest dated Aramaic papyrus is a leasing contract from 515 B.C.E. [TADAE 2:fig. B1.1]), but especially the many Imperial Aramaic letters and contracts from the Jewish syncretistic military colony of Elephantine at the southern border of Egypt (PORTEN 1968; TADAE 1-4; 5th-4th cent. B.C.E.). A few Hebrew and Aramaic, biblical or apocryphal manuscripts from Caves 6 and 7 of Qumran were also written on papyrus. Outside of Egypt wood, leather, and papyrus were threatened by rapid decay. Eventually, the Christians replaced scrolls with codices.

5. Semitic Languages

The Semitic languages are about as similar to each other as are the Romance or Slavic languages. Surrounded by the East Semitic Akkadian (attested since 2600 B.C.E.), the North Semitic Eblaite (since 2500 B.C.E.; its Old Semitic variations from Akkadian ['ana "I," suwa "he," et al.] have to be taken into consideration), including the substrate of Ugaritic and Yaudic/Sam'alian, the Early Ancient Aramaic (but note that no distinct consecutive short imperfect exists at Tell Afis; 9th cent. B.C.E.; DEGEN 1969: 114-116), the South Semitic Arabic - including Ethiopian (since 853 B.C.E.), and the Hamitic Egyptian Demotic Coptic (since 2700 B.C.E.), the West Semitic Canaanite (since 2200 B.C.E.) and Aramaic (since 1100 B.C.E.; already a distinct language group: $\frac{1}{2} > \overline{g}$, \overline{p} instead of > s/d like in rgi/rsi/rdi "to have pleasure") are found in Syria-Palestine. Often, it is advisable to merge the West Semitic branch of the Semitic languages with North Arabic into a central Semitic branch. Canaanite is broken down into North Canaanite (Ugaritic names and Ugaritic literary language with North Semitic influences [14th-12th cent. B.C.E.]), East Canaanite (Amorite, the oldest known Canaanite language; with very few exceptions, it is only attested in personal names and was spoken by people, who had - by their own reference - migrated from the area north of Palmyra to the Jazira and Babylonia [22nd-15th cent. B.C.E.]), West Canaanite (Phoenician-Punic including cuneiform, Greek and Latin transcriptions [14th cent. B.C.E.-5th cent. C. E.], and the related Canaanisms in Egyptian texts [since the 20th cent. B.C.E.] and Akkadian letters from Phoenicia in the Amarna \rightarrow archives [14th cent. B.C.E.]), Central Canaanite (Canaanisms in Akkadian letters from Palestine including Jerusalem [14th cent. B.C.E.] and Emar [13th cent. B.C.E.] in the Amarna archives, Northern Hebrew – the official language of the Northern Kingdom of Israel, which perished in 721/720 B.C.E. [only attested in about 100 short ostraca from Samaria in the middle of the 8th cent. B.C.E. concerning deliveries (HAE 1:79-110); and the original words of Hosea], its rabbinic New Hebrew successor from Northern Judea after the time of the kings [since Ooh and Cant], Gileadite [according to Judg 12:6 already with s > š], and Ammonite [9th–5th cent. B.C.E.]), and South Canaanite (the oldest known alphabet inscriptions from Egypt [early 2nd mill. B.C.E.], Southern Hebrew - from the 10th-7th cent. B.C.E., the official language of the Southern Kingdom of Judah, including Jerusalem [2 Kgs 18:26, etc., "Judean"; FINKELSTEIN 2020], the dependent biblical Hebrew, Moabite [9th cent. B.C.E.], and Edomite [7th-6th cent. B.C.E.]). Except for Arabic and Ethiopian, any Semitic language that had survived until the 1st mill. B.C.E. was replaced by Aramaic between the 4th-1st cent. B.C.E. (Akkadian, Hebrew, Phoenician). Thus, Aramaic was a universal language for about 1,000 years (like Akkadian had been before) until it was pushed to remote areas by Arabic between the 7th-10th cent. C.E. Rabbinic Hebrew was, however, revived in the 19th cent. C. E. By the 9th cent. (at the latest; ATTM: 97-98; ATTM2: 50), Aramaic breaks down into the progressive East Aramaic (plur. emphatic masc. $-\bar{e}$) and the more conservative West Aramaic (plur. emphatic masc. $-ayy\bar{a}$), the borderline between those two running from Aleppo to Palmyra. East Aramaic is additionally divided into Northeast Aramaic (the Jazira) and Southeast Aramaic (Babylonia) because of its dimension and inconsistency. Initially those dialects of Aramaic were overshadowed by the early (still relatively uniform; DEGEN 1969; TROPPER 1993; ABOU-ASSAF et al. 1982; 10th-8th cent. B.C.E.) and late (already quite polymorphic; HUG 1993; 7th-6th cent. B.C.E.) Old Aramaic literary languages (Early/ Late Ancient Aramaic). It was dominated most, though, by the very distinct and different uniform Achaemenid Imperial Aramaic (5th-3rd cent. B.C.E.), which was prevalent throughout the entire ANE and was the official language of the western half of the Persian Empire (Darius I). Meanwhile, the Post-Achaemenid Imperial Aramaic (ignoring the advancement of Greek and Iranian for now) branched out into various languages. These include: Nabatean, Palmyrenic, Arsacid (as long as it was not ideographic Persian), biblical Aramaic, Hasmonean, Targum, and Babylonian literary Aramaic. Those dialects were then superseded by the New East and West Aramaic literary languages: in the northeast by Syriac and East Mesopotamian, in the southeast by Jewish Babylonian and Mandaic, in the west by Jewish-Palestinian (Jesus and his followers spoke Old Galilean, the early Christian community in Jerusalem spoke Old Judean; Mt 26:73) including the synagogue of Dura-Europos/Euphrates, Samaritan, and Christian-Palestinian. Knowledge of the extensive vocabulary of those dialects is indispensable in understanding the antecedent and incomplete language phases that were passed down. The transition from Old Aramaic (including Early and Late Ancient Aramaic, Achaemenid and Post-Achaemenid Imperial Aramaic, Old East and Old West Aramaic [e.g., Old Syriac]), to East and West Middle Aramaic (e.g., Middle Syriac) coincides with the most radical Aramaic sound law: the loss of the unstressed short vowels in open syllables (ATTM: 128-136; ATTM2: 57-60), which has made the Aramaic (and Tiberian Hebrew) morphologically much more complicated. The Chaldeans from Southern Babylonia probably were Amorites by origin (thus, Canaanites). Later, they spoke Aramaic, but the expression "Chaldean" for "Jewish Aramaic" (Dan 2) should not be used anymore. All Middle Aramaic languages (except Christian-Palestinian) remained as literary languages in their respective areas but were replaced by Arabic (or at least pushed away to remote areas) as the common language. The still spoken New Aramaic dialects (e.g., Modern Syriac) are essential for the understanding of the earlier Aramaic dialects. Literary languages can be highly standardized, if protected by a political or religious authority.

6. Dating Ancient Texts

The oldest written texts appear in cuneiform script (PEDERSÉN 1998:270-271) or cuneiform alphabet (WATSON/WYATT 1999:140-439). The alphabetical tradition, in contrast, is rather fragmentary, because of its perishable writing materials: wood, leather, and papyrus. Best preserved were texts engraved in stone, or carved or embossed in \rightarrow metal: royal inscriptions, treaties, laws, tariffs, records, dedications, consecrations, redemption of vows, prayers, wishes, warnings, threats, memorial inscriptions, signs of life, building inscriptions denoting client and executor, nominations of the owner, the pictured or the deceased, calendars, amulets, \rightarrow jewelry, rings, and coins. Cheap and easy to use writing materials, such as ostraca, sherds, wood, leather, and papyrus, made a universal literate culture possible within the range of alphabetical script. One can see this in originals and duplicates of political or private correspondence, administrative issues, private documents of all kinds, religious, profane, magic, and political propaganda literature.

The oldest manuscripts of the Hebrew Bible (mostly fragments) come from Oumran on the Dead Sea (3rd cent. B.C.E.-1st cent. C. E.). The next great discovery is from the Cairo Genizah (9th cent. C. E.) and is composed solely of fragments. In between, there are Bible quotes in synagogue inscriptions and in Jewish amulets and magic bowls (4th-7th cent. C.E.). The canonical form of the Hebrew Bible's consonantal text (1st cent. C.E.; surely connected with an updated pronunciation, following the development of Aramaic) is known. Therefore, we also know of the Jewish view on Israel's history in the 1st cent. C. E. However, a definitive answer on what precisely happened, and when, is only possible through the connection of biblical accounts with datable inscriptions. This is done most easily with documents that contain a specific date, like, for instance, the oldest Aramaic papyrus from Egypt, which is a leasing contract dated to the 3rd of June in 515 B.C.E. (the 6th of Mehir in the 7th year of Darius I; TADAE 2:fig. B1.1). Many other Aramaic papyri from Elephantine (5th cent. B.C.E.; TADAE 1-4), as well as many ostraca from Idumea (4th cent. B.C.E.: new material published since 1996) are also dated via the Persian kings, while the archive of Babata from the Dead Sea is dated via the Nabatean kings or Emperor Hadrian (93–122 C. E.; ATTM2: 204-225). In Assyria, documents were dated to a certain month by year-eponyms already in the 2nd mill. B.C.E. Another possibility for a reliable dating is an accurate description of the political circumstances, as in the Aramaic Adon letter (604/603 B.C.E.; TADAE 1:fig. A1.1) or the Hebrew ostraca from Arad (about 600 B.C.E., before the advancement of Nebuchadnezzar; HAE 3:347-403) and Lachish (589/588 B.C.E., shortly before the destruction by Nebuchadnezzar; HAE 3:405-440). A third possibility are coins (since the 5th cent. B.C.E.; ATTM: 329-330; ATTM2: 266). Dated and localized documents show the development and branching of signs (NAVEH 1987; YARDE-NI 2000) and, thus, make a dating of otherwise undated documents possible via paleography (ZUCKERMAN 2003). It has to be taken into consideration though - after elimination of forgeries (ROLLSTON 2003) – that some types of texts could be written in a considerably older script (e.g., the Aramaic royal inscriptions from Tell Halaf on the upper Habur [ABOU-ASSAF et al. 1982; about 850 B.C.E.; script: 11th cent. B.C.E.] or the two Hebrew amulets from Ketef Hinnom [HAE 3: 447-456; suffix ", "his"; since 3rd cent. B.C.E.: ATTM: 89, note 1; Old Hebrew script: 6th cent. B.C.E., see also BERLEJUNG 2008]). Aramaic sound shifts can be identified from the spellings, but with a delay of up to 200 years: 9th cent. B.C.E. ttd > ttd (דטת < זצש), about 600 B.C.E. ḡ > g (עֹ < ק) and in the 2nd cent. B.C.E. $\dot{s} > s$ ($w > \dot{v}$) (ATTM:100–103; ATTM2: 51-52). Since the 6th cent. B.C.E. short medial vowels and open o are more and more expressed with x ', (ATTM: 410-411, 414, 417; ATTM2:316, 318), while about 200 B.C.E. h > h (π) and g > c (\mathfrak{v}) remain invisible. The Canaanite sound shifts occurred in the 13th cent. B.C.E., at the latest, because, from this time on, the shortened 22 letter alphabet was used (starting with the cuneiform alphabet). Additional factors, including writing materials, C14 analysis, the archaeological stratum (if known), and forensic examinations are helpful in dating (FAIGENBAUM-GOLOVIN et al. 2021).

7. Bibliography

ABOU-ASSAF, A., et al., 1982, La statue de Tell Fekherye, Paris ♦ AHITUV, S., ²2005 (1992), Handbook of Ancient Hebrew Inscriptions, The Biblical Encyclopaedia Library 21, Jerusalem ♦ AHITUV, S./ESHEL, E./ MESHEL, Z., 2012, The Inscriptions, in: Z. MESHEL, Kuntillet 'Ajrud (Horvat Teman), Jerusalem:73–142 ♦ ATHAS, G., 2003, The Tel Dan Inscription, JSOT.S 360, London ♦ 2006, What are we Making of the Tel Dan Inscription?, JSS 51:241–255 ♦ AUFRECHT, W.E., 1989, A Corpus of Ammonite Inscriptions, ANETS 4, Lewiston, N.Y. ♦ BERLEJUNG, A., ²2000, Quellen und Methoden: Geschichte und Religionsgeschichte des antiken Israel, in: J. C. GERTZ (ed.), Grundinformation Altes Testament, UTB 2745, Göttingen:19-185, 532-540 \$ 2008, Ein Programm fürs Leben: Theologisches Wort und anthropologischer Ort der Silberamulette von Ketef Hinnom, ZAW 120:204–230 ♦ 2011, Amulettinschriften aus Syrien und Palästina, in: TUAT NF 6:305–314 ♦ 2015, Kleine Schriften mit großer Wirkung: Zum Gebrauch von Textamuletten in der Antike, in: A. KEHNEL/D. PAN-AGIOTOPOULOS (eds.), Schriftträger – Textträger, Materiale Textkulturen 6, Berlin et al.:103–126 ♦ BEYER, K., 1984 = ATTM ♦ 1986, The Aramaic Language, Göttingen ♦ 1994 = ATTME ♦ 2004 = ATTM2 ♦ 2006, Das biblische Hebräisch im Wandel, in: R. REICHMAN (ed.), "Der Odem des Menschen ist eine Leuchte des Herrn": A. Agus zum Gedenken, Heidelberg:159–180 ♦ BROOKE, G. J./DAVIES, P. R. (eds.), 2002, Copper Scroll Studies, London & DEGEN, R., 1969, Altaramäische Grammatik, AKM 38.3, Wiesbaden ♦ DIETRICH, M./LORETZ, O., 1992, Jahwe und seine Aschera, UBL 9, Münster♦ DION, P.-E., 1974, La langue de Ya'udi: Description et classement de l'ancien parler de Zencirli dans le cadre des langues sémitiques du nord-ouest, Waterloo, Ont. ♦ FAI-GENBAUM-GOLOVIN, S., et al., 2021, Literacy in Judah and Israel: Algorithmic and Forensic Examination of the Arad and Samaria Ostraca, Near Eastern Archaeology 84:148–158 ♦ FINKELSTEIN, I., 2020, The Emergence and Dissemination of Writing in Judah, Semitica et Classica 13:269–282 ♦ FRIEDRICH, J., 1966, Geschichte der Schrift, Heidelberg & GARCÍA MARTÍNEZ, F./TIGCHE-LAAR, E. J. C., ²2000, The Dead Sea Scrolls Study Edition 1-2, Leiden & GIBSON, J. C. L., 1982, Textbook of Syrian Semitic Inscriptions 1–3, Oxford ♦ GORDON, C. H., 1965, Ugaritic Textbook: Grammar, AnOr 38, Rome ♦ GRUEN-DLER, B., 1993, The Development of the Arabic Scripts, Atlanta & GZELLA, H., 2015, A Cultural History of Aramaic: From the Beginnings until the Advent of the Islam, HO Section 1: The Near and Middle East 111, Boston/ Leiden ♦ HALLO, W. W. (ed.), 2002, The Context of Scripture 1–3, Leiden ♦ HEALEY, J. F., 2000, The Early History of the Syriac Script, JSS 45:55–67 ♦ HESS, R. S., 2006, Abecedaries and Evidence for Literacy in Ancient Israel, VT 56:342-346 HÖFLMAYER, F., et al., 2021, Early Alphabetic Writing in the Ancient Near East: The 'Missing Link' from Tel Lachish, Antiquity:1–15, doi:10.15184/ aqy.2020.157 ♦ HOROWITZ, W., et al., 2002, A Bibliographical List of Cuneiform Inscriptions from Canaan, Palestine/Philistia, and the Land of Israel, JAOS 122: 753–766 ♦ HUEHNERGARD, J., 2005, Features of Central Semitic, in: A. GIANTO (ed.), Biblical and Oriental Essays in Memory of W.L. Moran, BibOr 48, Rome:155-203 ♦ HUG, V., 1993, Altaramäische Grammatik der Texte des 7. und 6. Jh.s v. Chr., Heidelberger Studien zum Alten Orient 4, Heidelberg & JAROŠ, K., 1982, Hundert Inschriften aus Kanaan und Israel, Fribourg ♦ KERR, R. M., 2010, Latino-Punic Epigraphy: A Descriptive Study of the Inscriptions, FAT 2.42, Tübingen ♦ LEMAIRE, A., 2002, Nouvelles inscriptions araméennes d'Idumée au Musée d'Israël 1–2, Paris ♦ MÜLLER, W. W., 1982, Das Frühnordarabische, in: W. FISCHER (ed.), Grundriß der arabischen Philologie, Wiesbaden:17-29 ♦ Müller-Kessler, C., 2005, Die Zauberschalentexte in der Hilprecht-Sammlung Jena, Wiesbaden ♦ NAVEH, J., ²1987, Early History of the Alphabet, Jerusalem/Leiden♦ NAVEH, J./SHAKED, S., 1993, Amulets and Magic Bowls: Aramaic Incantations of Late Antiquity 1–2, Jerusalem ♦ OELSNER, J., 2006, Aramäische Beischriften auf neu- und spätbabylonischen Tontafeln, WO 36:27-71 ♦ PARRY, D. W./Tov, E., 2004, The Dead Sea Scrolls Reader 1-6, Leiden PAYTON, R., 1991, The Ulu Burun Writing-Board Set, AnSt 41:99–106 ♦ PEDERSÉN, O., 1998, Archives and Libraries in the Ancient Near East 1500-300 B.C., Bethesda ♦ PORTEN, B., 1968, Archives from Elephantine, Berkeley ♦ PORTEN, B./YARDENI, A., 1986–1999, Textbook of Aramaic Documents from Ancient Egypt 1-4, Jerusalem (TADAE) ♦ REIF, S.C., 2000, A Jewish Archive from Old Cairo, Richmond, Va. ♦ RENZ, J./RÖL-LIG, W., 1995–2003, HAE 1–3, Darmstadt ♦ ROLLSTON, C. A., 2003, Non-Provenanced Epigraphs I: Pillaged Antiquities, Northwest Semitic Forgeries, Maarav 10:135193 ♦ 2004, Non-Provenanced Epigraphs II: The Status of Non-Provenanced Epigraphs within the Broader Corpus of Northwest Semitic, Maarav 11:57–79 ♦ 2010, Writing and Literacy in the World of Ancient Israel: Epigraphic Evidence from the Iron Age, SBLABS 11, Atlanta ♦ ROSENTHAL, F., 1964, Die aramaistische Forschung, Leiden ♦ SCHMITT, A., 1951, Die Alaska-Schrift, Münstersche Forschungen 4, Marburg ♦ 1952, Der Buchstabe H im Griechischen, Orbis antiquus 6, Münster § SCHWID-ERSKI, D. (ed.), 2004, Die alt- und reichsaramäischen Inschriften, 2 vols., Konkordanz, Texte und Bibliographie, Berlin/New York ♦ VAN DER TOORN, K., 2000, Cuneiform Documents from Syria-Palestine: Texts, Scribes and Schools, ZDPV 116:97-113 ♦ Tov, E., 2004, Scribal Practices and Approaches Reflected in the Texts Found in the Judean Desert, STDJ 54, Leiden \ 2006, The Writing of Early Scrolls and the Literary Analysis of Hebrew Scripture, DSD 13:339–347 ♦ TROPPER, J., 1993, Die Inschriften von Zincirli, Münster & WATSON, W. G. E./WYATT, N. (eds.), 1999, Handbook of Ugaritic Studies, Leiden & YADIN, Y., et al., 2002, The Documents from the Bar Kokhba Period in the Cave of Letters, Jerusalem & YARDENI, A., 2000, Textbook of Aramaic, Hebrew and Nabatean Documentary Texts from the Judean Desert and Related Material, 2 vols., Jerusalem & ZUCK-ERMAN, B. E., 2003, Pots and Alphabets: Refractions of Reflections on Typological Method, Maarav 10:89-133. Klaus Beyer†

IV. Iconography

1. Sources

Like all archaeological realia, iconographic sources are accidental finds. For studies on the "Biblical World," they are of extreme importance because, among other reasons, they are often attested in epochs without written sources and because they are quite often made from materials less perishable than the \rightarrow writing materials – ostraca, papyrus, or leather - used in Palestine. Contrary to the opinion that, because of the OT's ban against images, there were no pictorial representations in ancient "Israel," – a once common view still held in some circles - there is an abundance of iconographic source material in the region going back to the earliest periods and extending without a break (even in the monarchic period) up into the Islamic period, and this abundance of material is growing steadily thanks to ongoing excavations.

For quite some time now, the iconographic material from Palestine (the coastland and west and east of the Jordan river) and its neighboring regions (Egypt, Syria, Cyprus, Anatolia, Mesopotamia, Iran, etc.) has been collected and studied within the framework of individual scientific disciplines like Pre-historical Studies, Art History, Classical and Ancient Near Eastern Archaeology, Egyptology, etc. (e.g., BRUNNER-TRAUT 1992; ASSMANN 1990; BACHMANN 1996) and has been analyzed and interpreted more with respect to individual aspects and facets, than in terms of an overall view. This material provides valuable information about the life and ideas of a specific region, epoch, and culture, as well as about prominent inter-cultural contacts, styles, techniques, and sometimes even fashion trends in a given period. Such inter-cultural contacts are reflected, for instance, in the inclusion of Egyptian hieroglyphics in Syrian and Southern Levantine seal-iconography. It is only since the works of OTHMAR KEEL and his school that biblical iconography has come to be established as a distinctive discipline. It is dedicated predominantly to the study of pictorial material from or about Israel/Palestine (e.g., the Assyrian reliefs of Lachish). Initially, it was mainly devoted to Assyrian and Egyptian reliefs and paintings, then to seals, scarabs and figurative amulets (KEEL 1977; 1992; 1997a; 1997b; KEEL/ SCHROER 2004; KEEL/STAUBLI 2001; GGG; EG-GLER/KEEL 2006; WINTER 1983; SCHROER 1987;

HERRMANN 1994; 2002; 2006; UEHLINGER 1997; 2001), whereas now ivories, bone work, cult stands and terracottas, and other pictorial media from Israel/Palestine are increasingly coming into focus. The most important material objects on which pictures have been preserved are: rock reliefs and murals, orthostate reliefs, stelae, wall paintings, graffiti, stamp or cylinder seals (rather less often in Israel/Palestine) and stamps or seal imprints, scarabs, full- or half-round statues or figurines of different materials (mostly metal, clay, stone, rarely wood) and sizes, decorations on furniture (ivory), tools, weapons, inventory (of temples, palaces, or graves), jewelry and decorations (rings, pendants, breastplates, etc.) and, from the Persian period on, coins.

2. The Research Subject

"Biblical Iconography," "Iconography of Palestine," or "Iconography of the Biblical World" is dedicated to its subject of research, the pictorial material from or about Palestine as its main sources to be evaluated in all tangible time periods. In spite of the term biblical iconography, the analysis is not at all limited in scope to the short time span related in the Hebrew Bible (mid-2nd mill. until 2nd cent. B.C.E.) but extends deep into the other periods as well (see IPIAO). This is particularly promising because it allows structures and themes of a longue durée to be traced back even to pre-scriptural periods. The material provides valuable information about the life and ideas of a specific region, epoch, and culture, as well as about prominent inter-cultural contacts and sometimes even fashion trends in a given period.

For a specific *biblical* iconography the point is made that it has to be understood as part of the methodological study of the religion of ancient Israel and Judah in connection with historical and religious-historical work on and with the OT and NT. Biblical iconography, or rather the iconography of the biblical world, has the task of researching the visual sign system of the ancient Israelite/ Judean religion and its historical development. Its task is by no means to prove, embellish, or illustrate OT or NT texts by iconographic material. To the same degree that biblical iconography deals with images as part of the world of the OT (and NT), it also enters into a constructive dialogue with text-oriented biblical studies and exegesis. It can contribute substantially to the understanding of biblical texts and needs to be viewed as an additional and corrective tool to traditional textoriented historical-critical biblical studies (see below).

In short (on the method see below), biblical iconography is a matter of collecting, documenting, describing (picture carrier, picture theme, picture organization, individual motifs), analyzing, contextualizing, and synthetically exploiting the existing pictorial material in terms of style, motif, culture, event, and religious history, which can be chronologically classified either by the archaeological context of finds, accompanying writings, or datable comparative pieces (rarely C14 method). It goes without saying that only objects from regular excavation contexts are of scholarly value, whereas objects from the antiquities trade contribute little. In order to avoid misunderstandings, the character of the iconographic material must be taken into account:

- Palestine, Israel and Judah were part of the ANE: Thus the ANE is the horizon of understanding of the textual and of the pictorial sources (BERLEJUNG 2017a). This is evidenced in the MT among other things, by numerous loanwords from languages related to Hebrew (e. g., Aramaic, Akkadian, Arabic), and in the iconography inter alia by the integration and reception of pictorial motifs from the neighboring cultures.
- What is true for images in general, is true for the ANE (including the Southern Levantine) images: they present complex contents to the viewer simultaneously (more correctly in terms of perception psychology: in a very short time; SCHOLZ 2004:109): the relationship of several single elements to each other and to the whole is fixed in the picture and recognizable at one glance. Therefore proportions of the human body, complex social connections, hierarchies or spatial relationships are easier and faster to comprehend through a pictorial representation than through a textual description.
- The pictorial representation can have a 'natural' similarity to the thing to be depicted (EG-GLER et al. 2006), which seems to allow recognition on the basis of assigning similarities between image and depicted object without the need for prior training or instruction. Nevertheless, the competence to recognize and understand images and to produce comprehensible images had to be acquired by ancient people as well (on pictorial competence see below).

- Much of the art was commissioned by the elite upper class. Especially, depictions that were made for displaying prestige, or the rulership of the depicted king or deity needed to conform with the political or theological programs (BERLEJUNG 2017b).
- Nature, landscapes, plants, animals, realia, and objects of daily use (such as bowls, altars, or weapons) or even non-elitist people in practical activities (such as hunting, praying, or singing) are usually depicted (even if sometimes schematic) in naturalistic proportions (IPIAO 4:fig. 1684, Kuntillet 'Ajrud, Iron Age IIB). However, these pictures are not to be understood as verisimilar depictions or copies of a reality (BAHRANI 2003:87-93), but rather as its interpretation. They are not intended to mimic but to change the world and the view of the onlooker. This means that depictions of beasts, nature, landscapes, or persons are idealized/ stylized and do not correspond to the natural setting, actual geographical features, or the actual age or physical condition of the human beings. Any indications of deviations from the ideal, destruction, or decay are always attributed to the "other," enemy or foreign country. Representations of humans, especially members of the elites and kings, and deities were idealized/stylized. They were not conceived as portraits; instead, persons and gods are shown as representatives of a certain role or function (on the gods see BERLEJUNG 1998). Thus, for example, the Israelite King Jehu on
- Thus, for example, the Israelite King Jehu on the Black Obelisk of the Assyrian King Shalmaneser III (858–824 B.C.E.) is depicted in the same manner and attitude of humility as the subdued King Sua of Gilzanu (an area in modern Azerbaijan) on the same side of the stela. Little or no attention was paid to individual features, either of human beings or of deities. Hierarchic scaling can play a role for indicating hierarchies and high rank, however more significant seems to be the clothing (\rightarrow clothes), decoration, headdresses, gesture, the objects held in the hands, and the arrangement of accompanying pictorial elements. Perhaps the coloring has to be added which is lost in most cases.
- Particularly typical is the form of depiction of anthropomorphically designed figures (humans and gods) in flat reliefs or in paintings. Here (as in Egypt) the head is depicted in profile from the side, an eye, shoulders and chest from the front, the hips and legs from the side (IPIAO 4:fig. 1440, Beth-Zur, Iron Age IIB). This striking stylistic element is called "aspective" (after Emma Brunner-Traut; e. g., IPIAO

4:fig. 1669, Kuntillet 'Ajrud painting, Iron Age IIB). Frontality is possible ("woman at the window," e. g., IPIAO 4:fig. 1556, Samaria, Iron Age IIB; for some pictorial groups even characteristic as, e. g., plaques, cult stands, or masks, cf. BERLEJUNG/KOHLHAAS/STEIN 2018) but uncommon especially for paintings, bas-reliefs, ivories (with the aforementioned exception), and on seals.

- The depth of the space is usually not depicted. Homogeneous groups (e.g., breads, animals, people) are geometrically precisely ordered upwards or backwards so that the number can be counted from the top view (IPIAO 4:fig. 1671, cylinder seal, Tell es-Sa'idiyeh, Iron Age IIB [breads]).
- Events that followed one after the other in time, are displayed right beside each other (cf. relief of Lachish, southwestern Palace at Nineveh, reign of Sennacherib).
- Horror vacui. Empty spaces are usually filled in. It is not always clear how the filling relates to the main motif.
- No distinction was made between craftsman and artist, signatures by name are uncommon.
- The aforementioned characteristics are partly also true for Egyptian, Syrian, and Mesopotamian art. Artifacts found or made in the Southern Levant are characterized by a certain mixed or hybrid style that mirrors the internationalization of society and the setting of Palestine within the multicultural sphere influenced by Egypt (see the iconography of the ruler in Kuntillet 'Ajrud, IPIAO 4:fig. 1669, Iron Age IIB), Syria, Phoenicia, Mesopotamia (see the iconography of the ruler on the sherd from Ramat Rahel, cf. IPIAO 4:fig. 1943, Iron Age IIC), Asia Minor, Persia, Cyprus, and (with increasing influence in the Achaemenid period) Greece.

3. Pictures and Images

Although "biblical iconography" is concerned with the analytical study and synthetic historical interpretation of Ancient Near Eastern pictorial sources, the terms "image" and "picture" and the processes of their cognition are mostly underdetermined (see now BONFIGLIO 2016:171–194 referring to Thomas W. J. Mitchell, David Freedberg, and Alfred Gell) or adopted from neighboring sciences. This is not very surprising considering the heterogeneous discussions of "image science" in the last 30 years (see the topic "pictorial/visual turn"). A terminological problem has to be mentioned as well: Untranslatable into German is the English differentiation between a picture and an image, with the picture being the material object (including a mental picture bound to a living human body) while the image is what appears in a picture and can be transferred from one medium to another (MITCHELL 2015:16–17). Thus terms as image science, picture theory, theory of pictorial concepts, theory of visual culture, and theories of visual/pictorial representations converge in the German term *Bildwissenschaft*. In the following we deal with pictures, or material images as part of the visual culture of the ANE (and its imagery).

CHRISTOPH UEHLINGER (2001:39) suggests a pragmatic approach that focuses on picture production. According to him, (material) images are artifacts that were produced on certain objects with certain instruments according to certain procedures, which followed a system of conventions and rules that can be (re)constructed empirically on the basis of preserved pictorial evidence. But this does not really answer the central questions "what is a picture?," "how and what do people perceive?," "how does meaning come to the picture?," and "what factors determine picture history, picture use, or picture competence?" OLIVER R. SCHOLZ (2009:13) correctly formulated that the question "Was ist ein Bild?" (Engl.: "What is an image/picture") belongs to the oldest, but also to the least clarified questions of the entire history of ideas (German original: "zu den ältesten, aber auch den am wenigsten geklärten Fragen der gesamten Geistesgeschichte"). He also stressed that the question of "picture competence" is also largely under-researched (SCHOLZ 2004: 105). KLAUS SACHS-HOMBACH repeatedly stated (2013:16-31), that there is no general image theory ("Bildtheorie") and no clearly defined image science that could systematically investigate and clearly answer the basic questions of image concept, image perception, image recognition, image production, image history, image competence, or image use.

Different disciplines start from different theoretical premises, apply different methods, and emphasize different aspects of the image and the picture, so that the concept of the image/picture oscillates strongly. Among these are the approaches of art history (e. g., FREEDBERG 1989; GOMBRICH 2004; MITCHELL 1994; 2015), anthropology (e. g., JONAS 1961 [2010a; 2010b, on the publication history see also 2010c:606]; SACHS-HOMBACH/SCHIRRA 2013b; BELTING 2011; GELL 1998), psychology (e. g., SCHUSTER 2007), media and communication science (e. g., KNIEPER/ MÜLLER 2001; MÜLLER 2003; SACHS-HOMBACH 2010; LOBINGER 2012), sociology (BOURDIEU 1996), semiotics (PEIRCE 1983; 1991; ECO 1976; NÖTH 2005; 2009; 2014; SONESSON 1989; 1993; SCHOLZ 2009), various schools within philosophy (e.g., HUSSERL 1980; WIESING 2000; 2005), and constructivism (VON DEN HOFF/SCHMIDT 2001a; 2001b; von Glasersfeld 1987; 2013; Weibel 2001; WEBER 1999), whereby combinations are possible (e.g., semiotics with constructivism, cf. HÄNDLER 2015, semiotics with analytic philosophy, cf. BLANKE 2003). Semiotic approaches proved to be very influential when material images were considered as signs (including Charles Sanders Peirce's three categories of signs: icon, index, and symbol) and carriers of meaning. Less established is the phenomenological-perceptual-theoretical approach (WIESING 2000; 2005; 2016), which considers pictures as "artificial presences," whose necessary key-characteristic is the "mere visibility" for visual perception, which (in contrast to the anthropological theory of images) can also arise without any human intervention.

Currently, the most discussed forms of image theory are phenomenology or perception theory, semiotics and anthropology, with phenomenological and anthropological viewpoints being quite close in terms of argumentation when it comes to rejecting the theory of "signs" and describing the inner structures of images. There is fundamental agreement that images are media that can be divided into three parts:

- 1. what the picture refers to (the depicted object or denotation; in semiotics: extension),
- 2. the picture-bearing object (material expression; in semiotics: carrier of signs), and
- 3. the pictorial object's characteristics (content, meaning, significance, connotation, iconic type or depiction; in semiotics: attributes referenced by the sign/intension).

A picture is the unity of this three-part difference and is involved in various processes of perception, memory, communication, and distribution. Images are always responsible for two basic types of relations, the intersubjective between sender and receiver and the interobjective one, establishing a representational bond among objects, the image, and the object they represent as virtual presence.

The sign status as a conceptual criterion of a pictorial theory is especially controversial: Either every picture is regarded as a sign, carrier of meanings, and involved in a triadic mode (sign – object – interpretant) of determination (so in semiotics cf. SONESSON 1993; LOBINGER 2012) or not (so in phenomenological, perceiption-based, and anthropological picture theory, cf. WIESING 2005; BELTING 2005). The positioning in this question results from the epistemological premises and the semiotic school from which one derives the rather narrower or broader concept of sign (HÄNDLER 2015:536). It is indisputable that picture carriers affect the viewer, whereby the processes of perception and recognition – depending on the cognition model – are evaluated differently. Models of passive perception are increasingly replaced under semiotic-constructivist insights by active processes that link the viewer's picture cognition with processes of abstraction, memory, and reasoning that motivate behavior and possibilities for action.

Constructivism in combination with neuroscience is dedicated to the investigation of the perception and memory processes of the individual, and argues on an individual psychological level. Then it is repeatedly pointed out that perceiving images is always a self-referential process linked to memories and experiences. Perception is interpretation and the assignment of meaning with the aim of appropriating what is seen/heard/read and adapting it to prior experiences, which are thereby expanded and stabilized (ROTH 1987:240-249). The mentioned factors "experience" or "memory," which determine the self-referential process and which are hardly conceivable without social partners, indicate that the investigation of the cognitive construction achievements of the individual must be supplemented by an understanding of their sociality. This is the point where models of constructivism and brain research need to be complemented by a theory of social systems, so that the embedding of cognitive construction processes in social and cultural processes that influence and condition them has to be included. Thus, perception is a cognitive construct (SCHELSKE 1997:84-104), while the aspect of social and cultural construction has to be taken into account (WEIBEL 2001:194-199, 204-205). In constructivist picture theory in combination with social studies, pictures are considered as cultural constructs (HÖLSCHER 2000:149-150; WEISSENRIEDER/WENDT 2005:38-48): The past sponsors, producers, and audiences as well as the present viewers and interpreters are all influenced by their respective social and historical contexts. Here, PIERRE BOURDIEU correctly speaks of the "social genesis of the eye" (BOUR-DIEU 1996:295-306, 309-315). The complex totality of habits of seeing, concepts of perception, cultural values, inner attitudes, memories, imaginations, institutions, pictorial techniques and conventions of one's own culture is taken for granted by the ancient artist, client, and viewer and applied by them quasi "automatically" in the production and reception of their contemporary visual media.

Consequently, pictures are media whose specific characteristic is to stimulate the self-referential multiple categorization with the components of perception, abstraction, memory, and conclusion. The object's characteristics (or the content of a sign) are actively constructed by the onlooker, whereby the similarity between the pictorial object's characteristics and the depicted object is less central than the memory-based mental reference of the viewer to his own or inculturated concepts. Picture reception is the unconscious establishment of a relation of similarity between the material qualities of the image carrier (i.e., the expression side) to an experience- and memorybased iconic type (i.e., the content side), and thus a highly individual but also culture-bound matter. Especially the latter introduces the aspect of collective memory and conventionality shared by all members of a culture, which play a major role both in the reception of an image but also in its production. In this process, a more or less conventional production technology is used to produce the image carrier, which has the characteristics of "materiality," "spatially limited," "artificial," "relatively permanent," and is provided with corresponding configurations (outlines, colors, etc.) so that the pictorial object's characteristics can be categorized, that is, recognized, by the viewer with certain contents.

Thus, the image becomes a functional unit in the form of an iconic, that is, perceptual sign. In any case, it has to be learned what a picture is, and this is necessarily related to a sign process, which cannot be determined only via the communicative, but already via the cognitive level (HÄNDLER 2015).

Apart from the investigation of cognitive processes, further research approaches focus on the fact that images are media and means of communication (SACHS-HOMBACH 2013; UEHLINGER 2000; FREVEL 2005), whose targeted production, use, distribution, effect, and function are to be investigated. They are a special form of social communication and as such must also be embedded in a theory of social systems. Thus, they are also co-determined by "image-external" determinants such as the environment, application, use, and function. Within their cultural system, images are always part of the socially active and interactive construction of the social actors, and their social practice. They therefore have very active roles to play: they perform, establish, reproduce, and "convey existing ideas and concepts within a cultural system but also participate in constructing such concepts, ... they are at the same time the reception and production of culturally and temporally determined complexes of ideas and collective mentalities" (BERLEJUNG 2021a:270), of collective memories and experiences. They contribute to the construction and stabilization of hierarchies, social networks, they pass on "existing cultural codes and cues, and construct individual, group, and social identity. Images thus play a major role in the formation and transmission of knowledge, in propaganda, and in establishing, maintaining and controlling social norms" (BER-LEJUNG 2021b:364–365).

Pictures make visible the reciprocity of memory and new identity construction of a cultural system in the course of history and make it traceable for the historical researcher. They archive the knowledge of a culture, and stand for the memory of this culture, which relies on this knowledge, reproduces it, and passes it on. In these contexts, the permanent changes and flexibilizations of individual as well as social memory processes have to be considered (SCHMIDT 1992). Remembering has a dynamic aspect and meanings can be transformed at any time (on the sociality of the memory of visual culture see SCHELSKE 2004:66-67). In a successful cognitive process, a construction of common perspectives of meaning is carried out between the pictorial object's characteristics and the viewer, and (in the viewer) recognition, understanding (for a systematics of levels of understanding see SCHOLZ 2004:108-116), and behavior are generated.

Here the capital theory of PIERRE BOURDIEU can be applied (BOURDIEU 1977:178-182; 1990: 112–134; 1995:31–34). Economic capital must be invested for the production of images, which is then transformed into symbolic capital through the picture medium, material, and its motifs. The images serve the representational-demonstrative level and make the desired messages visible to the addressees, for instance, prestige, tradition-connectedness, or trust potential. Furthermore, images are always part of the objectified cultural capital. This is true to the extent that they include cultural capital, for instance, elements of collective memory, traditions, "image canon," or even professional skills and techniques. As part of material culture, images, artworks, or buildings belong to cultural capitals, which, moreover, have been converted again from economic capitals (and which express symbolic capitals). Images are thus firmly involved in the social transfer of capital.

Bourdieu's approach contributes to further differentiation with regard to the historical interpretation of images. In fact, one can conclude that material images store economic, social, cultural, and symbolic capital on certain topics and communicate them to their viewers continuously and in the long term without any time limit (or as long as they exist). In historical research, however, it must be taken into account that images can be transmitted visually unchanged over generations, but that the attributions of meaning change. They always look the same, but mean different things. It is often pointed out that pictures overcome educational barriers, since it is not necessary to be able to read in order to understand the basic message. However, this has to be put into perspective insofar as one needs culture-bound social knowledge for image production, cognition, and reception, since without a basic equipment of pictorial competence the participation in social practice is impossible (SCHOLZ 2004:106). Admittedly, the educational effort required for pictures seems to be lower than for literacy, whereby the spontaneous emotionalizing power of pictures should also be mentioned as a surplus.

Last but not least the anthropological theory has to be mentioned. With the search for an essentialist definition, an anthropology can aim at the production or identification of an unambiguous distinction – a differentia specifica – which is to guarantee the identity of being human. HANS JONAS gave a clear answer to this with his essay "Homo pictor und die Differentia des Menschen," first published in 1961. With "man as image creator" JONAS (2010a) describes the differentia specifica of humans compared to animals, because only homo sapiens has the ability to create a picture which represents the presence of absence. The pictorial competence of the human being – who is therefore described as homo pictor - is decisive for him or her and justifies to speak of a picture-anthropology. This anthropology wants to formulate an anthropological constant and to examine the making and recognizing of pictures as an exclusively human ability. While in the course of the heterogeneous research in image science or picture theory (German: "Bildwissenschaft") of the last 30 years (keyword: "visual/pictorial turn") a consensus on what is to be understood by an image and picture can hardly be found anymore, Jonas was still sure that one could quickly agree on a definition of picture/image. He himself got by with the minimal condition that similarity is a constitutive characteristic of pictoriality, and that a picture (and the similarity) must have been produced intentionally. What makes homo pictor human, is therefore the ability of intentional image production, and above all the condition underlying this ability: freedom. Each making of a picture presupposes a decision process, which concerns material, scale, style, color, motif choice, and much more.

Because for Jonas this making of a picture always implies the making of a reference to reality, in the choice of the way of this reference already lie degrees of freedom. For Jonas, the degrees of freedom increase from the image-immanent compulsion of incomplete similarity, to the possibility of one's own artistic style, up to the creation of never seen, thus freely invented forms. Thus, the freedom of *homo pictor* consists above all in the possibility of appropriating the world and reality (which serve as a template for the pictorial realization) in a picture. This freedom of forming corresponds to the freedom of seeing (JONAS 2010b).

Since JONAS's (1961) essentialist definition of being human (in contrast to being animal) as homo pictor ("man as creator of pictures") and his understanding of pictures as a form of appropriation of reality (with incomplete similarity), the anthropological picture theory has developed further (understood as anthropology in the sense of historical and cultural anthropology); it rightly refers to the fact that pictures are produced as a cultural process, as a specific cultural strategy by people for people. Pictures are perceived by people and, in the case of a successful cognition and communication process, recognized and understood, disseminated and passed on (or destroyed) by people. They motivate people to positioning (agreement or disagreement) or actions.

ALFRED GELL is worth mentioning here. He sketched an anthropological theory of visual arts that focused (less on art production as the *differentia specifia* of humankind as Jonas did, but) on the social context of art production, circulation, and reception. As a theory of the nexus of social relations involving works of art, Gell suggests that art objects should not be seen as signs, bearers of meaning or aesthetic values, but as forms mediating social action. Thus in certain contexts, "art objects are the equivalent of persons, or more precisely, social agents" (GELL 1998:7), whose immediate interactive fields of action in social processes are central.

HANS BELTING (2011) has devoted himself to the origins of pictorial art and claimed a "close and fundamental interrelation (and interaction) of image, body and medium as components in every attempt at picture-making" (BELTING 2011:3). In terms of image anthropology, he considers the living human body as the locus of images, since it is the body that perceives, identifies/recognizes, and generates images – materially and mentally. Images, especially mental ones, that is, imagination and fantasy, cannot be separated from the body (BELTING 2011:37–61). Anthropological image theory emphasizes the coordinates of body, time, and space, the performativity of images, involves memory (individual as well as collective) and imagination, and interprets image seeing as action (SCHUHMACHER-CHILLA 2018).

If one tries to bundle these mentioned aspects, it can be cautiously formulated that the research object "image and picture" is only possible in the combination of the moments materiality, sign, perception, reception, memory, identity construction, performativity, medium/mediality, cultural strategy, social practices (including the transfer of capitals), social agency, and anthropological (including neurosciencific) parameters. This undoubtedly requires an interdisciplinary approach (MITCHELL 2015) tying together empirical and historical issues with meta-reflexive systematic considerations (SACHS-HOMBACH/SCHIRRA 2013a). Picturehood is a way of being in relation and to change the world, not a way of being in itself.

4. Methods

When examining ancient pictorial sources, it is not only a matter of analyzing the image "per se," but also of the necessary classification in the historical context, whereby it must be taken into account that the time of origin of a picture and the time depicted (e.g., in the case of battle depictions and the like) cannot be identical. Just as in the interpretation of texts and archaeological findings, it is the interpreter who makes the material speak, so that the clarification of one's own premises stands in the first place of every interpretation.

"Biblical Iconography," or the "Iconography of Palestine," or the "Iconography of the Biblical World," founded by OTHMAR KEEL in the 1970s emerged from biblical scholarship and currently proceeds mostly in such a way that image-bearing objects, techniques, choices of material, peculiarities in style, and motifs are all arranged into meaningful groups distinguishing what is primary and constant from secondary details that vary; their variations and innovations are sorted either synchronically to trace regional developments or diachronically to show chronological developments. By considering the respective genres of the image-bearing objects (as, e. g., \rightarrow seals, reliefs, \rightarrow sculptures, \rightarrow ivory inlays, etc.), the researcher investigates the iconographic evidence, the motifs, the underlying "constellations" of meaning (complexes of ideas and stories reduced to the icon; cf. GGG:§ 6), and their diachronic development in connection and correlation with processes of society, religion (with focus on the biblical texts), and history (KEEL 1997a). In this context, the scientific literature often speaks of iconology, a term which was coined and introduced by the art his-

torian ERWIN PANOFSKY (1932; 1939; 1994a; 1994b) and accepted and used by OTHMAR KEEL (1992) and his followers. In a combination of Panofsky and standard archaeological methods, the archaeological methods for dating and contextualising the material image-bearing objects are used (as, e.g., stratigraphy, the use of datable parallels, less often C14), and a three-step method is applied, beginning with the phenomenological description of the pictorial elements, followed by the iconographic-analytical allocation of pictorial representations to specific themes, and ending in iconological interpretation of the actual meaning of a representation in its intellectual-historical context. The basic assumption is that pictorial repertoires and their associated meanings are not arbitrary, but have been standardized by a system of norms, models, tradition, conventions, and technical competence. Because there is a high degree of system conformity of the artifacts, the pictures can be interpreted (in the third step) as an indicator of their period, culture, and society.

CHRISTOPH UEHLINGER (2001) has further pointed out that aspects of "conscious communication pragmatics" also play an important role with many artifacts. For this reason, the pragmatic context of the images, that is, the living and communication situation in which they appear, are used and distributed, needs to be considered for their interpretation.

Other or complementary methods of the interpretation of pictures depart from other picture theories. Thus, the semiotic approach to the interpretation of images considers them as signs and bearers of meaning and operates on the levels of visual syntax, semantics, and pragmatics in order to work out the sign relations (HÖLSCHER 1987; 1992; 2000:160-164; SCHELSKE 1997). Other or complementary methods of image interpretation are proposed, for instance, by MARLIES HEINZ (2002) and DOMINIK BONATZ (2002a; 2002b), whose communication-theoretical orientation is related to overarching cultural-anthropological studies, so that they emphasize in their work the aspects of communication, performance, and action relevance of Ancient Near Eastern material images, or by ALFRED GELL who claimed that works of art, images, pictures, icons, "and the like have to be treated ... as person-like; that is, sources of, and targets for, social agency" (GELL 1998:96). Since images are treated as living persons in the context of worship and cult (on this in the ANE BERLEJUNG 1998), he offered a general theory of (mainly Greek) idolatry and artifacts as interaction partners. This fits into his definition of "art as a system of action, intended to change the world rather than encode symbolic propositions about it" (GELL 1998:6). With his action-centered approach and his focus on social agency he is not that far from the prospective aspects of images which have been observed in constructivistic theories, or from media- and communication-theoretical approaches which match with cultural anthropological issues as, for instance, the role of images in non-verbal communication, as archives and transfer-modes of collective memory, and as active agents within social interaction processes.

In addition, representatives of constructivist image analysis such as RALF VON DEN HOFF and STEFAN SCHMIDT (2001b), STEFAN WEBER (1999), or PETER WEIBEL (2001) are increasingly gaining attention (for an overview see WEISSEN-RIEDER/WENDT 2005), which, however, with few exceptions, have hardly been received in biblical iconography so far (BERLEJUNG 2017b; 2021a; 2021b).

The starting point for the constructivist analysis is the assumption that images are sources for ancient constructions of reality and part of discourses (in the Foucaultian sense, FOUCAULT 2002 [1969]) that defined patterns of thought, perception, and memory. They should be understood as constructs of their observers, clients, and creators that express meaning through their particular form.

Historically oriented scholars of images have the task of tracing concepts of perception, ideas, and cognitive tools "... back to the social conditions of their production and use, that is, to the historical structure of the field where they are generated and where they operate" (BOURDIEU 1996:298). This framework also includes the clarification of style and stylistic devices, iconic conventions, technical possibilities and limits. "The historical and constructivist analysis of images (which is itself a construction) seeks to understand images in relation to the typical cultural and contemporary specifications, value systems, patterns of behavior and mentalities of the societies that produced and maintained them as well as in relation to the structures and conflicts in the social groups and the society to which they belong (in other words, the implicit basis of the production and reception of images is at stake)" (BERLEJUNG 2021a:273). Thus, a historically-oriented interpretation of images can only be achieved by incorporating other contemporary visual and textual sources that can provide information on the social, regional, and religio-historical contexts of their clients, artists, and observers. The knowledge of these cognitive and evaluative dispositions (reconstructed on the basis of all of the available textual and visual sources) is necessary if one wishes to understand a visual artifact in its socio-historical context and as a witness to the historical habits of seeing, concepts of perception, cultural values, inner attitudes, memories, imaginations, and institutions. Thus, on the one hand, the aim is to explain to what extent and in what way images are historical and social constructions of their contexts of production and part of existing discourses ("retrospective"), which they reflect. On the other hand, the aim is to work out to what extent and in what way images participated in the construction of ancient reality and discourses and led to changes in this reality and these discourses ("prospective"), thereby focusing on the effects that images have in cultural processes and strategies (VON DEN HOFF/SCHMIDT 2001a:18-19). Images can be an expression of discourses, experience or memory, but also shape discourses, experiences, and memories themselves. Thus retrospective and prospective aspects are intertwined.

It is also a growing insight that the materiality of the pictorial culture is to be related to the content of the picture. Thus, the selection of certain materials as image carriers can support the picture content in its function and performance. It is no coincidence, for example, that stone as a durable and solid material is the preferred material for royal self-representations. Stone materializes, visualizes, and performs the performative function of the images as a symbolic enactment of the eternal stable order. The use of certain colors or color stones can also reinforce the function, message, and performance of the images (e.g., red as color indicating vitality).

Beyond the study of pictures and pictorial programs, "Biblical Iconography" is also dealing with the correlation of the images with the literary (epigraphic as well as biblical) and other archaeological sources of the Southern Levant, as and when they are available (on the relation between images and the Bible see BONFIGLIO 2016:37-63, more general on images and texts see BONFIGLIO 2016:64-116; see also BONFIGLIO/DE HULSTER/ STRAWN 2015). The constructive dialogue between biblical iconography and exegesis plays a key role. The material images can then be used to (re)construct the cultural, mental, and religioushistorical background of the world of the OT and NT. The relationship between biblical and extrabiblical texts and pictures from the Southern Levant (or the ANE and the Mediterranean) must be clarified in each individual case in a differentiated and argumentatively responsible manner. Rash or sweeping connections can be more detrimental than beneficial to the understanding of the pictures as well as of the texts. Therefore it seems to be wise to work on each medium separately in order to correlate them only in a later synthetic step. In doing so, it may turn out that OT texts process motifs of contemporary iconography. Then it is often possible for "Biblical Iconography" to relate these or religious ideas of the OT with motifs of contemporary Ancient Near Eastern art, to compare them, and to illuminate the biblical texts against this background. At the beginning this was the main objective of OTHMAR KEEL (1977:11-13), but in the meantime the interest of the studies has shifted more to the (re) construction of historical, religious-historical, or cultural-historical contexts. However, images and texts can also take up and process the same themes independently, or images and texts do not share the same themes and each show a different repertoire. From time to time it can lead to interesting insights to pursue the question how a certain subject (e.g., sun/moon/stars as creatures of YHWH) is treated in the OT, while it is taken up differently (sun/moon/stars as deities) or not at all in the pictorial art. The same is also true in the opposite direction for pictorial themes which are iconographically well attested (e.g., the different goddesses), while they are hardly or no longer a theme in the OT.

Last but not least a final caveat has to be mentioned: images are "not a royal path into the past" (JÄGER 2005:189-190), since pictorial sources are to be analyzed just as critically as textual sources. Material images were always produced with certain intentions, showing a section from a certain perspective, whereby questions of ancient conventions of representation, image practice, and the context of the picture must be considered, as well as the difference in the viewpoint of the ancient viewer in contrast to the onlooker today. The paradox of the historical interpretation of a work of art from the past, which could be understood directly without major intellectual education, comments, or "translation" by its contemporary ancient observers, because artifact and observer shared the same time and cultural system, is that the modern researcher, in theorizing how the work of art was perceived, must assume that the ancients' initial perception lacked such theory and concept, so that his or her work on the construction of a framework of interpretation, on a model that explains the practices and works, can at best provide a proxy for the ancient original comprehension (BOURDIEU 1996:314-315). Yet a modern researcher cannot "mimic or reproduce in practice ... the practical experience of comprehension - even if an explicit mastery of the schemas which are in practice involved in the production, and the comprehension, may lead to the possibility of feeling the practical experience of the native contemporary – but in *a somewhat vicarious mode*" (BOURDIEU 1996:315). Nobody can jump back into the singularity of the original comprehension.

5. Bibliography

ASSMANN, J., 1990, Die Macht der Bilder: Rahmenbedingungen ikonischen Handelns im Alten Ägypten, in: Genres in Visual Representations, Leiden:1–20 ♦ BACH-MANN, M., 1996, Die strukturalistische Artefakt- und Kunstanalyse: Exposition der Grundlagen anhand der vorderorientalischen, ägyptischen und griechischen Kunst, OBO 148, Fribourg/Göttingen ♦ BAHRANI, Z., 2003, The Graven Image: Representation in Babylonia and Assyria, Philadelphia ♦ BELTING, H., 2005, Nieder mit den Bildern: Alle Macht den Zeichen. Aus der Vorgeschichte der Semiotik, in: S. MAJETSCHAK (ed.), Bild-Zeichen, Munich:31–48 ♦ (ed.), 2007, Bilderfragen: Die Bildwissenschaften im Aufbruch, Munich ♦ 2011, An Anthropology of Images: Picture, Medium, Body, Princeton/Oxford ♦ BERLEJUNG, A., 1998, Die Theologie der Bilder: Das Kultbild in Mesopotamien und die alttestamentliche Bilderpolemik unter besonderer Berücksichtigung der Herstellung und Einweihung der Statuen, OBO 162, Fribourg/Göttingen ♦ 2017a, Bibel und Orient, in: W. DIETRICH (ed.), Die Welt der hebräischen Bibel, Stuttgart:17–30 ♦ 2017b, Dimensionen der Herrschaftslegitimität: Ikonographische Aspekte königlicher Selbstdarstellung in den Kulturen der südlichen Levante der Eisenzeit anhand der Bildwerke von Balu^ca, Yarihezer und Askalon, in: C. LEVIN/R. MÜLLER (eds.), Herrschaftslegitimation in vorderorientalischen Reichen der Eisenzeit, ORA 21, Tübingen:147-188 ♦ 2021a, The Reduction of Complexity: The Theological Profile of a Deity and its Iconographic Expression - The God Aššur in First-Millennium B. C. E. Assyria as a Case Study, in: A. BERLEJUNG, Divine Secrets and Human Imaginations, ORA 42, Tübingen:245–284 ♦ 2021b, Images of the Dead - Images for the Living: Life and Death in the Iconography of Ancient Mesopotamia, Egypt and Palestine, in: A. BERLEJUNG, Divine Secrets and Human Imaginations, ORA 42, Tübingen:363-407 ♦ BERLEJUNG, A./ KOHLHAAS, S./STEIN, J., 2018, Katalog der anthropomorphen Masken der südlichen Levante vom präkeramischen Neolithikum B bis zum Beginn der hellenistischen Zeit (9. Jt.-4. Jh. v. Chr.), in: A. BERLEJUNG/ J. FILITZ (eds.), The Physicality of the Other/Die Leibhaftigkeit des Anderen, ORA 27, Tübingen:397–550 ♦ BLANKE, B., 2003, Vom Bild zum Sinn: Das ikonische Zeichen zwischen Semiotik und analytischer Philosophie, Wiesbaden ♦ BONATZ, D., 2002a, Sprache ohne Worte: Aspekte der nonverbalen Kommunikation durch Bilder im Alten Orient, in: D. BONATZ/M. HEINZ (eds.), Bild – Macht – Geschichte, Berlin:137–162 ♦ 2002b, Agens Bild: Handlungszusammenhänge altorientalischer Bildwerke, in: D. BONATZ/M. HEINZ (eds.), Bild -Macht – Geschichte, Berlin:53–70 ♦ BONFIGLIO, R.P., 2016, Reading Images, Seeing Texts: Towards a Visual Hermeneutics for Biblical Studies, OBO 280, Fribourg/ Göttingen ♦ BONFIGLIO, R.P./DE HULSTER, I.J./ STRAWN, B. A., 2015, Introduction: Iconographic Exegesis: Method and Practice, in: R. P. BONFIGLIO/I. J. DE HULSTER/B. A. STRAWN (eds.), Iconographic Exegesis of the Hebrew Bible/Old Testament, Göttingen:19-42 ♦ BOURDIEU, P., 1977 (1972), Outline of a Theory of Practice, Cambridge, U. K. (172003) § 1990 (1980), The Logic of Practice, Stanford et al. (reprint 2006) ♦ 1995 (1984), Sociology in Question, London et al. \blacklozenge 1996 (1992), The Rules of Art: Genesis and Structure of the Literary Field, ²1992 (1990), Stanford ♦ BRUNNER-TRAUT, E., Frühformen des Erkennens: Am Beispiel Altägyptens, Darmstadt ♦ ECO, U., 1976, A Theory of Semiotics, London ♦ EGGLER, J./KEEL, O., 2006, Corpus der Siegel-Amulette aus Jordanien: Vom Neolithikum bis zur Perserseit, OBO.SA 25, Fribourg/Göttingen ♦ EGGLER, J., et al.. 2006. Ikonographie, WiBiLex, www. bibelwissenschaft.de/stichwort/21778/ ♦ FOUCAULT, M., 2002 (1969), The Archaeology of Knowledge, London/New York ♦ FREEDBERG, D., 1989, The Power of Images: Studies in the History and Theory of Visual Response, Chicago ♦ FREVEL, C. (ed.), 2005, Medien im antiken Palästina: Materielle Kommunikation und Medialität als Thema der Palästinaarchäologie, FAT 2.10, Tübingen ♦ GELL, A., 1998, Art and Agency: An Anthropological Theory, Oxford ♦ GLASERSFELD, E. VON, 1987, Preliminaries to Any Theory of Representation, in: C. JANVIER (ed.), Problems of Representation in the Teaching and Learning of Mathematics, Hillsdale, N.J.: http://www.univie.ac.at/constructivism/ 215 - 225, EvG/papers/105.pdf ♦ ²2013 (1997), Wege des Wissens: Konstruktivistische Erkundungen durch unser Denken, Heidelberg & GOMBRICH, E. H., 62004 (1960), Art and Illusion: A Study in the Psychology of Pictorial Representation, BollS 35.5, Hong Kong ♦ HÄNDLER, M., 2015, Was ist ein Bild? Eine Antwort aus semiotisch-konstruktivistischer Perspektive, Medien & Kommunikationswissenschaft 63.4:535–556 ♦ HEINZ, M., 2002, Bild und Macht in drei Kulturen, in: D. BONATZ/M. HEINZ (eds.), Bild – Macht – Geschichte, Berlin:71–94 ♦ HERRMANN, C., 1994, Ägyptische Amulette aus Palästina/Israel, OBO 138, Fribourg/Göttingen ♦ 2002, Ägyptische Amulette aus Palästina/Israel 2, OBO 184, Fribourg/Göttingen♦ 2006, Ägyptische Amulette aus Palästina/Israel 3, OBO. SA 24, Fribourg/Göttingen ♦ VON DEN HOFF, R./ SCHMIDT, S., 2001a, Bilder und Konstruktion: Ein interdisziplinäres Konzept für die Altertumswissenschaften, in: R. VON DEN HOFF/S. SCHMIDT (eds.), Konstruktionen von Wirklichkeit, Stuttgart:11–26 ♦ (eds.), 2001b, Konstruktionen von Wirklichkeit: Bilder im Griechenland des 5. und 4. Jahrhunderts v. Chr., Stuttgart ♦ HÖLSCH-ER, T., 1987, Römische Bildsprache als semantisches System, Heidelberg ♦ 1992, Bilderwelt, Formensystem, Lebenskultur: Zur Methode archäologischer Kulturanalyse, Studi Italiani di Filologia Classica 10:460-484 \$ 2000, Bildwerke: Darstellungen, Funktionen, Botschaften, in: A. H. BORBEIN/T. HÖLSCHER/P. ZANKER (eds.), Klassische Archäologie, Berlin:147–165 ♦ HUSSERL, E., 1980, Phantasie, Bildbewusstsein, Erinnerung: Zur Phänomenologie der anschaulichen Vergegenwärtigungen. Texte aus dem Nachlass (1898-1925), Husserliana XXIII, Den Haag et al. ♦ JÄGER, J., 2005, Geschichtswissenschaft, in: K. SACHS-HOMBACH (ed.), Bildwissenschaft, stw 1751, Frankfurt/Main:185–195♦ JONAS, H., 1961, Homo pictor und die Differentia des Menschen, ZPhF 15.2:161-176 \$ 2010a, Homo pictor: Von der Freiheit des Bildens/Die Freiheit des Bildens: Homo pictor und die Differentia des Menschen (1961), in: D. BÖHLER et al. (eds.), Kritische Gesamtausgabe der Werke von Hans Jonas, vol. 1.1: Organismus und Freiheit: Philosophie des Lebens und Ethik der Lebenswissenschaften, Freiburg:277-303 ♦ 2010b, Der Adel des Sehens: Eine Untersuchung zur Phänomenologie der Sinne (1953), in: D. BÖHLER et al. (eds.), Kritische Gesamtausgabe der Werke von Hans Jonas, vol. 1.1: Organismus und Freiheit: Philosophie des Lebens und Ethik der Lebenswissenschaften, Freiburg:243–267 ♦ 2010c, Kritische Gesamtausgabe der Werke von Hans Jonas, vol. 1.1: Organismus und Freiheit: Philosophie des Lebens und Ethik der Lebenswissenschaften, eds. D. BÖHLER et al., Freiburg ♦ KEEL, O., 1977, Jahwe-Visionen und Siegelkunst: Eine neue Deutung der Majestätsschilderungen in Jes 6, Ez 1 und 10 und Sach 4, SBS 84/85, Stuttgart ♦ 1992, Das Recht der Bilder gesehen zu werden, OBO 122, Fribourg/Göttingen ♦ 1997a, The Symbolism of the Biblical World: Ancient Near Eastern Iconography and the Book of Psalms, Winona Lake ♦ 1997b, Corpus der Stempelsiegel-Amulette aus Palästina/Israel: Von den Anfängen bis zur Perserzeit, Katalog Band I: Von Tell Abu Farağ bis 'Atlit. With Three Contributions by Baruch Brandl, OBO.SA 13, Fribourg/Göttingen \ KEEL, O./SCHROER, S., 2004, Eva - Mutter alles Lebendigen: Frauen- und Göttinnenidole aus dem Alten Orient, Fribourg ♦ KEEL, O./STAUBLI, T., 2001, "Im Schatten Deiner Flügel," Fribourg ♦ KEEL, O./UEHLINGER, C., ⁵2001 (1992), GGG ♦ KNIEPER, T./MÜLLER, M. G. (eds.), 2001, Kommunikation visuell: Das Bild als Forschungsgegenstand - Grundlagen und Perspektiven, Cologne & LOB-INGER, K., 2012, Visuelle Kommunikationsforschung: Medienbilder als Herausforderung für die Kommunikations- und Medienwissenschaft, Wiesbaden♦ MITCHELL, W. J. T., 1994, Picture Theory: Essays on Verbal and Visual Representation, Chicago/London ♦ 2015, Image Science: Iconology, Visual Culture and Media Aesthetics, Chicago/London ♦ MÜLLER, M.G., 2003, Grundlagen der visuellen Kommunikation: Theorieansätze und Methoden, Konstanz ♦ NöTH, W., 2005, Zeichentheoretische Grundlagen der Bildwissenschaft, in: K. SACHS-HOMBACH (ed.), Bildwissenschaft zwischen Reflexion und Anwendung, Cologne:33–44 ♦ 2009, Bildsemiotik, in: K. SACHS-HOMBACH (ed.), Bildtheorien, Frankfurt/ Main:235–254 ♦ 2014, The Growth of Signs, Sign System Studies 42.2/3:172-192, http://www.sss.ut.ee/index. php/sss/article/view/SSS.2014.42.2-3.02/58 PANOFS-KY, E., 1932, Aufsätze zu Grundfragen der bildenden Kunst, Logos 21:103–119 = E. PANOFSKY, Aufsätze zu Grundfragen der Kunstwissenschaft, eds. H. OBERER/E. VERHEYEN, Berlin 1964:85-97 ♦ 1939, Studies in Iconology: Humanistic Themes in the Art of the Renaissance, Oxford ♦ 61994a, Zum Problem der Beschreibung und Inhaltsdeutung von Werken der bildenden Kunst, in: E. KAEMMERLING (ed.), Bildende Kunst als Zeichensystem 1, Cologne:185–206 ♦ 61994b, Ikonographie und Ikonologie, in: E. KAEMMERLING (ed.), Bildende Kunst als Zeichensystem 1, Cologne:207-225 ♦ PEIRCE, C.S., 1983, Phänomen und Logik der Zeichen, stw 425, Frankfurt/Main ♦ 1991, Naturordnung und Zeichenprozeß, stw 912, Frankfurt/Main ♦ ROTH, G., 1987, Erkenntnis und Realität: Das reale Gehirn und seine Wirklichkeit, in: S. J. SCHMIDT (ed.), Der Diskurs des Radikalen Konstruktivismus, stw 636, Frankfurt/Main: 229-255 SACHS-HOMBACH, K. (ed.), 2005, Bildwissenschaft: Disziplinen, Themen, Methoden, stw 1751, Frankfurt/Main 2009 (2005), Bildwissenschaft: Disziplinen, Themen, Methoden, Frankfurt/Main ♦ ²2010, Bildtheorien: Anthropologische und kulturelle Grundlagen des Visualistic Turn, stw 1888, Frankfurt/Main (³2013, Das Bild als kommunikatives Medium: Elemente einer allgemeinen Bildwissenschaft, Cologne & SACHS-HOMBACH, K./SCHIRRA, J. R. J., 2013a, Introduction, in: K. SACHS-HOMBACH/J. R. J. SCHIRRA (eds.), Origins of Pictures, Cologne:9–16 ♦ SACHS-HOMBACH, K./SCHIR-RA, J. R. J. (eds.), 2013b, Origins of Pictures: Anthropological Discourses in Image Science, Cologne & SCHELS-KE, A., 1997, Die kulturelle Bedeutung von Bildern: Soziologische und semiotische Überlegungen zur visuellen Kommunikation, Wiesbaden \blacklozenge ²2004 (1998), Zeichen einer Bildkultur als Gedächtnis, in: K. SACHS-HOMBACH/K. REHKÄMPER (eds.), Bild – Bildwahrnehmung - Bildverarbeitung, Bildwissenschaft 15, Wiesbaden:59–68 ♦ SCHMIDT, S.J. (ed.), 1992, Gedächtnis: Probleme und Perspektiven der interdiszplinären Gedächtnisforschung, stw 900, Frankfurt/Main ♦ SCHOLZ, O.E., ²2004 (1998), Was heißt es, ein Bild zu verstehen?, in: K. SACHS-HOMBACH/K. REHKÄMPER (eds.), Bild - Bildwahrnehmung - Bildverarbeitung, Bildwissenschaft 15, Wiesbaden:105-117 ♦ 32009 (1991), Bild, Darstellung, Zeichen: Philosophische Theorien bildlicher Darstellung, Frankfurt/Main♦ SCHROER, S., 1987, In Israel gab es Bilder: Nachrichten von darstellender Kunst im Alten Testament, OBO 74, Fribourg/Göttingen ♦ SCHROER, S./KEEL, O., 2005–2018, IPIAO 1–4 ♦ SCHUHMACHER-CHILLA, D., 2018, Anthropologische Kunsttheorie, Kunstpädagogische Positionen 42, Hamburg ♦ SCHUSTER, M., ⁵2007 (1992), Wodurch Bilder wirken: Psychologie der Kunst, Cologne ♦ SONESSON, G., 1989, Pictorial Concepts: Inquiries into the Semiotic Heritage and its Relevance to the Interpretation of the Visual World, Malmö ♦ 1993, Die Semiotik des Bildes: Zum Forschungsstand am Anfang der 90er Jahre,

Zeitschrift für Semiotik 15:127–160 ♦ UEHLINGER, C., 1997, Anthropomorphic Cult Statuary in Iron Age Palestine and the Search for Yahweh's Cult Images, in: K. VAN DER TOORN (ed.), The Image and the Book, CBET 21, Leuven:97–155 ♦ (ed.), 2000, Images as Media – Sources for the Cultural History of the Ancient Near East and the Eastern Mediterranean (1st Millennium BCE): Proceedings of an International Symposium Held in Fribourg on November 25–29, 1997, OBO 175, Fribourg/Göttingen♦ 2001, Bildquellen und "Geschichte Israels": Grundsätzliche Überlegungen und Fallbeispiele, in: C. HARDMEIER (ed.), Steine - Bilder - Texte, Arbeiten zur Bibel und ihrer Geschichte 5, Leipzig:25–77 ♦ WEBER, S. (ed.), 1999, Was konstruiert Kunst? Kunst an der Schnittstelle von Konstruktivismus, Systemtheorie und Distinktionstheorie, Vienna ♦ WEIBEL, P., ²2001 (1997), Kunst als soziale Konstruktion, in: A. MÜLLER/K. H. MÜLLER/ F. STADLER (eds.), Konstruktivismus und Kognitionswissenschaft, New York/Vienna:193-208 ♦ WEISSENRIED-ER, A./WENDT, F., 2005, Images as Communication: The Methods of Iconography, in: A. WEISSENRIEDER/ F. WENDT/P. VON GEMÜNDEN (eds.), Picturing the New Testament, WUNT 2.193, Tübingen:3–49 ♦ WIESING, L., 2000, Phänomene im Bild, Munich \ 2005, Artifizielle Präsenz: Studien zur Philosophie des Bildes, stw 1737, Frankfurt/Main \$ 2016, The Visibility of the Image: History and Perspectives of Formal Aesthetics, New York (= Engl. translation of: Die Sichtbarkeit des Bildes: Geschichte und Perspektiven der formalen Ästhetik, Frankfurt/Main/New York 2008) ♦ WINTER, U., 1983, Frau und Göttin: Exegetische und ikonographische Studien zum weiblichen Gottesbild im Alten Israel und in dessen Umwelt, OBO 53, Fribourg/Göttingen.

Angelika Berlejung

Agriculture (ag.) and Agricultural Tools

1. Ag. denotes the production of food (\rightarrow nutrition) and goods through farming. It was the main economic foundation of all societies in the ANE, and most of the population was involved fulltime in ag. While other societies, such as the Phoen., developed other economic branches, including crafts manufacture and \rightarrow trade, the Isr. economy was almost exclusively agricultural (HOPKINS 1985).

2. Palestine is characterized by diverse landscapes with distinct microenvironments (\rightarrow map Agriculture #1–3, col. 3–8). Among these are the coastal plains, wide interior valleys, like the Jezreel and the Jordan Valley, the hill-countries such as the Shephelah and lower Galilee, the highlands of the Upper Galilee, and the central mountains of Judah and Samaria, as well as the deserts of the Negev and the Judean Desert. Jordan is of a similar diversity with the Jordan Valley and a Medit. arable highland plateau in the W and arid regions in the E and S. All these geographical units provide different conditions for food production. Climatic changes in the region are of lesser order beginning in the 3rd. mill. B.C.E., and the climate has not been significantly different since that time. Factors such as geology, topography, and climate forced ancient ag. in the region to take a variety of particular shapes. Developing the technology of ag. enabled the population to settle in inhospitable regions, such as the hill-country and the arid Negev. These areas witnessed repeated settlement and abandonment until the Iron Age. The ecological variance of the land contributed to the variety in cultigens and cultivars that can be divided into general categories such as field crops, fruit trees, vegetables, herbs, and \rightarrow animal husbandry. Food production essentially depended on the terrain, season of the year, and amount of precipitation and the end product was a result of the tools used for cultivation, harvesting, and processing.

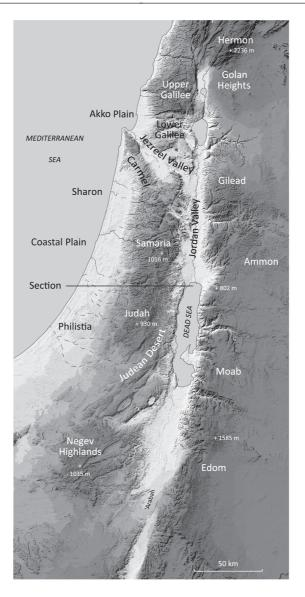
3. Through all of the periods relevant in this discussion, the crops produced included mainly grain, such as wheat and barley. Vegetables and fruits were grown, as well as grapes (\rightarrow viticulture) and olives (\rightarrow oil). Livestock consisted mainly of sheep and goats and, to a lesser extent, cattle (KING/STAGER 2001:85–107).

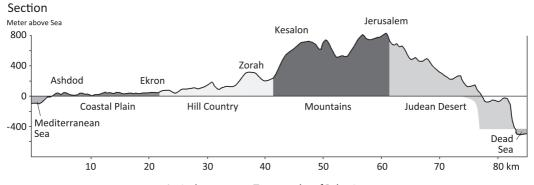
4. After the major developments of food production during the Neolithic period and through the EBA, there were few innovations in ag. and animal husbandry between the LBA and the Hell. period. The major changes in food production in these periods concern mainly the social and economic organization, the agricultural development of certain areas, and the technical improvements of \Rightarrow tools. Arch. evidence for ancient ag. is dis-

cussed in terms of land-use, climatic conditions, water and soil conservation (> water management), as well as agricultural technology and strategies. Although there is little direct arch. evidence for ancient land-use, countrywide insight is provided by ethno-arch. studies and the investigation of hist. sources, such as Ottoman tax registers of the 16th cent. C.E. and \rightarrow village surveys during the British mandate period; these provide material for comparisons with earlier periods. Regional evidence is provided by the construction of agricultural installations. Terraces, cisterns, field walls, storage pits (\rightarrow stock), rock-cut installations, such as wine or olive presses and other structural remains, mark ancient agricultural activity areas in the landscape. Studying such remains in the landscape is part of a particular arch. approach called landscape archaeology (GIBSON 2001). Land-use around settlements seems to follow a traditional pattern still in use during the Ottoman period. \rightarrow Gardens and labor intensive horticulture with some form of irrigation (HOPKINS 1985:186) was practiced directly around the village, while unirrigated grain fields were located in a radius of approximately 2-3 km around the village. The village livestock grazed in a radius of 3-5 km around the settlement, if natural feed was available on the slopes of nearby hills and mountains (PORTUGALI 1987). The physical remains of ancient cultivated plants or animal bones and the remains of ancient agricultural tools provide arch. evidence for agricultural strategies. Among the tools were iron tools, such as plows, sickles, and hoes (HOPKINS 1985:217-223; MCNUTT 1990; WALDBAUM 1978).

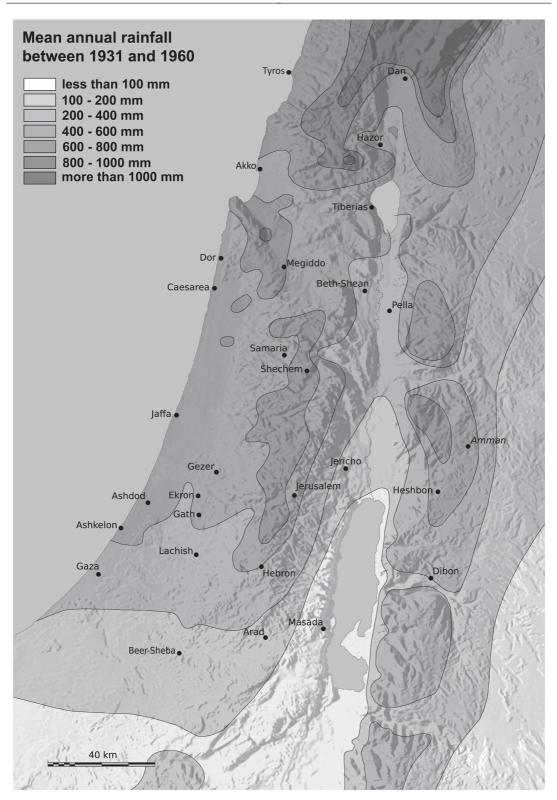
4.1. The basic means of production is on arable land. Land tenure is, thus, of outstanding importance. For the reconstruction of land tenure during the LBA, we are dependent mainly on the texts from Ugarit and Alalakh. Land tenure, here, was described as a state sector with royal estates and as a rural sector of free landholding by rural communities (HELTZER 1976). Recently, this view has been refuted and denounced as a "Two-Sector Model" (SCHLOEN 2001:221-254). Schloen argues for a hierarchy of households with the royal household of the \rightarrow palace being the ultimate household, which dominated the economy of states such as Ugarit or Alalakh. Schloen's patrimonial household model, which is not widely accepted, acknowledges a strong and self-sufficient village community, but postulates that the king had supreme rights over all the land in his kingdom (MCGEOUGH 2007:83).

4.2. During the Iron Age, the central hill-country was (re-)settled. As portrayed in the OT (Josh 17:18) and indicated by arch. remains



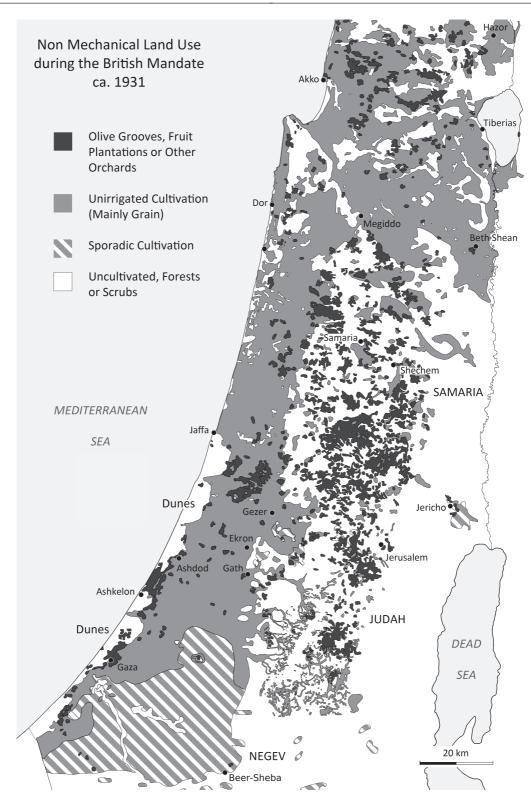






6

Agriculture map #2: Mean annual rainfall between 1931 and 1960.



7

Agriculture map #3: Non mechanical land use during the British Mandate ca. 1931.

(DEVER 2003), the Isr. settlement saw its beginning in an environment that is rocky, has steep slopes, and, at the time, was thickly forested. By adapting their strategies to this environment and introducing new agricultural methods, the new settlers were able to eke out a living to sustain themselves (BOROWSKI 1987:15-18). Although terracing of hill slopes was not a new method, the settlers of the Palest, hill country utilized it as a strategy to gain a foothold in this region. Terracing provides small, levelled plots that enable planting not only of fruit trees but also of field crops and vegetables. The process involves construction of relatively low wall and filling the area behind with soil imported from elsewhere (BOROWSKI 1987:fig. 1; RON 1966; STAGER 1975). The construction and maintenance of terraces is a group effort and cannot be accomplished by individuals. The popularization of terracing in the Palest. hillcountry secured it for the Israelites, who flourished there until the demise of the Kingdoms of Israel and Judah. Remains of these terraces can be still observed in many parts of the country. During Iron Age I, numerous storage pits characterize the small villages of the hill-country. Such grain storage would have been made in the open without any attempt to hide the grain from tax collectors. This type of storage and the remote location of Proto-Isr. villages in the highlands may suggest that landholding was, in these rural communities, free of royal supreme domination. There was also Iron Age settlement in inhospitable regions, specifically the Negev, where a specific technique of runoff irrigation ag. was developed (BOROW-SKI 1987:18-20). This method, which was introduced in Palestine during Iron Age II, involves the development of \rightarrow water management systems, which collect runoff rainwater and direct it by small dams, channels, and low walls to pools, cisterns, and agricultural plots. This water was used for human and animal consumption and for irrigating, by flooding fields and orchards (including vineyards). Having runoff water directed to the fields provided them with a new layer of topsoil, thus, also fertilizing them. Estates, maybe magôm in Hebr., became increasingly a typical phenomenon in ancient Israel, and there is arch. evidence for estates during the Achaemenid and Hell. periods (TAL 2006:116-137). Agricultural work is seasonal and involves ground preparation, planting, maintenance, harvesting, and processing. Bibl. references allude to the different agricultural activities, but they are not presented in order; thus, one cannot tell which activity was performed at what time. Archaeology has provided us, however, with an inscribed object, referred to as the "Gezer Calendar" (ALBRIGHT 1943b; CROSS/FREEDMAN

1952:45), which can clarify, when interpreted correctly, the order of most of the agricultural activities. The document is an inscription dated to ca. 925 B.C.E. and contains seven lines:

1) two months of ingathering/two months 2) of sowing/two months of late planting;

3) a month of harvesting flax (or weeding); 4) a month of barley harvesting;

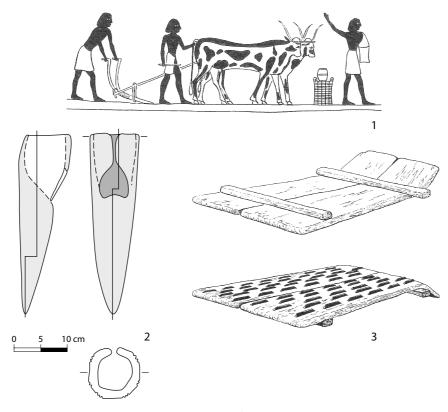
5) a month of harvesting and (measuring?);6) two months of grape harvesting;

7) a month of ingathering summer fruit.

Four periods last two months each; four periods last one month each; a total of 12 months (for details, see BOROWSKI 1987:31–44).

During Iron Age I, plow-points were made of bronze or iron, but, as time went on, iron plowpoints became the norm (BOROWSKI 1987:48-51; MCNUTT 1990; WALDBAUM 1978) (→ fig. Agriculture #1:2, col. 11). All parts of the plow, except for the plow-point, were made of wood. In places too small for the use of a plow, a hoe was used for tilling. Arch. evidence for bronze plows was found in Beth-Shean (JAMES 1966:fig. 103:3), Tell Beit Mirsim (ALBRIGHT 1943a:32-33, pl. 62:1, 4) (both Iron Age I), and at Beth-Shemesh in Iron Age IIA levels (GRANT/WRIGHT 1938:pl. 13:74; 1939:153). Iron plows increasingly replaced bronze ones during Iron Ages I and IIA (WALD-BAUM 1978:27). Examples from these periods were found in Tell el-Ful (ALBRIGHT 1924:17; SIN-CLAIR 1960:47, pl. 19A), Khirbet Raddana (HOP-KINS 1985:220; cf. WALDBAUM 1978:25), Tell Jemmeh (PETRIE 1928:pls. 26:3, 46:5), Beth-Zur (SELLERS 1933:67, fig. 64), and Taanach (TT91, TT132, TT820; FRICK 2000:156-158). Other iron tools that were used in ag. include a steel pick found at Har Adir (DAVIS et al. 1985). During Iron Age IIB, the iron plow was dominant (Tell Beit Mirsim: ALBRIGHT 1943a:32-33, 78, pl. 61:1-4, 14-15; Tel Beer-Sheba: BEIT-ARIEH 1973; LUPU 1973; Bethel: KELSO 1968:88; Megiddo: LAMON/ SHIPTON 1939:130, fig. 193; LOUD 1948:pl. 81:2; Gezer: MACALISTER 1912c:pl.128:1-3; Tell en-Nasbeh: McCown 1947:255, pl. 96:1-5; Lachish: TUFNELL 1953:388-389, pl. 61:1, 3, 4). The well preserved iron plow from Tel Beer-Sheba weighs 2.8 kg and is 35 cm long (LUPU 1973). A plow dating to Iron Age IIC was found at Ekron (Tell Migne) Stratum IB dated to 604 B.C.E. (KING/ STAGER 2001:93, fig. 3:36). A painting in a grave at Beni Hasan shows a plow dragged by oxen $(\rightarrow$ fig. Agriculture #1:1, col. 11) (for plows in Mesopotamia, see ANEP:84-88, 91). There are, however, no images of plows from ancient Palestine.

Botanical remains of grain found in excavations consist mainly of wheat and barley. They were harvested in the spring: barley in April (Gezer



11

Figure Agriculture #1: 1) Plowing scene, Beni Hasan (12th Dyn.); 2) Plow share, Tell es-Seba^c (Iron Age II); 3) Traditional threshing sledge.

Calendar: yrh qsr ś'rm), and wheat in May (yrh qsr [wkl?]). Harvesting was done with sickles (for ethnographic evidence, see DALMAN 1933:19-44). Sickles with flint blades were used throughout the Bronze Age and the early Iron Age until the 11th/9th cent. B.C.E. (ROSEN 1997:111-112). There is little arch. evidence for bronze sickles (LOUD 1948:pl. 179:29); iron sickles were apparently more common (LAMON/SHIPTON 1939: pl. 84:1-12; MACALISTER 1912c:pls. 94:17, 96:6, 7, 128:13; PETRIE 1928:pl. 27; YADIN et al. 1960: pl. 65:3–6). Separation of the grain from the stalk was done by threshing and winnowing, both of which were complex activities. Threshing of cereals could be accomplished in more than one way. Since such sledges were made of wood, we do not have any arch. evidence for them. Modern threshing sledges are constructed of two or three wooden planks furnished with pcs. of sharp flint, basalt, or metal blades embedded in the underside $(\rightarrow$ fig. Agriculture #1:3). There is no arch. evidence for such flint blades during the LBA or the Iron Age. The flint blades that were found from these periods are exclusively sickle blades (\rightarrow tools/ ground stone). Iron blades in threshing sledges, however, are mentioned in the HB (Am 1:3). Another way of separating the grain from the stalk was by having a group of animals tread over the flat-lying stalks (for details, see BOROWSKI 1987: 63-64). Winnowing, which is the activity of separating the grain from the straw and chaff, was done with the help of the wind. Thus, the threshing floor was located at a spot where wind currents were available for this chore. There is, however, no clear arch. evidence for threshing floors. Storage facilities for grain were varied and can be sorted according to purpose and ownership, which can be defined as private or public. The most common private storage facility was the stone-lined pit or simple earth pits that are ubiquitous during Iron Ages I-II and can be found in every village and town in close proximity to domestic structures where grain was stored in bulk (CURRID/GREGG 1988). Another common private facility was the storeroom located in each \rightarrow house where grain was stored in jars. This facility was used also for storage of other commodities, such as wine and oil, in jars (see below). A second autumn planting season (yrhw lqš), from mid-December to mid-February, was devoted to sever-

al kinds of legumes; at this time, flax (pišta) and some vegetables were also planted. When it comes to the cultivation of vegetables in bibl. times, very little is known archaeologically. Because of their nature, they are hardly represented in the arch. record. The period for planting vegetables ran into the spring planting of field crops, which included sesame and millet (dohan). \rightarrow Spices were among other cultigens cultivated by the Israelites, and these included black cumin (Nigella sativa; qeṣaḥ), cumin (Cuminum cyminum; kammon), and coriander (Coriandrum sativum; gad) (BOROW-SKI 1987:97-98). Large centers of olive oil production were excavated at Beth-Shemesh, Tel Batash (Timna), Tel Migne (Ekron), and elsewhere (BOROWSKI 1987:figs. 19-22). Public storage facilities were owned by the central government and probably also cult centers and were used for the collection of taxes and distribution of payments. These facilities included large stone-lined silos (as the one in Megiddo), tri-partite pillared store-houses (in Tel Beer-Sheba and Hazor), and domed granaries (in Tell Jemmeh). The collection and distribution of agricultural produce are documented on ostraca from Samaria and Arad.

4.3. Ag. during the Bab.-Pers. period was practiced, in principle, just as in the preceding Iron Age. One of the major differences could have been the form of land tenure with an increasing number of private and royal estates (PASTOR 1997:12–13). A Pers. period plowshare and plowrings all made of iron are reported from Nahal Tot Site VIII (ALEXANDRE 2006:fig. 54:1–4). Large brick-lined grain storage pits were constructed at Tell el-Hesi in the late Pers. period and probably served as a military depot (FARGO 1993:634).

4.4. Most of the arch. evidence for rural settlement during the Hell. period comes from estates and not from village communities (TAL 2006:116–137). The establishment of Hell. empires in the Levant caused further expropriation and redistribution of arable land to people loyal to the Seleuc. government, whose land confiscation may have been one of the reasons for the Maccabean Revolt (PASTOR 1997; TCHERIKOVER 1961:194–195). Four iron plowshares were found in a Hell. storage cache at Sha'ar ha-'Amaqim (SEGAL/NAOR 1989:431, 433–434).

5. Beginning in the 3rd mill. B.C.E. and continuing through the 1st mill. B.C.E., ag. in ancient Palestine changed very little. Food production resembled greatly the agricultural practice throughout the Eastern Medit., with its focus on wheat, barley, olives, grapes, and an animal husbandry based mainly on sheep and goats. Changes concerned primarily the social organization of food production and technological improvements,

which are noticeable mainly in the transition from the Pers. to the Hell. period.

6. The ancient Isr. rural community, free of supreme royal domination, is well reflected in 1 Sam 8:11-18. The actual landholder was, according to the HB, the bet-'ab, the extended family. The *mišpaḥa*, the "clan" or lineage of the ancient Isr. society, was a protective association of the extended families and, among other things, responsible for redeeming land that kinsmen had lost because they had become poor and needed to sell it (HOPKINS 1985:257-258). Expropriation or selling of land was considered inappropriate (1 Kgs 21). Since the late 8th cent. B.C.E., evidence exists for larger estates in the hands of wealthy families, which were buying land from small landholders (Isa 5:8-10; Mic 2:2) (PREM-NATH 1988). According to the Bible, sowing field crops involved plowing (hariš) and was done in the autumn, from about mid-October to mid-December (Gezer Calendar: yrhw zr'). During this period, cereals, such as wheat (hitta, Triticum) and barley (se'ora, Hordeum), were sown by broadcasting (hps, zrq) and covered by plowing over with a scratch plow (mahareša, 1 Sam 13:20), which was drawn by one or two animals (semed = pair), either donkeys or, more likely, oxen $(\rightarrow \text{ fig. Agriculture #1:1, col. 11})$ (for ethnographic evidence, see SCHUMACHER 1889). The Bible has a strict prohibition against the use of an ox and a donkey in the same team (Dt 22:10). This prohibition follows the one that does not permit sowing or planting different kinds of seeds in the same plot (Dt 22:9). In places too small for the use of a plow, a hoe (ma^cder) was used for tilling (Isa 7:25). Reaping could be done by hand without tools just by pulling the whole stalk, or with a sickle (maggal, Joel 4:13; hermeš, Dt 16:9). During the seventh year, the land was supposed to lie fallow, unplowed and unused, during which the fruits of the fields were left for the poor and wild animals. This practice of soil conservation included also vineyards and olive groves (Ex 23:10-11). Any sheaf that was forgotten overnight in the field was left for the poor (Dt 24:19). According to Lev 19:9; 23:22, "When you reap the harvest of your land, you shall not reap to the very edges of your field," thus providing the poor with another source of livelihood.

The threshing floor (*goren*) was an even, sometimes artificially flattened, area (Jer 51:33) that was outside of the settlement (2 Sam 24:16) or near the city \rightarrow gates (2 Kgs 22:10; Jer 15:7) (SMITH 1946). The threshing floor was sometimes the property of a family (2 Sam 6:6; 24:16), but, in most cases, it was probably owned by the village community (DALMAN 1933:fig. 12). The most 15

common way to thresh was apparently to use a threshing sledge (morag, 2 Sam 24:22; Isa 41:15; or harus, Isa 28:27; 41:15) (SALONEN 1968:170-177), some of which were equipped with iron blades (Am 1:3). Winnowing had to be done when the right wind (strength; direction) was available, which might have been at night (Ruth 3:2). Using a wooden pitchfork (mizreh, Jer 15:7), the winnower would throw in the air the threshed mixture of straw and grain (ANEP:122). The grain, being the heavier, would fall first followed by straw and finally chaff. One more time, the grain would be thrown in the air with a wooden shovel (rahat, Isa 30:24) for a second cleaning by the wind. This was followed by a final cleaning by sieves with different hole-sizes (kebara, Am 9:9; napa, Isa 30:28). The final product, the clean grain (bar), was stored in different storage facilities depending on its purpose. The same was true for the by-products (straw, chaff, etc.). Bibl. references and arch. finds indicate that other field crops cultivated in ancient Palestine included legumes such as the broad bean (Vicia fava; pol), lentils (Lens culinaris; 'adašim), bitter vetch (Vicia ervilia), chickpea (Cicer arientum; hamis?), pea (Pisum sativum), and fenugreek (Trigonela graecum). In addition, flax (Linum usitatissimum; pišta) and sesame (Sesamum indicum; nisman?) were grown; the former for production of textiles, belts, and wicks, and the latter for consumption as seeds or for making oil.

The two most intensively cultivated fruit-bearing trees were grapevines and olive trees. The grapevine (Vitis vinifera; gepen) was well suited to the hill-country and the Shephelah of both Judah and Israel. The importance of this branch of ag. to the economy of ancient Israel is well attested in its inclusion in the list of major agricultural resources in Dt 8:8. Grapevines were planted in vineyards, in mixed groves (Cant 6:11), or as individual plants close to the house (Ps 128:3) $(\rightarrow$ viticulture). There were different varieties of vines (śoreq, boqeq, Hos 10:1; śibma, Isa 16:8-9) that yielded either white or red grapes, and they could be either trained to climb on a trellis or other trees, or to spread on the ground. Vines trained to climb on a trellis are well illustrated in Eg. \rightarrow tomb paintings (BOROWSKI 1987: fig. 18); vines spreading on the ground appear in Sennacherib's reliefs depicting the \rightarrow siege of Lachish (USSISHKIN 1982). To protect the vineyard, the owner surrounded it with a fence that no doubt utilized the stones that were cleared from the plot of land. A \rightarrow tower was also built to protect the vineyard and to house the workers during work seasons. Because of the nature of grapes that did not allow their transport over long distances (\Rightarrow trade), a winepress (yeqeb) was hewn in the rock at close proximity to the vineyard. In the hill-country, the terraced slopes provided the needed areas for planting vineyards (and other orchards and groves). Harvesting the grapes (zamir), that is, cutting the bunches off the vine, was done with a knife (mazmera) that was used for pruning as well. Besides eating fresh grapes, the main product of the vine was wine; however, grapes were used to make other products such as raisins that could be pressed into cakes, and could be boiled down to make syrup (Arab. dibs). Making wine was a happy occasion accompanied with singing and music playing (Isa 6:10) (for a detailed study of wine making see WALSH 2000). Eg. tomb paintings illustrate the process very well (ANEP:fig. 90); the grapes were gathered and crushed in a press, which ideally was close to the vinevard. The basic structure of the press included a treading floor and a collection vat. Olives (Olea europaea; zayit) were grown for their oil (Dt 8:8; Judg 9:8-9) and were a very important crop (see \rightarrow oil). Olive oil was used in cooking, lighting, \rightarrow medicine, \rightarrow cosmetics, etc.; and was used to pay taxes. It was an important commodity that played an important role in short and long distance trade. Large quantities of oil could be produced only by applying weight either on the cracked olives, which were collected in \rightarrow baskets and placed on a collection vat, or on a flat stone with a groove around it to direct the oil into a collection vessel. During Iron Age II, an improvement of this method was introduced that allowed producing much greater quantities of oil. This innovation is known as the "Beam Press." Instead of applying weight directly on the baskets holding the cracked olives, a heavy beam was placed on top of the baskets with one of its ends placed in a niche in a wall and heavy stone weights (\rightarrow scales) attached to the other end. The leftovers from this process were used as animal feed, kindling, and fertilizer. In addition to grapes and olives, other native fruit trees were cultivated in Palestine, as is known from bibl. references but not well identified (\rightarrow forest). Because no sugar was available, honey and dates were used to sweeten food. Dates were also processed into a thick syrup referred to in the Bible as debaš ("honey," Ex 3:8; Dt 8:8; \rightarrow apiculture).

Several factors contributed to high or low crop yields. Low yields were caused by pests (e.g., locusts, mice, and worms), diseases, and other natural causes (e.g., drought and hail). On the other hand, crop yields could be improved by keeping proper agricultural practices such as pruning and fertilizing. Other methods included fallowing; however, there is no record indicating how closely this practice was observed. One can assume that

Bibl. references to vegetables are very few. Only once, are they enumerated and, even then, the reference is to the situation in Egypt rather than in Palestine. In the desert, the Israelites bemoan: "We remember ... the cucumbers, the melons, the leeks, the onions, and the garlic" which they had in Egypt (Num 11:5; see also Dt 12:10-11). The possible reason for this verbal scarcity might be the Isr. low regard for vegetables as exemplified in the proverb "Better is a dinner of vegetables where love is than a fatted ox and hatred with it" (Prov 15:17). Nevertheless, according to Isa 1:8, cucumbers were grown in a special field (miqša). Furthermore, many kings had gardens and the well-known Naboth incident was caused by King Ahab's desire to have "a vegetable garden" near his house (1 Kgs 21:2).

7. ALBRIGHT, W.F., 1924, Excavations and Results at Tell el-Fûl (Gibeah of Saul), AASOR 4, New Haven ♦ 1943a, The Excavation of Tell Beit Mirsim, vol. 3: The Iron Age, AASOR 21, New Haven ♦ 1943b, The Gezer Calendar, BASOR 92:16–26 ♦ ALEXANDRE, Y., 2006, Nahal Tut (Site VIII), 'Atiqot 52:131–189 ♦ BEIT-ARIEH, I., 1973, An Iron Plough-Share, in: Y. AHARONI (ed.), Beer-Sheba 1, Monograph Series of the Institute of Archaeology, Tel Aviv University 2, Tel Aviv:43-44 ♦ Bo-ROWSKI, O., 1987, Agriculture in Iron Age Israel, Winona Lake ♦ CROSS, F.M., JR./FREEDMAN, D.N., 1952, Early Hebrew Orthography, New Haven ♦ CUR-RID, J. D./GREGG, J. L., 1988, Why Did the Early Israelites Dig All Those Pits?, BAR 14.5:54–57 ♦ DALMAN, G., 1933, Arbeit und Sitte in Palästina, vol. 3: Von der Ernte zum Mehl, SDPI 6, Gütersloh ♦ DAVIS, D., et al., 1985, A Steel Pick from Mount Adir in Palestine, JNES 44:41-51 ♦ DEVER, W. G., 2003, Who Were the Early Israelites and Where Did They Come From?, Grand Rapids/Cambridge, U.K. ♦ FARGO, V., 1993, Hesi, Tell el-, NEAEHL 2:630–634 ♦ FRICK, F.S., 2000, Tell Taannek 1963-1968, vol. 4.2: The Iron Age Cultic Structure, Publications of the Palestinian Institute of Archaeology, Birzeit & GIBSON, S., 2001, Agricultural Terraces and Settlement Expansion in the Highlands of Early Iron Age Palestine, in: A. MAZAR (ed.), Studies in the Archaeology of the Iron Age in Israel and Jordan, JSOT.S 331, Sheffield:113–146 ♦ GRANT, E./WRIGHT, G.E., 1938, Ain Shems Excavations, vol. 4: Pottery, BKS 7, Haverford ♦ 1939, Ain Shems Excavations, vol. 5: Text, BKS 8, Haverford ♦ HELTZER, M., 1976, The Rural Community in Ancient Ugarit, Wiesbaden ♦ HOPKINS, D. C., 1985, The Highlands of Canaan: Agricultural Life in the Early Iron Age, Decatur ♦ JAMES, F., 1966, The Iron Age at Beth Shan, Museum Monograph, Philadelphia 🔶 KELSO, J.L., 1968, The Excavation of Bethel (1934-1960), AASOR 39, Cambridge, Mass. ♦ KING, P.J./ STAGER, L.E., 2001, Life in Biblical Israel, LAI, Louisville ♦ LAMON, R.S./SHIPTON, G.M., 1939, Megiddo

[I], OIP 42, Chicago ♦ LOUD, G., 1948, Megiddo II, OIP 62, Chicago ♦ LUPU, A., 1973, Metallurgical Analysis and Manufacture of the Iron Plough-Share, in: Y. AHA-RONI (ed.), Beer-Sheba 1, Monograph Series of the Institute of Archaeology, Tel Aviv University 2, Tel Aviv: 45–46 ♦ MACALISTER, R. A. S., 1912a–c, The Excavation of Gezer, 1902–1905 and 1907–1909, 3 vols., London ♦ MCCOWN, C.C., 1947, Tell en-Nașbeh 1, Berkeley 4 MCGEOUGH, K., 2007, Exchange Relationships at Ugarit, ANES Suppl. 26, Louvain ♦ MCNUTT, P.A., 1990, The Forging of Israel, SWBAS 8/JSOT.S 108, Sheffield ♦ PASTOR, J., 1997, Land and Economy in Ancient Palestine, London ♦ PETRIE, W. M. F., 1928, Gerar, BSAE 43, London ♦ PORTUGALI, Y., 1987, Construction Methods, Architectural Features and Environment, in: A. BEN-TOR/Y. PORTUGALI (eds.), Tell Qiri, Qedem 24, Jerusalem:132–138 ♦ PREMNATH, D. N., 1988, Latifundialization and Isaiah 5.8–10, JSOT 40:49–60 \$ RON, Z., 1966, Agricultural Terraces in the Judean Mountains, IEJ 16:33-49, 111-122 ROSEN, S.A., 1997, Lithics after the Stone Age, Walnut Creek ♦ SALONEN, A., 1968, Agricultura Mesopotamica nach sumerisch-akkadischen Quellen, Helsinki ♦ SCHLOEN, J. D., 2001, The House of the Father as Fact and Symbol, SAHL 2, Winona Lake SCHUMACHER, G., 1889, Der arabische Pflug, ZDPV 12:157–166 ♦ SEGAL, A./NAOR, Y., 1989, Four Seasons of Excavations at a Hellenistic Site in the Area of Kibbutz Sha'ar Ha-Amakim, in: D. H. FRENCH/C. S. LIGHT-FOOT (eds.), The Eastern Frontier of the Roman Empire, BAR IS 553, London:421-435 SELLERS, O.R., 1933, The Citadel of Beth-Zur, Philadelphia ♦ SINCLAIR, L. A., 1960, An Archaeological Study of Gibeah (Tell el-Fûl), AASOR 34/35, New Haven:1–52 ♦ SMITH, S., 1946, The Threshing Floor at the City Gate, PEQ 78:5–14 ♦ STA-GER, L. E., 1975, Ancient Agriculture in the Judean Desert: A Case Study of the Buqê^cah Valley in the Iron Age, Unpublished Ph.D. Dissertation, Harvard University, Cambridge, Mass. § TAL, O., 2006, The Archaeology of Hellenistic Palestine, Jerusalem (Hebr.) ♦ TCHE-RIKOVER, V., 1961, Hellenistic Civilization and the Jews, Philadelphia \ TUFNELL, O., 1953, Lachish (Tell ed-Duweir) 3, London ♦ USSISHKIN, D., 1982, The Conquest of Lachish by Sennacherib, Monograph Series of the Institute of Archaeology, Tel Aviv University 6, Tel Aviv VALDBAUM, J.C., 1978, From Bronze to Iron, SIMA 54, Göteborg \ WALSH, C.E., 2000, The Fruit of the Vine, HSM 60, Winona Lake ♦ YADIN, Y., et al., 1960, Hazor II, Jerusalem.

Oded Borowski

Altar/s (al./als.)

1. An al. is a common feature in a temple $(\Rightarrow$ sanctuary); it is the place of cultic encounter with the deity, even where there is no temple (GALLING 1937:13). The origin of the term al. can be traced back to the Lat. word *altare*, derived from *adolere*, meaning "to burn," as well as to the broader term *ara* from *areo* also meaning "to burn." Consequently, the Rom. al. was defined as an area of fire or sacrificial hearth. In Hebr., the word *mizbeah*, denoting al., is a formation from the root *zbh* meaning "to slaughter." The connection between the als. mentioned in Ancient Near

Eastern texts (e.g., textual sources from Ugarit or the OT) and excavated al.-like installations, is widely discussed (ZWICKEL 1990; ZEVIT 2001: 276–298), but difficult to prove (DAVIAU 2007: 125).

The arch. evidence for als. in the strict sense, used for sacrificial burning and/or ritual slaughter, is quite limited. In arch. lit., a generally accepted definition for 'altar' does not exist and the term is used for a very heterogeneous group of mostly block-formed structures and objects (Galling 1925; Reichert 1977; Gadegaard 1978; BERGQUIST 1993:29). The term includes transportable objects like the small, several centimeters high als., such as those from Tell Jemmeh (ZWICKEL 1990:62-109; HASSELL 2005), Babylon (CHOLIDIS 2008), as well as the nearly 2.20 m wide al. at Arad (HERZOG/AHARONI/ RAINEY 1987:33; HERZOG 2002:53) or the almost 3 m high stepped stone al. topped by horns of consecration in Myrtou-Pigades on Cyprus (DU PLAT TAYLOR 1957; WEBB 1977:114; HITCHCOCK 2008). Along with als. for sacrificial slaughtering and burning of animals, installations for burning incense, offering food or liquids are labelled as als. in the lit. (ALBERTZ/SCHMITT 2012:70). Als. were used as fixed ritual installations and as portable objects in public and private settings, as well as in funerary contexts.

Since the Chalc., block- and tower-shaped installations as well as depictions in fine art, often in glyptic \rightarrow iconography, are frequently interpreted or named as als., such as horned objects on the \rightarrow seals of Tepe Gawra Levels XII–XIA (DIAMANT/ RUTTER 1969:171, fig. 35). Built als. can be related to \rightarrow cultic equipment in the form of terracotta stands intended for libations, incense burning, etc. and used during offering rituals for and before the gods. Deposits within built als. are well attested in the 3rd mill. in Mesopotamia (BJORK-MAN 2008).

Dedicatory inscriptions indicate that an al. could also be a \rightarrow votive. In a MBA \rightarrow mural painting from Mari two libation stands are placed before the al. The king is sacrificing a liquid on a stand as well as on an al. to the moon god Sin (PARROT 1958:pl. 17). LBA reliefs at the sphinx gate of Alaca Höyük depict a large al. between a bull image of the god and the worshiping king (IPIAO 3:no. 888). A LBA basalt stone al. from Alalakh seems to be related to the nearby excavated ancestor statue of the enthroned king Idrimi (IPIAO 3:no. 965).

2.-3. In the Mesop. world the al. built of stone, brick, or earth belongs to the architectural features of rel. spaces, mostly found inside or in front of temple areas and sanctuaries. Their exact func-

tions are largely unknown; in a few cases they can be associated with incense and libation rituals (ŁAWECKA 2018). In Bab. temples, prepared food was presented to the deity on portable tables and stands (SEIDL 2003–2005); therefore, there were no permanently built sacrificial als. for burnt-animal sacrifices and ritual slaughter (SALLABERGER 2013:40). Als. made of mudbrick were reconstructed in the streets and in front of the temples of Babylon (UNGER 1928). Neo-Ass. reliefs depict al.-like structures in a natural environment, on top of a hill or near a spring (BARNETT 1976: 41, pl. 23).

An al. is shown on a relief of the time of Ashurbanipal (668-631 B.C.E.). It seems to have been built in what is poss. a processional street in front of a figurative stela beside a small temple (ORTH-MANN 1985:324, pl. 240). A Neo-Ass. four-horned limestone al. from the Nabû-Tempel in Nineveh used for burning incense shows similarities with Iron Age II single block/shaft, horned als. from Palestine (THOMPSON/HUTCHINSON 1929: pl. 56:335; GITIN 2002:110). Most of the al.-like structures in the Ass.-Bab. sanctuaries have to be interpreted as a base to carry a divine symbol (or idol), like the one of Tukulti-Ninurta I (1244-1208 B.C.E.) found in the Ishtar-Temple at Assur (ORTH-MANN 1985:309, pl. 195; FRANKFORT 1996:132, fig. 149) and not as a platform for offerings.

A unique large bronze plate dated to the 13th/ 12th cent. B.C.E. from the acropolis of Susa was interpreted as an al.-table. The 1.58 m long and 0.71 m wide plate was originally fixed to a wall, with five partly preserved human figures, probably goddesses, supporting the freestanding sides. In their hands they hold water-gushing vases, their backs leaning against snakes (AMIET 1966: 383; PORADA 1985:pl. 292a). A three dimensional bronze object $(0.6 \times 0.4 \times 0.1 \text{ m})$, probably illustrating a sunrise ritual, with an inscription of Shilhak-Inshushinak (12th cent. B.C.E.) is also known from Susa (HARPER/ARUZ/TALLON 1992: 137–141). The ceremony, depicting two kneeling naked priests, takes place between stepped rectangular buildings or installations, perhaps two facing als., and conical objects reminding of the al.like constructions before the temple entrance of Choga Zambil (PARROT 1957:79-83; AMIET 1966: 392; PORADA 1985:pl. 292b).

4. Archaeologically, two types of als. were distinguished in Syro-Palestine: (4.1.) the large sized constructed al. and (4.2.) the small, monolithic moveable al. The latter can occur with decorated and undecorated cult stands, stepped house-shaped als. and cultic furniture often interpreted as incense- or libation-als. in the Syro-Mesop. world (\Rightarrow cultic equipment).

Indices

1. Personal Names

Aamu (nomads) 376 Aaron 78; 257; 487; 567; 707; 1144 Abel 229 Abijam XXV Abimelech 651; 778; 784 Abner 1138 Abraham LVI; 394; 567; 621; 668; 962; 1108 Absalom 387; 394; 778 Achish LI; 527 Adad-narari III XXV; XLVIII Adamnanus 582 Adon of Ekron 60 Agbar V 63 Ahab XXIV-XXVI; XLV-XLVI; 17; 105; 126; 142; 163; 321; 390; 728; 731; 801 Ahasuerus 204 Ahaz XXV Ahaziah XXV Ahiram 205; 310; 424; 484 Ahmose 1076 Alexander Jannaeus LIII; 264; 355; 1031; 1119 Alexander the Great XIX; XXVIII; LII-LIII; 124; 262; 264; 269; 391; 406; 673; 876; 878; 957; 1048; 1122; 1137 Amaziah XXV; XLVIII Amen-em-Apt 825 Amenhotep I XXI Amenhotep II 446; 1127 Amenhotep IV 57 Amenophis III 185; 966 Amminadab II 1095 Ammisaduqa XXI Amon XXV; 979 Amos 105; 296; 315; 554; 915 Anani(ah) family 61 Anastasi (papyrus) 122; 1047 Andrew 278 Ankh-mahor 607 Antiochus IV Epiphanes 911 Aqhat 57; 907; 1127 Araras 1034; 1037 Archelaus 1119 Archestratos of Gela 273 Aristeas 54; 1152 Arsames LIX; 61 Arsinoe 920; 947 Artaxerxes 320; 1160 Asa XXV; 305; 713; 1031 Asclepius 607

Aseneth 278 Ashurbanipal XXV; 27; 57; 117; 124; 252; 313; 319; 321; 410; 412; 417; 532; 561; 580; 874; 962; 979; 1032; 1132-1133; 1135 Ashurnasirpal I 116 Ashurnasirpal II 84; 123; 319; 322; 872; 874; 877; 1132-1135 Asitawandas 678 Athaliah/Atalia XXV; 562; 619 Atrahasis 642 Augustine 356 Augustus 322; 891 Azariah (Uzziah) XXV; 305 Baalu 781 Baalyaton 715-716 Baasha XXV; 305 Bab(a)ta LX Balaam L; 916; 1091-1092; 1152; 1156 Banitu 562; 619 Bar-Hadad XXV; XLVIII; 873 Barrakib 102; 533; 664-666; 941-942; 945; 1157 Bathsheba 77; 778 Benaiah 416; 1110 Ben-Sira 274; 277; 1070; 1073-1074 Berenike I 263 Boaz 77; 216; 459; 802; 890 Caesar 124 Caracalla 76 Cassiodorus 784 Cato 705-706 Cheops 964; 977 Chephren 420 Clement of Alexandria 356 Constantine 948; 957 Cyrus LII; 320; 802; 817 Cyrus the Elder 1032 Danel 907 Daniel 78; 110; 699; 911 Darius LVI; LX-LXI; 251; 260; 262; 391; 802; 979; 1135 David XXIV-XXV; XXVII; XLVI; XLIX; LIII; 77; 91-92; 103; 127; 193; 240; 272-273; 304; 389; 394-395; 416; 568; 712; 732; 778; 801; 815; 873; 912; 916; 973; 1110; 1120; 1138; 1151 Deborah 55; 1137

Indices

1165

Delilah 1144 Diocletian 76 Diodorus 63; 84; 124; 320; 771; 962 Dioscurides 710 Djehuty 694; 1140 Eannatum 894 Eglon 778 Ehud 778; 1131 Elah XXV; 126 Eli 315 Eliashib 59 Eliezer LVI; 947; 1048 Elijah 321; 594; 708 Elisha 243; 594; 708; 778; 785; 815; 1111 Elishama 26 Ephron 621 Eriba-Adad I 939 Esagil-kin-apli 609 Esarhaddon XXV; 117; 253; 781; 825-826; 979 Esau 416; 698 Eshmunazar II 999 Esther 109; 114; 320; 568; 859 Eusebius of Caesarea 655; 657-658 Ezechiel 784-785; 868 Ezra 492 Flavius Josephus 65; 252; 274; 277; 342; 419; 816; 867; 948; 958; 1118; 1152 Gideon 568 Gilgamesh 318; 598; 866; 868; 1033 Goliath 1131 Gubla 920 Gudea 205; 319 Hadrian LXI; 76 Hagab 589 Hagaf 589 Hagib 174 Haman 568 Hammurabi XXI; LVII; 251-252; 613; 937; 942 Hamor 568 Hanno/Hannunu 1048 Hatshepsut 694; 772 Hattušili III 609; 632; 1158 Hazael XXV; XXVII; XLVI-XLVIII; 147; 304; 393-394; 873; 878-879 Herod the Great 76; 293; 321-322; 415; 731; 802; 931; 980; 1106; 1113; 1118-1119 Herodotus 84-85; 252; 260; 817 Hetepheres 964 Hezekiah XXV; XLIX-L; 162; 305; 313; 429; 607; 668; 813; 855-856; 931-932; 1103; 1108; 1112; 1114-1115; 1120-1122 Hiel of Bethel 305 Hiram 732; 866; 980

Homer 908 Horemheb 561; 1147 Hoshea XXV Hyrcanus the Tobiad 320 Idrimi 19 Isaac 394; 567; 962; 1108 Isaiah 52; 105; 260; 321; 429; 594; 607; 662; 896: 913: 915 Ish-Bosheth XXV Ismael 1109 Jacob 394; 416; 568; 698; 904; 912; 917; 962 Janhamu 920 Jarimuta 920 Jariri 1035 Jason LIII Jehoahaz XXV Jehoash XXV; XXVII Jehoiachin XXV Jehoiakim XXV; 105; 732; 857; 1151 Jehoshaphat XXV; 305 Jehoram XXV Jehu XXIV-XXV; LXIV; 172; 197; 378; 461; 535; 712; 892; 1109 Jeremiah 105; 110; 332; 765; 1073; 1110-1111 Jeroboam XXV; 305; 829 Jeroboam II XXV; XXVII; XLVIII; XLIX Jesse 897 Jesus LX; 63; 78; 114; 278; 321; 916; 956; 1120 Jezebel 197; 321; 593 Joab 873; 1138 Joash XXV; XLVIII Job 50; 197; 394; 765; 1146 John 78; 114; 916-917 John Hyrcanus I 264; 1119 John the Baptist 256 Jonah 278 Jonathan 1110 Joram XXV; 1109 Joseph 243; 257; 278; 568; 699; 916-917; 920; 959; 1109-1110 Josephus 65; 252; 274; 278; 342; 419; 816; 867; 948; 958; 1118; 1152 Joshua 911 Josiah XXV; 116; 241; 778; 854; 857; 909 Jotham XXV; 305; 1072 Judas Maccabeus 61 Keret 58; 918; 932 Kha 415; 606; 694 Khasheshonqi 1154 Khnumhotep II 173 Khnum-hotep 693; 780 Kikkuli 390 Kirta 873 Korah 897

Laban 241; 904 Lot 782 Luther 882 Maacah 829 Mabtahyah family 61 Manasseh XXV; LI; 155; 243; 305; 321; 829; 854; 1115 Manetho XXI; 835 Marduk-zakir-shumi 115 Mattathias Antigonus 264 Matthew 916 Menahem XXV Menkaure/Psammetichus I 446 Menkheperre 346; 859 Merenptah 74 Mereruka 624; 638 Merit 606; 608 Mesha XLV; XLVII; LIV; LVIII; 1103; 1111; 1146 Micah 240-241 Micaiah 911 Michal 241 Mordechai 568 Moses 65; 72; 429; 657; 897; 959; 1108-1109; 1146-1147 Murashu family 58 Naaman 78 Nabu-apla-iddina 115; 940; 961 Nabonidus 468; 667-668; 828 Nabopolassar XXV Naboth 17; 321 Nadab XXV Naomi 77 Naram-Sin 894 Narmer XXXV; 418; 894 Nebuchadnezzar I XXV; LI; 59; 75; 84; 319; 698-699; 828 Nebuchadnezzar II 979; 1048 Nehemiah 61; 277; 305; 585 Nero LVI Nesikhons 351 Netan-Yahu 664 Nigmepa 722 Nitokris 84 Noah 65; 698; 866; 1072 Nuzi II 362

Oedipus 419 Oholibamah 197 Omri XXV; 142; 305; 731; 878 Orpheus (House) 314

Paghit 907 Paul 78; 765; 866; 932; 956; 960 Pekah XXV; 878 Pekahiah XXV Peter 272; 278; 580 Philipp III Arridaios 264 Philo of Byblos 784 Pilate 1118 Piye 1147 Pliny the Elder 65; 342; 691; 705; 707; 710; 771; 773; 784; 880-883; 1064-1065; 1152 Ptolemy I 269 Ptolemy II Philadelphos XXI; 696 Ptolemv III 1148 Ptolemaios V 264 Rachel 240 Radiedef 420 Rahab 305, 778 Ramses II 366; 377; 390-391; 461; 506; 609; 657; 822; 961; 1053 Ramses III XL; 74; 118; 174; 256; 377; 781; 824; 866; 894; 1053; 1147 Ramses V 366 Ramses VI 820; 824 Ramses Weser-Khepesh 824 Rebecca/Rebekah 567; 1108 Rehoboam XXIV; XXV; XXVII; 305 Rekhmire 373; 410; 543 Rezin 878 Ruth 77; 815 Sahure 693; 865 Salome Komaise 62-63 Sama(k) 421-422 Samson 416; 589; 651; 778; 1144 Samuel 304 Sargon I XXI; 319 Sargon II XXV; XLVIII; 84; 119; 123; 126; 319; 409; 562; 619; 778; 781; 856; 979; 1031; 1132; 1134 Satrap Arsames LIX; 61 Satrap Mazaios 262 Saul XXIV; XXV; 240; 568; 712; 778; 878 Scorpion I 691; 695 Scribonius Largus 65-66 Seleucus LII; 268 Sennacherib XXIV; XXV; XLVIII; LXV; 15; 74; 84; 172; 291; 313; 319-320; 370; 429; 703; 781; 855; 871; 874; 878; 1030; 1054; 1083; 1096; 1103; 1132 Sennutem 689 Sesostris I 341 Sesostris II XXI Sesostris III XXI Sethos I 366; 377; 446 Seti I 284; 461; 822; 978 Shallum XXV Shalmaneser III XXIV; XXV; XLVI; 84; 115; 126; 172; 390; 409; 535; 542; 874-876; 878; 894; 1053; 1133; 1135

Shalmaneser V XXIV; 562; 619 Shamash-resha-usur 54 Shamshi-Adad I 1044 Shapur I 674 Shaushatar 598 Shebna 105 Shilhak-Inshushinak 20 Shishak/Sheshong XXV; XXVII; XLV-XLVIII; 698 Simon Ben Kosiba/Bar Kochba LIX; 62; 916 Simon Maccabeus 857 Simon Peter 278 Simon the Tanner 580 Sinuhe 54; 225; 414 Sisera 257; 1144 Snefru 976 Solomon XXIV-XXVII; XLVI; 105; 110; 125; 218; 305; 315; 331; 394; 416; 554; 682; 712; 732; 801-802; 866; 892; 973; 980; 1049; 1103; 1118; 1120; 1138 Strabo 771 Sua of Gilzanu LXIV Tabnit 999 Tamar 257 Tarhaqa 781 Teumman 252 Theodotus 948; 959 Theophrastus 710 Thutmose III XL; 346; 349; 390; 432; 437; 446; 448; 450; 475; 542; 545; 770; 873; 825; 966; 1053; 1136 Ti 67; 845-846 Tiglath-pilesar I 84; 542; 783 Tiglath-pilesar II 115; 961 Tiglath-pilesar III XXV; XLVIII; 116; 123; 535;

562; 619; 874; 878; 928; 966; 1132-1134

Titus 314; 577; 587; 802 Trajan 76 Tubal-Cain 637 Tukulti-Ninurta I 20; 536; 672 Tutankhamun 306; 350; 373; 392; 531; 617; 632; 694; 697; 824; 881 Ubaoner 73 Unas 865 Uriah 1151 Ushankhurun 781 Wenamun 283; 693; 979; 1047; 1151 Xenophon 318; 1032 Yaba 561; 619 Ya'ush 59 Yarih-ezer 171; 463-464; 466; 472; 535; 829 Yarim-Lim 98 Yedanyah 61 Zakarbaal of Byblos 976; 979 Zakkur 870; 873; 877 Zechariah XXV Zedekiah XXV; 204; 857; 1110 Zekerjau 421-422 Zenon 265; 1049 Zephaniah 105 Zephanjahu 421–422 Zerubbabbel 802 Zimri XXV; 1031 Zimri-Lim 74; 478; 671; 916 Zosimus of Panopolis 80

2. Divine Names

Adad 536; 613 Aglibol 667 Ahuramazda 486; 944 Amun 381; 423; 436; 440-442; 453-454; 465; 490; 614; 849; 854; 1154 Amun-Re 32; 446-450; 453; 943 Anat 176; 381; 462; 490-491; 500; 514; 518; 520; 523; 526; 823 Anat-Astarte 213; 509; 514 Anu 910 Anubis 33; 434; 442 Aphrodite (Anadymene) 386; 519–520 Apis Bull 432; 510-511; 518; 523; 1088 Ardat-lilî 613 Arethusa 519 Arinna 937 Asherah L; LVIII; 176; 217; 236; 319; 321; 467; 500; 514; 518; 523; 526; 589; 829; 913; 969 Assur 895; 940 Astarte 33; 176; 350; 385; 438; 449; 451; 490; 498; 500; 509; 511; 514; 517; 519; 523; 526; 800; 903; 1080 Atargatis 519 Athena 218; 436; 519-520 Atum-Re 448 Baal 22; 58; 175; 205-206; 211; 213; 429; 454; 478; 512; 517-518; 520; 524; 536; 618; 631; 778; 801; 849; 899; 902-903; 909; 913 Baal-Hadad 216; 493; 504; 520 Baal-Seth see also Seth-Baal 175; 432; 438; 440; 442; 446; 450; 453-454; 490; 505; 509; 520; 523; 533; 849; 943 Baal/Yam 451 Basmusian 206 Bastet 32; 176; 490; 510 Bel/Marduk 451; 667; 857; 910; 911-913; 944; 966 Bes 32-34; 235-237; 490-492; 512; 590; 643; 683 Bes-Pataikos 536 Bol 667 Cherubim 419; 427; 802; 829 Chons 662; 854 Cybele 519 Dagon 526; 829 dea gravida 176; 460; 468; 516; 644 Dioscuri 512 Dumuzi 227; 318 Ea 910; 966 El 618; 631; 824; 912; 945 Enlil 662; 910

Enoch 107; 110-111; 907; 915-916 Eros 512 Erra 612 Eshmun 468; 967; 1034 Gabriel 110 God of Harran 33; 490; 896 Goddess of pestis 612 Gula 38; 536; 592; 613 Hadad 175; 493; 504; 506; 520 Haldi 778 Hapi 444; 854 Harpocrates 485; 510; 854; 972; 1088 Hathor 32; 104; 339-340; 342; 366; 368; 382; 384; 420-422; 432; 436; 446; 450; 453-454; 490; 498-499; 504-505; 513-514; 520; 523; 531-531; 534-536; 606; 661; 823-824; 894-895; 906 Hauron 490 Heh 33; 854 Helios 944 Heracles 34; 164; 381; 434; 440; 512; 520; 537; 858 Hermes 512; 537 Horus 32-33; 164; 236; 423; 444; 490; 510-511; 518; 532-533; 536; 551-552; 604; 614; 788; 824; 828; 854; 943; 971 Horus Harpocrates 468 Humbaba 598 Inanna/Inana 318 Inshushinak 1033 Isis 34; 176; 444; 486; 490; 510-511; 518; 531-532; 535-536; 614; 822; 828; 854; 857; 971 Isis-Hathor-Mut 32 Ishtar 20; 33; 206; 211; 320; 327; 350; 429; 440; 468; 478; 518; 523; 525; 529; 536; 613; 662; 667; 854; 894; 911-912 Janus 480 Kubaba 468; 660 Lady of Byblos 970 Lamassu protective spirit 481 Lamashtu 234-235; 237; 442; 451; 593; 613; 643 Leviathan 277; 594 Lilith 237 Lilû 613 Maat 437; 441; 446; 448; 486; 531 Malakbel 944 Maran 944

Marduk 115; 451; 468; 613; 857; 910-913; 966 Master of (the) animals 520 Mekal 462; 501-502; 534; 821; 967; 1081 Mercury 911 Milkom XLVII; 526; 537 Mistress of (the) animals 520 Month-Onuris 536 Moon god LXX; 19; 33; 485; 490; 521; 565; 593; 662-669; 791; 819; 824; 827 Mut 32 Nabû 20; 57; 84; 857; 911 Neberu 913 Nekhbet 451 Nephthys 532 Nergal 613; 911 Ninkasi 768 Nike 419; 512; 519 Nikkal 662 Nimrod 416; 908 Ninlil 662 Ninurta 536 Onnophris 437 Orpheus 314; 432; 438; 444; 449; 466; 1084 Osiris 437; 490; 510-511; 518; 531-532; 620; 828; 906; 915; 1088 Pataikos 32-33; 490-492; 592; 643 Pazuzu 30; 234-238; 643 Perseus 512; 537 Phainon 657 Ptah 32-33; 369; 451; 490; 504; 536; 849; 854; 968 Qedeshet 176; 490; 514; 523 Qos/Qws 510 Qudshu 382; 384; 438; 440; 453; 477; 482; 514; 523; 533; 1080 Queen of heaven 68-69; 526; 910; 912 Rakib-El 945 Ram 442; 909 Re(-Harakhte) 441; 446; 849

Rephaim 399; 1057 Reshef 175; 431; 440; 451; 461; 490; 506; 514; 520; 524; 533; 535; 613; 824; 907

Shadrapha 440; 523; 536 Šapaš 937

Satan 917 Sekhmet 32; 175; 369; 446; 490; 536; 854 Seraphim 419; 427; 429 Seth 81; 440; 450; 453; 823 Seth-Baal see also Baal-Seth 432; 438; 440; 442; 446; 450; 453–454; 533; 849 Shamash 51; 613; 662; 667; 911; 937; 939–942; 944 Shemshara 206 Shu 33 Sin/Suen 19; 662 Sin of Harran 663; 667 Snake goddess 525; 895 Sobek 604 Storm god 216; 433; 440; 505; 520; 533; 663; 796; 799; 819; 823-824 Sun god LXXI; 33; 51; 426; 438; 461; 466; 477; 485; 532; 535; 662; 937-945; 968 Tanit 34; 517; 519 Taweret 643; 854 Teraphim 239-243; 602 Thoeris 33 Thoth 33; 441; 446 Tiamat 451 Tinnit 1004 Tychai/Tyche 519; 828 Uriel 110; 915 Utnapishtim 866 Utu/Shamash 662; 937; 939 Venus XXI; 910–911 Warrior god 1080 Weather god 216; 375; 381; 510-511; 533; 591 Yarhibol 667; 944 Yarih 662 YHWH L; LVIII; LXXI; 27-28; 178-179; 236-237; 239-240; 243; 277; 315; 318; 332; 374; 427; 429; 510; 524-525; 526; 537-538; 588-589; 591; 607; 610-611; 613; 615-616; 620-621; 636-637; 646; 662; 665; 765; 769; 800-802; 829; 878; 892; 896-897; 911-913; 915; 917; 937; 945; 962; 968-969; 973-974; 996;

Zeus 381; 512; 969; 944

1089

3. Place Names

'Abd, Bir el- 366; 574 Abel-beth-Maacah 873 Abila (map) Abu 'Alanda 820; 827 Abu al-Kharaz, Tell 506; 535; 738; 742; 1080; 1090 Abu et-Twein, Khirbet 104; 1059–1060 Abu Hamid XXXIV Abu Hawam, Tell 22; 75; 171; 184; 258; 311; 316; 338-341; 343; 364-367; 371; 392; 519; 535; 574; 627; 638; 820; 931; 986; 1034-1035; 1079; 1091 Abu Hureyra, Syria 131; 688-689; 699; 776; 779; 880-881; 883 Abu Khusheibah, Wadi 655 Abu Matar 544; 628; 630; 640; 653 Abu Ourdiyah, Wadi 182; 655 Abu Salima, Tell 299 Abu Simbel 390 Abu Sureq 341 Abu Tabaq, Khirbet 1105 Abusir 693 Abydos XXXV; 606; 691; 695; 702; 735; 1065 Acana. See Alalakh Adaima 880 Aelia Capitolina (Jerusalem) 76; 79; 948 Afghanistan XLI; 337; 558; 617; 628 Afis, Tell LIX; 223; 790; 800; 804; 1141; 1144 'Afula (map) Agrah, Tel (map) Ahmar, Tell 86; 597; 676 Ai (et-Tell) 49; 59; 98; 105; 150; 212; 265; 299; 400; 504; 544; 580; 870; 983; 1058; 1083; 1100; 1104; 1132 Aigina 261 'Ain Attan 1118 'Ain Auja 1119 'Ain Dara 95; 101–102; 105; 787; 790; 795; 800; 805 'Ain Ghazal 503; 688; 918 'Ain Kuziba 1118 'Ain Mallaha 337; 670 'Ajjul, Tell el- 37; 40; 74; 77; 118; 120; 149; 168; 170-171; 235; 248; 300; 335; 341-342; 358; 362; 364-366; 384; 393; 421; 507; 513; 533-534; 581; 618; 620; 622; 625; 661; 681; 823; 931; 942; 967; 982; 986; 992; 1029; 1035-1037; 1130 Ajlun 629; 655; 657; 1014 Akhziv XLVIII; 75; 120; 176; 338; 352; 381-382; 388; 467; 470; 495; 511; 516; 599-602; 606; 608; 645; 681; 684-685; 862; 864; 1003; 1131 Akkad 58-59; 79; 83-84; 129; 185; 206; 227-228; 230-231; 240; 242; 245-247; 318-319; 346; 361; 373; 481; 566; 593; 612-613; 632;

859; 908-909; 912-913; 937-938; 945; 958; 983: 1031-1032: 1040: 1044: 1047: 1071: 1107; 1109; 1111; 1127; 1155 Akko (Ptolemais) LII; 120; 135; 139; 141-142; 145; 147; 149; 151; 153; 157; 175; 184; 218; 264: 341: 383: 397: 405: 455: 512: 519: 545: 602; 604; 625; 661-662; 753; 797; 846; 999; 1031; 1034-1035; 1045; 1049; 1130 Akrotiri 671 Alaca Höyük 19; 939; 946 Alalakh 2: 19: 21: 29: 58-59: 94: 96: 98: 101: 107; 217-218; 221; 670-671; 676; 703; 721-722; 725-726; 795; 1008; 1011; 1077-1078 Al-Disa 656 Aleppo LX; 102; 118; 242; 247; 294-295; 424; 430; 702; 787; 790; 795; 799-800; 804; 979; 1078 Alexandria 63; 232; 264; 320; 356; 947; 1148; 1159 Alexandrium 1106 al-Falusiyat 782 Ali Kosh 43 Aliseda 352 Alishar 631; 946 Alona, H. 404 al-Yahudu 57 Amal, Tel 1141; 1145 Amanus 773; 937; 976 Amarna, Tell el- XLI; LIX; 32; 67; 70; 74; 185; 306; 348; 350; 357; 365; 377; 606; 628; 648; 694; 711; 920; 966; 1044; 1047; 1051; 1155 Amathus 119; 603; 862-863 Ammah 817 Amman (Rabbah Ammon) XLVII; L; 56; 96; 104; 107; 168; 171; 176; 179; 222; 253; 315; 385; 388; 472; 509; 518; 527-528; 535-536; 578; 620; 639; 655; 659; 661-662; 664; 820; 827; 829-832; 863-864; 968; 1005; 1066; 1074; 1090; 1102; 1111; 1146 Ammon (land) XLV; XLVII; L-LI; LVIII; LIX; LXI; 91-92; 96; 243; 301; 405-406; 491; 515; 519; 575; 719; 862; 891; 938; 945 Amram, Wadi 656 Amrit 91; 495; 536 Amuq, plain 220; 860 Anafa, Tel 50; 120; 354 Anatolia XXVI; XXXVII; LXIII; 28; 45; 48; 52; 95; 122; 180; 188; 218; 221; 225; 253; 258-259; 271; 336; 338; 348; 351; 505; 529; 539; 541; 544; 555; 559; 561; 617; 628; 631; 639; 641;

662; 664; 694; 697; 702; 721; 771; 807; 815;

- 652; 662; 670; 676; 678; 685; 701; 709; 719; 747; 765; 775; 778–779; 843; 847; 886; 898;
- 938; 947; 966; 1042; 1044; 1048–1049; 1070; 1078; 1141; 1154–1155

- Antioch 28; 264; 268; 638; 720; 956
- Antipatris 56; 1092
- Aphek, Tel XXXVIII; 44; 56; 101; 218; 290; 300; 324; 366; 371; 455; 498; 574; 644; 725; 1083; 1092; 1155
- Apollonia 828; 830; 866
- Apollonia-Arsuf 828; 830
- Aqaba 656; 658; 1079
- Arabah XXXIV; XXXVI–XXXVII; XLI; XLV–XLVIII; L; 216; 287–289; 292–293; 296; 336; 458; 474; 539; 628; 638–640; 652–653; 658–659; 781; 898; 1014; 1027; 1047; 1049
- Arabia L–LI; 219; 652; 656; 659; 667; 710; 748; 770–772; 774; 882–883; 1047–1048
- Arad, Tel XXXV–XXXVI; XLIII; XLVII; L; LXI; 13; 19; 22; 27–28; 42; 45; 48; 59–60; 65–66; 71– 72; 192; 202; 218; 249; 261; 265; 291; 298– 299; 302; 309; 338; 343; 381; 487; 490; 500; 510; 607; 693; 695; 708; 770; 772; 774; 786– 788; 799; 805; 808; 811; 829; 883; 890; 898; 900; 903–904; 928–930; 1007; 1029; 1031; 1036; 1059–1060; 1065; 1067; 1074; 1082; 1086; 1089; 1093; 1100; 1112; 1154
- Arados 262
- Aram XLVI; XLVIII; 33–35; 41; 51; 57; 59–62; 64; 83; 107; 110; 155–156; 218; 262; 265; 340–341; 357; 390; 393; 424; 535; 593; 620; 667; 721; 765; 812–813; 857; 859; 916; 943; 945; 983; 1047; 1111–1112; 1146; 1152–1153; 1157
- Arbela 518
- Arcadia 75
- Archanes 216
- Areni Cave 579
- 'Argan 827
- Arinna 937
- Ariš, Wadi al- 782
- Armenia 579 Arnon 369
- Aroer (Jordan) (map)
- Aroer, Tel (Negev) 606; 718; 957–958; 1097; 1102
- Arsinoe 920; 947
- Arslan Tash 34; 36; 74; 96; 237; 313; 316; 351; 494; 549; 553; 555; 589; 594; 643; 646–647; 982
- Aruda, Jebel 224; 597
- Arwad 486
- Asasif 506
- Asawir, Tell el- 170
- Ashdod XLIV; XLVII; L–LI; 32; 38; 75; 79; 118; 149; 166; 214; 218; 222; 244; 262; 299; 301– 303; 312; 324; 328; 331–333; 358; 369; 371; 393; 456; 466; 472; 494; 506; 516; 519; 590; 595; 683–685; 755; 766; 769; 808; 818; 829; 953; 992; 1035; 1049; 1083–1085; 1090; 1135

- Ashdod ad-Halom 75
- Ashdod-Yam 32; 166; 506
- Ashkelon XXXIX; XLIV; XLVII; L–LII; 24; 28; 34; 38; 41; 50; 75; 118; 128; 137; 139; 142; 147; 159; 169; 176; 192; 216; 236; 261–262; 264; 273; 299–300; 324–325; 327; 333; 341; 347; 376; 459; 510; 519–520; 536–537; 545; 606; 608; 618–620; 622; 634; 638; 695; 698; 700; 775; 808; 829; 866–867; 875; 947; 953; 1011; 1048–1050; 1067; 1074; 1087–1088; 1135; 1141
- Ashtaroth (Syria) (map)
- Asikli Höyük 607
- Asmar, Tell 43; 45; 597
- Assur LVIII; 20; 60; 74; 77; 79; 117; 206; 211; 220–221; 352; 532; 537; 617–618; 863; 895; 898; 904; 939–940; 946; 1044; 1054
- Assyria XLVI; LIX; LXI; LXXI; 57; 85; 122; 126; 220; 322; 390–391; 409; 417; 461; 478; 485; 527; 549; 584; 619; 621; 632; 672; 781; 816; 853–856; 870; 877; 939–940; 944; 979; 1031; 1053–1054; 1136; 1154
- Aswad, Tell 604; 688
- Aswan 336-337; 898
- Asyut 691
- Ataroth XLVII; 169; 172; 787–788; 790; 799– 800; 898
- ^cAtarus, Khirbet 25; 222; 522–523; 576; 578; 804; 900; 903; 905
- Atchana. See Alalakh
- Athens 261; 278; 584; 675–676; 867–868; 1093
- Athribis 506
- Atlit 31; 314; 341; 359; 435; 866; 1111
- Avaris (Tell ed-Dab^ca) XXXVIII; XL; 669–671; 675; 986; 1043; 1050
- 'Avdon (map)
- Ay-ibur-Šabû 84
- Ayyelet ha-Shahar 728; 730; 732; 982-983
- Azekah 32; 36; 120; 928
- Azor, Tel XLIV; 47; 53; 120; 459; 502; 607; 991– 992
- Bab edh-Dhra 71; 165; 180; 580–581; 651; 693; 695; 928–929; 931; 985; 1004–1005
- Babel 65; 1031
- Babylon XXI; XXVIII; LI–LII; LVIII; 19–20; 28– 29; 64; 74–75; 77; 84–85; 155; 162; 223; 241; 262; 266; 319; 322; 348; 350; 471; 597; 675; 868; 897; 908; 966; 975; 982; 1031–1032; 1040; 1044; 1048; 1093
- Babylonia XXI; LI; LIX–LX; LXXI; 56–57; 60; 64; 81–82; 224; 238; 319; 322; 367; 373; 491; 571; 617; 648; 818; 853; 909; 917; 940; 1031
- Baghouz 310; 317
- Bahariya Oasis 629
- Balawat 84; 205; 247; 328; 584; 894; 1053

Balikh 663

- Balu'a LXXI; 171; 175; 176; 179; 462; 472; 507; 514; 533; 534; 535; 538; 822; 825; 832; 1146; 1157
- Bamoth 332
- Ba^cja 918; 1099
- Baq^cah, valley 862; 864
- Bar^cam (Kefar Bir^cam) (map)
- Bareqet, Tel (map)
- Barqa 364
- Bashan 118
- Basmusian 206
- Basta 597; 603; 918
- Batash, Tel (Tuleilat el-Batashi) 13; 71; 119; 128; 300; 331; 333; 385; 389; 403; 407; 457; 928; 1020; 1021; 1023; 1024; 1027; 1085; 1092; 1130; 1131; 1134
- Bazi, Tall 21; 210–211; 217; 222–223; 233; 927
- Beer Naveh (map)
- Beer Resisim 1007
- Beer-Iaha-roi 1108
- Beer-Sheba, Tel (= Tel Sheba, Tell es-Seba) (Aharoni's excavation) XLIII; XLVII; 5; 10; 12; 13; 17–18; 22; 202; 212; 218; 225; 265; 281– 283; 287; 291; 297; 299–301; 312; 316; 328; 329; 331; 370; 371; 387; 392; 401; 402; 403; 455–456; 503; 511; 513; 523; 536; 544; 582; 592; 594; 605; 608; 630; 653; 718; 720; 768– 769; 862; 890; 892; 924; 926; 930; 931; 1034– 1035; 1085–1086; 1088; 1091; 1093; 1102;
- 1104; 1105; 1108; 1111; 1134
- Beidha 656; 671; 918; 1066
- Beirut 38; 223; 407; 583; 601; 604; 622; 981; 1054; 1145
- Beit Alpha 447; 947; 950
- Beit Arieh 402-403; 1059
- Beit Lei, Khirbet 98; 589; 995; 1146
- Beit Mirsim, Tell 10; 17; 65; 148; 185–186; 210; 220; 299–301; 328; 335; 342; 362; 383; 385; 387; 401–403; 455; 516; 524; 580; 607; 624; 637; 644; 824; 829; 888; 924; 930; 934; 969; 1016; 1020; 1026; 1030; 1035–1037
- Beit Nir 511
- Bel^came (map)
- Ben Ya'ir, Wadi 1106
- Beni Hasan 10–11; 170; 173; 180; 272; 279;
- 376; 389; 411; 670; 693; 780; 870; 1044; 1129
- Benjamin LI; 529; 854; 856
- Beqa'a Valley/Plain 998
- Beroea 956
- Berytos 264
- Besik Yassitepe 271
- Beth Alpha 447; 947; 950; 951
- Beth ha-'Emeq (map)
- Beth-Eked 1109
- Bethel 10; 17; 186; 305; 526; 801; 829; 1034; 1058

Beth-Gubrin (map) Bethlehem 233; 381; 891; 916; 935; 1109; 1118 Beth-Saida (et-Tell) 274; 275; 276; 278; 329; 331; 392; 490; 521-522; 527; 535; 664; 791; 819; 898; 900; 903; 1085-1086 Beth-Shean. See also Scythopolis XXXVIII; XLII; XLIV; 10; 32; 76; 101-102; 118; 176; 196; 208; 212-214: 217-219: 235-237: 261: 300: 311: 341-343; 350; 359; 362-366; 393; 423; 425; 461-462; 465; 473; 490-491; 502-503; 505; 507; 509; 511; 534; 545; 561; 575; 598; 605; 619; 636; 644-645; 672; 676; 681; 684; 790; 795-796; 799-800; 805; 820-825; 827; 862; 886; 890; 894-895; 898; 930; 955; 967; 988; 1008-1009; 1015-1018; 1020-1024; 1028-1029; 1034-1035; 1039; 1076-1077; 1079; 1081; 1083; 1092-1093; 1130; 1141-1142; 1145-1146; 1155 Beth-Shearim (map) Beth-Shemesh 10; 13; 98; 119-120; 148; 186; 236; 301; 312; 341; 358-359; 392; 399; 423; 504; 515-516; 563; 574; 634-637; 640; 768; 862; 890; 928; 930-931; 937; 948; 967; 992-993; 998; 1028; 1034; 1101-1102; 1155 Beth-Yerah XXXV-XXXVI; 132; 195; 490; 504; 544; 667; 735; 776; 898; 930

Bethesda 64; 78; 127; 555; 917; 1040

- Beth-Zur LXIV; 10; 18; 186; 713; 928
- Beydar, Tell 206; 221; 721
- Bi^ca, Tel (Tuttul) 217; 242; 721
- Biq'at Uvdah 490; 898
- Bir Abu Matar 544; 628; 630; 653
- Bir Nasib 652; 654
- Bir Shovav (map)
- Birket al-Hamra 892; 1121
- Bisutun (map)
- Biyar, Wadi el- 1118
- Bogazköy 57; 84; 221; 632; 775; 1148
- Borg, Tell el- 514
- Borsippa (map)
- Bouqras 670
- Brak, Tell 98; 206; 217; 222-223; 361; 880; 883
- Brissa, Wadi 979
- Bull Site (map) XLIII; 458; 520–521; 618; 622; 788; 796; 1082; 1092
- Buqei^ca Plain 1095; 1105
- Burak, Tell el- 38; 41; 94; 101; 106; 407; 415;
- 434; 672; 674–675; 903; 905; 1066; 1068; 1074 Burga, Tel (map)
- Burj, Khirbet el- 928; 932
- Burnat, Tel 237; 1062
- Buseira LI; 202; 718; 777; 845; 862–863; 890; 982
- Bustan esh-Sheikh 1034
- Büyükkaya 85
- Byblos XXXVI; LVIII; 91; 192; 206; 237; 262; 272; 310–311; 350; 358; 484; 536–537; 544;

618; 631; 644; 711; 784; 898; 903; 970; 972; 976; 979; 997; 1005; 1043; 1047; 1099; 1105; 1148 Byzantium 63 Caesarea LIII; 63; 76; 321; 388; 410; 582; 655; 658; 866; 922; 930–931; 936; 947; 980; 982; 1031 Caesarea Maritima 76; 321; 388; 931 Cairo LX; LXII; 62; 64; 70; 621; 1159

- Calah 319; 391
- Canaan XXXV; XL–XLV; LVIII; LXI; 17; 57–59; 83; 107–108; 110–111; 118; 127; 142; 162; 196; 204; 212; 214; 216; 238–239; 244; 268; 282–283; 319; 347; 377–378; 389–390; 400; 405; 407; 409; 456; 474; 508; 533–534; 559; 562; 570; 588; 595; 618; 631; 641; 661; 678; 680–681; 684; 696; 699; 710; 717; 743; 766; 772–773; 804; 830–831; 836; 844; 849; 865; 873; 879; 892; 895; 899; 912; 935; 937; 960; 988; 1003; 1010; 1043; 1051; 1066; 1089; 1092–1093; 1129; 1141; 1158
- Capernaum 275; 956
- Cappadocia 607; 1044
- Carchemish 94; 102–103; 107; 123; 333; 424; 546; 660; 679; 808; 943; 1034–1035; 1038
- Carmel XLIV; 284; 288; 415; 1072; 1099; 1111
- Caspian Sea (map) 391; 1065
- Çatal Höyük (Amuq plain) 220
- Çatal Höyük (Konya plain) 43; 45; 131; 162; 165; 167; 180; 253; 257; 258; 529; 597; 660; 662; 670; 675; 676; 776; 779; 967
- Cayönü 629; 843
- Chios 261
- Chogha Zanbil (map)
- Chorazin 948-949
- Chuera, Tell 223; 597; 895
- Cilicia 82; 258; 615; 739; 751; 978; 1047
- City of David XLIX; 72; 103; 272–273; 279; 321; 387; 456; 530; 554; 594; 610; 801; 860; 887–889; 892; 968; 983; 996–997; 1001; 1108; 1113–1114; 1120; 1122; 1143–1145
- Coele-Syria 268; 528
- Corinth 261; 956
- Cornwall XLI
- Crete XXXIX; XLI; 185; 216; 542; 549; 627; 638; 670; 701; 760; 863; 868; 898
- Cushan 962
- Cypros 1106
- Cyprus XLI; XLIV; XLVII; LXIII; LXV; 19; 34; 38; 74; 96; 103–104; 119; 124; 127; 194; 216; 219; 226; 250; 258; 260; 336–337; 359; 372; 376; 393–394; 430; 499; 511; 519; 528; 542; 549; 570; 575–576; 578; 598; 601–603; 620; 622; 627–629; 631; 638–641; 644; 648–649; 651–654; 659; 678; 680; 683; 685; 703; 739; 744; 747–748; 751; 766–767; 775; 862–863;

- 869; 875; 956; 965; 1014; 1028; 1034; 1047; 1050; 1064; 1078; 1083; 1091; 1138; 1141; 1145
- Daba 656
- Dab^ca, Tell ed- XXXVIII; 37; 671; 675; 986; 1003; 1043; 1050
- Dabiyye (map)
- Dakhla, Oasis 1155
- Dalit, Tel 1100
- Daliyeh, Wadi ed- LII; 63; 164; 265; 267; 268; 457; 489; 512; 529; 538; 818; 858; 860; 944; 1035; 1038; 1040; 1152; 1158
- Damascus XLVI; XLVIII; 102; 126; 224; 264; 301; 304; 390; 393; 407; 556; 603; 877–878; 932; 956; 1028; 1049
- Dan, Tel (Tell el-Qadi) XLV–XLVI; XLVIII; LVIII; LX–LXI; 75; 78; 92; 103; 105; 108; 110–111; 116–117; 119–120; 126–127; 137; 192; 216; 240; 244; 246; 266; 291; 298–300; 324–325; 327–328; 330–332; 367–368; 370–371; 390; 392; 394; 418; 421; 465; 467–468; 472; 490; 510–511; 526; 535–536; 545; 574; 576; 578; 587; 593; 628; 635; 637; 681; 685; 699; 703; 765; 775; 796; 801; 803; 823; 828–830; 853; 859; 879; 890; 898; 900; 903–904; 911–912; 917; 929–930; 958; 962–963; 986–987; 1003; 1010; 1035; 1058; 1084–1085; 1087–1089; 1093; 1100–1101; 1146; 1157
- Daphne 320
- Dapinic 520
- Dawadimi, ad- (Saudi-Arabia) 656
- Dawwara, Khirbet ed- 201
- Dayr, Tall 257; 283; 1144
- Dead Sea XXXIV; XXXVI; LVIII–LXII; 57; 61–66; 73; 110–112; 115; 272; 287–289; 293–294; 373; 376; 410; 580; 597; 605; 695; 731; 765; 779–782; 936; 975; 983; 985; 1004–1005;
- 1014; 1047; 1072; 1095; 1106; 1152; 1160
- Debir 427-428; 802; 890; 900; 1108
- Deir 'Alla, Tell 106; 675
- Deir el-Balah 236; 300; 311; 316; 339; 382; 385; 465; 574; 618; 622; 661; 768–769; 823; 988; 990; 1003–1004; 1066
- Deir el-Medina 67; 506; 606; 670; 692; 694; 769
- Delos 947-949
- Dendera 906
- Der, Tell ed- 597; 598; 880; 881; 884
- Derveni 1152
- Dhahab, Tulul edh-, Jordan (map)
- Dhibai, Tell edh- 597
- Dhiban. See Dibon
- Dibon (modern Dhiban) XLVII; L; LVIII; 154;
- 158; 798; 862; 864; 992
- Dikke, ed- (map)
- Dilbat (modern Tell ed-Duleim, Iraq) (map)
- Dja³de el Mughara 670
- Dok 1106

- Dor, Tel XLV; LII; 7; 38; 141–142; 147; 163; 168; 186–187; 236; 261; 264; 271–272; 279; 302; 359; 372; 389; 407; 421–422; 459; 468; 471; 474; 511–512; 518–519; 602; 635; 638; 828; 831; 864; 878; 929; 933; 1008; 1031; 1049; 1088; 1093; 1096; 1135 Dothan, Tell 43–45; 80; 83; 118; 127; 196; 198;
- 214; 217; 222; 244; 311; 316; 332; 339; 343; 365; 369; 371–372; 376; 387; 432; 443–445; 447; 456; 466–467; 472; 520; 527; 538; 546; 549; 554; 573–574; 590; 592; 595; 618–619; 622; 624; 638; 661–662; 685; 766–769; 796; 883; 888; 988; 992; 1003; 1019; 1027; 1066; 1074; 1083–1085; 1090–1091; 1109
- Dumah 597
- Dura Europos 310; 314; 316; 667; 674; 947; 950; 1152
- Dur-Kurigalzu 672
- Dur-Šarru-ken 84; 1031
- Ebal, Mount XLIII; 291; 796; 1029; 1058; 1082 Eber Nari (satrapy) LII
- Ebla XXXVII; 57; 67; 98; 137; 242; 324; 326;
- 485; 505; 525; 533; 543–544; 607; 651; 663; 721–722; 807; 869; 1077; 1129; 1141; 1145
- Ecbatana 60
- Eden, Garden of 317; 322; 428
- Edessa 63
- Edfu 35; 61; 337
- Edom XLV; XLVIII; L–LI; 30; 222; 243; 336; 387; 472; 519; 637; 639; 654; 659; 862–863; 962; 980; 1090; 1092; 1108
- Eglon 778
- Egypt XX-XXIV; XXVII-XXVIII; XXX; XXXV-XLI; XLIV; XLVIII; L-LIII; LVIII-LX; LXII-LXV; LXXI; 17; 30-32; 34-35; 37; 43-44; 50; 52; 54–57; 61; 63–68; 70–71; 73; 78; 80; 82; 86; 92; 98; 109–110; 115; 117–118; 121– 122; 125-128; 132; 166-167; 169; 180; 188; 195; 197-198; 200; 205; 224-225; 227-228; 232; 234; 236-237; 246; 248-250; 259; 264; 271-272; 275; 279; 296; 303-304; 306; 336-337; 344-350; 354-355; 357-359; 361-362; 366; 371; 373; 386; 391; 412; 416; 418-420; 423; 425; 430; 443-444; 447; 456; 458; 460-461; 474; 490; 492; 503-506; 512; 520; 523; 530-532; 537; 541-542; 544-545; 549; 559-560; 562; 565; 569-570; 581; 584; 593; 605-614: 616-617: 620-622: 628-629: 632: 636: 642; 644-646; 648-649; 651-652; 654; 659-663; 669-672; 675; 678-679; 681-686; 689-697; 699-700; 702; 708; 710-711; 717; 721; 735; 743; 747; 759; 767-769; 772; 775; 778; 780-781; 783; 787; 807; 811-813; 816-818; 822; 830; 832; 837-838; 843-844; 849; 853-854; 870; 872; 879-882; 884; 887-888; 894; 897; 906-907; 915; 920; 936; 938; 944; 947;
- 959; 965-966; 976-978; 982; 998-999; 1004; 1010-1011; 1036; 1038-1039; 1042-1044; 1047-1053; 1065-1067; 1076; 1094-1095; 1107; 1127; 1130; 1140; 1145-1148; 1151-1160 'Ein Besor 361 'Ein Boqeq 712 'Ein el-Jarba 53 'Ein Feshka 82: 712: 715 'Ein Gedi 43; 62; 98; 168; 196-197; 261; 276; 293; 381; 410; 485; 518; 661; 710; 712; 771; 780-781; 791; 805; 882; 891; 1031; 1079; 1096: 1135 'Ein Gev 220: 392: 458: 931 'Ein Hazeva 216; 376; 381-382; 385; 468; 490-491; 510; 518; 664; 820; 1086-1087 'Ein Nashut (map) 954 'Ein Rachel 293 'Ein Samiye XXXVII; 169 'Ein Shemer 811 'Ein Shemesh 937; 1096 'Ein Zippori (map) 'Ein-Dor 1096 'Ein-Rogel 1096 Ekron (Tel Miqne, Tell el-Muqanne^c) XLIV; XLVII; L-LI; 10; 13; 24; 28; 43; 49; 60; 71-72; 75; 104; 106; 118; 127; 141-142; 155; 168; 186; 198; 202; 219-220; 250; 261; 299; 301; 303; 372; 376; 386; 468; 473; 490; 518; 523; 525; 527; 529; 545; 549; 562; 565; 569; 574; 619; 622; 703; 709; 787-788; 790; 799-800; 803-804; 808; 830; 1003-1005; 1019; 1027; 1082-1083; 1086; 1091; 1141 El Carambolo 517 El Kown 65 Elah, Valley of XXV; 126; 295; 528 Elam 27; 57; 121; 472; 601; 1039 Elath 332; 652; 655; 1079 Elephantine XXI; LIX; LXI-LXII; 61; 110; 259; 1050; 1153 Eliakhin 490; 511 el-Jarf, Wadi 1151; 1160 Elon 295 Elusa (Negev) (map) el-Wad 271 Emar (Tell Meskene) LIX; 21; 28; 210-211; 213; 217; 221; 223; 242; 517; 602; 713; 715; 945 'Enan 640; 918; 931 Enkomi 21; 74; 78; 367; 377; 379; 545; 598; 601;603 Ephesus 956; 1111 Ephraim 696; 1063 'Erani, Tel 132; 511; 518; 694; 928; 1088 Eridu 345; 696 Esdar, Tel 301; 929
- Esdraelon 53
- Esek 1108

- Eshnunna 43; 345
- Eshtemoa (es-Samu^c) 619; 622–623; 947; 949
- Esur, Tel 1030–1031
- Etam 1101
- Etham. See Etam
- Ether 373
- 'Eton, Tel. *See* Tell 'Etun 98; 107; 402; 403; 406–407; 459; 668; 758; 827; 994–995; 1005; 1083
- 'Etri, Horvat 405; 948; 1061
- Etruria 352; 620; 1153
- et-Tell (Beth-Saida) 105; 201; 214; 274–276; 278; 521; 527; 664; 791
- 'Etun, Tell. See Tel 'Eton 98; 403; 758; 827; 994–995; 1083
- Euphrates (river) LX; 84; 210; 212; 215; 217; 270; 288–289; 291–293; 296; 310; 320; 527; 598; 670; 674; 690; 699–700; 779; 792; 883–884; 1053; 1094; 1108
- Ezbet Helmi 671
- Ezion-Geber 332; 867
- Fadl, Sheikh 1152
- Faq^cus, Tall 210
- Farah (N), Tell el- (ancient Tirzah) 75; 142; 147; 202; 216; 281; 325; 358; 362; 363; 401; 403; 421; 598; 607; 735; 878; 899; 900; 903; 929; 986; 1029; 1031; 1034; 1084; 1085; 1105
- Farah (S), Tell el- XXX; 33; 119; 175; 235–236; 299; 306; 311; 313; 341–342; 359; 362; 378; 381; 462; 465; 507; 534; 545; 644; 645; 672; 681; 723; 725; 727; 750; 826; 862; 967; 971; 982; 987; 988; 991; 992; 1009; 1034; 1036; 1037
- Feinan XXXIV; XLV; XLVIII; LI; 182; 336; 623; 628–631; 636; 638; 652–659; 977; 1014
- Fekheriyeh, Tell 828
- Fray, Tell 21; 210
- Fukhar, Tell (Jordan) (map) 160; 762
- Ful, Tell el- (Gibeah) 10; 17–18; 42; 291; 301; 928; 1031
- Gadara 509; 530; 718; 832
- Galena 195; 623; 656
- Galilee XXXIX; XLII–XLIII; XLVI; XLVIII; 1; 118; 141–142; 180; 268; 270–272; 274–279; 284; 288; 290–292; 301; 354; 358; 361; 391; 404; 415; 511; 519; 527; 628; 630; 649; 695; 709; 735; 767; 774; 783; 800; 858–859; 867–868; 947–948; 956–957; 975–977; 980; 985; 1008; 1010; 1014; 1064
- Gamla 405; 948
- Gath (Tell es-Safi) XXX; XLIV; XLVI; XLVII; XLIX–L; 37; 41; 53; 141–142; 147; 212; 304; 511; 518; 529; 546; 555; 591; 602; 633–634; 638; 641; 717–718; 720; 751; 767; 820; 828; 870; 873; 877; 878; 1093; 1127; 1138

- Gaugamela 124; 391
- Gaul 273
- Gaza XXXV; XL; XLIV; L–LII; 5; 72; 118; 128; 137; 141–142; 147; 155; 217; 262; 264; 271; 343; 372; 389; 474; 519; 535; 581; 622; 651; 809; 828–829; 831; 936; 947; 983; 999; 1012; 1048–1049
- Ge ha-Melah LXXIII; 784
- Geba 305; 959
- Gebal. See Byblos
- Gebelein 1151; 1159
- Gebim 1109
- Gederah 51
- Gedor, Tel (Khirbet el-Jedur) 1129
- Gelidonya, Cape 637; 808; 818; 1044; 1066
- Gennesaret 222; 371; 417; 538; 983; 1027
- Gerar 18; 128; 294; 372; 458; 622; 640; 983; 1027; 1108
- Gerisa, Tel (Tell Jerishe) 1101; 1112
- Gerizim, Mount LIII; 405; 800; 805; 955
- Gesher Benot Ya³aqob 271
- Geshur XLVI; 283; 669; 720
- Gethsemane 321
- Gezer (Tell el-Jezer) XXX; XXXIX; XLVI; LIV; LVII–LVIII; 9–10; 14; 17–18; 31; 33; 98; 107; 109; 118; 172; 183; 186; 192; 196; 218; 236; 242; 245; 261; 273; 301; 305; 328; 331; 333; 341–343; 362; 365; 369; 371–372; 376; 388; 393–394; 423; 430; 456; 458; 494; 513; 534; 538; 545; 570; 573–574; 581; 583; 585; 595; 598; 605–606; 608; 618–619; 622; 624; 639; 644; 664; 714; 788; 805; 814; 890; 898–899; 902–904; 919; 928; 930; 934; 944; 986–987; 1029–1030; 1034–1036; 1076; 1079–1080; 1087; 1090; 1101–1102; 1105; 1112; 1117; 1119; 1121–1122; 1146; 1155
- Gharra, Khirbet 265
- Ghassul, Tuleilat el- XXXIII–XXXIV; 168; 180; 309; 338; 361; 491; 504; 603; 670–671; 675– 676; 697; 930
- Ghrarah 862–863
- Gibbethon 878
- Gibeah. See Tell el-Ful 17-18; 928
- Gibeon 339; 341; 343; 458–459; 496; 536; 890; 928; 932; 986; 992; 1088; 1101; 1110; 1112; 1117; 1119; 1121
- Gihon XLVI; XLIX; 138; 890; 963; 1103; 1113– 1114; 1120; 1122
- Gilat XXXIV; 37; 226; 309; 316; 338; 791; 805
- Gilboa, Mount 400; 407; 568; 760; 766
- Gilead XLVII; L; 45; 150; 630; 638; 718; 771; 774; 798; 883
- Gilgal 918
- Giloh 201; 301; 400; 1029; 1058
- Gilzanu LXIV
- Ginnosar 276; 362
- Girsu 597; 894

Givat Sharett 1057 Givatavim 47 Giza 419; 606; 964 Gobekli Tepe 597; 898 Godin Tepe 694-695; 768 Göktaskövü 666 Göllü Dağ 338 Golan XXXIII; 76; 118; 284; 288; 336; 473; 503; 569; 581; 622; 649; 696; 702; 709; 854; 947-948; 1006 Gomorrah 162; 937 Gordion 223; 225; 245 Goren, Tel 14; 55-56; 197; 270; 278; 712; 882; 1071 Gortys 75 Gubla 920 Gush Halav (map) Guzana (Tell Halaf) (map) LXI; 22; 28; 29; 44; 60; 94; 96; 102–103; 106; 123; 218; 220; 424; 427; 430; 489; 894; 943; 1004; 1042; 1132; 1138 Habur, basin LXI; 542; 739 Hadar, Tel XLV; 142; 281; 299; 391-392; 394; 718; 751; 931; 1059 Hadidi, Tall 598; 639; 659; 661-662; 1074 Hadrach 873 Ha-Gosherim 844 Haifa 72; 194; 527; 538; 595; 701 Hajjar, Khirbet el- 509; 517; 827 Hajji Firuz Tepe 694–695; 768 Halaf, Tell. See Guzana Halawa 670 Halif, Tell 198; 204; 283; 468; 511; 518; 934; 1084 Halula, Tell 670 Haluqim, Horvat 690 Hama (Hamath) 102; 104; 106; 118; 126; 324; 543; 549; 555; 606; 608; 967; 974; 1008; 1018-1024; 1027; 1141; 1145 Hamam, Wadi 955-956 Hamath. See Hama Hamid, Tell XXXIV Hammam, Tell el- (Jordan) (map) Hammath 76 Hammath Gader 76 Hammeh (az-Zarga), Tell (Jordan, in the az-Zarqa valley) 633; 635; 640; 655; 1014; 1028 Hammeh, Tell (Israel, S of Rehov) (map) Hamra Ifdan, Khirbet 624 Handaquq (South), Tell el- (map) Har Adar 1061 Har Adir 10; 1022 Har Kahal 652; 656 Haradum 598 Harashim (Galilee) (map) Harasim, Tel (N of Kibbutz Kefar Mordekhai) 385; 403; 498; 644

Haror, Tel XXXIX; 37-38; 118; 291; 302; 574; 792; 1101 Harran 33; 490; 663-664; 667-669; 854; 896 Hartuv 132; 490; 898 Haruvit 574 Hasanabad 918 Hasanlu 317; 350; 356; 391; 393; 395; 549; 563; 618: 623 Hassuna, Tell 776; 779 Hatra 667; 944; 946 Hatti 57; 346; 544 Hattusha 84; 609; 775; 778; 924 Hauran 216; 664 Havilah, Land of 771 Hawayah, Jabal al- (map) Hayonim 918 Hayyat, Tell el- XXXVIII; 399; 574; 795; 803; 1058; 1063 Hazor XXVIII; XXXVIII-XXXIX; XLI-XLII; XLVI; XLVIII; LI; 13; 18; 21-22; 29; 59; 70; 98; 100-103; 107; 118; 120; 128; 137; 147-148; 156; 165; 170-171; 175; 177; 192; 196; 202; 212; 216-218; 220; 224; 242; 244-248; 282-283; 290-291; 297; 299; 301; 305; 310-311; 326; 328; 331; 344; 363; 373; 389; 392-394; 401; 403-404; 406; 424; 436; 459; 461; 464; 475; 490-491; 505-506; 509; 520; 523-524; 527-529; 534; 538-539; 545; 549; 553-554; 563; 574; 598; 600; 604-606; 608-609; 618; 623; 628; 634; 641; 661; 663; 668-669; 683-684; 686; 714; 719-720; 723-726; 728-730; 732; 787-788; 791; 795-796; 806; 811; 819-824; 829; 832; 846; 862; 889-891; 893-895; 897-900; 902-903; 905; 929-931; 943; 947; 967; 1008-1010; 1016-1017; 1020-1021; 1023-1025; 1028; 1030; 1034; 1036-1037; 1040; 1076-1079; 1081-1082; 1087; 1089; 1094; 1101; 1105; 1111–1112; 1116; 1119; 1121; 1131; 1134; 1155 Hebron 138; 142; 294; 597; 855; 1059; 1072; 1110 Hefer, Tel (map) Heir, Tell el- 822 Heliopolis XXI Herculaneum 1152 Hermon, Mount LVIII; 288; 338; 652; 656; 658 Hermopolis 60 Herodium 76; 321; 891; 948; 1106 Hesban, Tell. See Heshbon Heshbon (Tell Hesban) 160; 280; 283; 762; 935; 957-958; 1103; 1110; 1154 Hesi, Tell el- 13; 17; 98; 236; 338; 392; 455; 574; 931; 1034–1035; 1145; 1155 Hierakonpolis 670 Hierapolis 973 Hijaz 652; 656; 748 Hinnom Valley. See Ketef Hinnom

Hippos (Susita), Golan (map) Homs 118 Hujayrat al-Ghuzlan, Tell 653 Hukkok (map) 955 Hulda (map) Huleh 118; 503; 671 Hureira, Abu 793; 1097 Hyrcania 1106 Ibleam 1112 Iconion 956 'Id, Khirbet el- 1059–1060 Ida, Mount 549 Idalion 678 Idumea LII-LIII; LXI; 50; 60; 64; 267; 472; 818 Iktanu, Tall (map) Illahun (Egypt) 43; 45; 72 Imsayea 656 India 542; 710 Ir ha-Melah 784 'Ira, Tel 119; 127; 150; 283; 291; 300; 331-332; 455; 457; 583; 606-607; 620-621; 754; 1030; 1135 'Iraq el-Emir 320 Irbid, Tell 964; 969; 992 Ir-Shemesh 937 Iskander, Khirbet 132 Ituraea 658 'Izbet Sartah 193; 201; 301; 924; 929-930; 1058 Jabbul, plain 542 Jadida, al- 656 Jaffa (Joppa) 5; 122; 147; 246; 264; 298; 300; 447; 535; 580; 870; 1118 Jalul (Jordan) L; 144; 160; 754; 1046 Jamein, Khirbet 400; 402; 1059 Jarash (map) Jarba, 'Ein el- 53 Jarish, Khirbet 1059 Jariye, Khirbet el- 637; 654 Jatt (map) Jawa 1099 Jawa, Tall XLVII; L; 70; 75; 146; 150; 154; 158; 162; 280-282; 297-298; 300-302; 325; 331-332; 398; 406; 456; 510; 535; 575; 620; 622; 626; 651; 717; 719-720; 754; 768; 779; 798; 862-864; 886-888; 891-892; 936-937; 1009-1010; 1019; 1023; 1027; 1046; 1099; 1111; 1134; 1142; 1145 Jazira, al- LIX-LX; 118 Jazirat en-Na'ami 574 Jehoshaphat, Valley of XXV; 305 Jemmeh, Tell 10; 13; 19; 28; 37; 41; 48-49; 59; 74; 79; 118-120; 168; 196; 236; 302; 341-342; 364; 369; 393; 405; 459; 534; 537;

574; 623; 634; 640; 718-719; 727; 731; 775;

779; 811; 930; 936; 982-983; 1011; 1022-1024 Jenin 575 Jerf el-Ahmar 597 Jericho XXX; XXXII–XXXIII; LIII; 42; 45; 62–63; 65-66; 70-72; 76; 82; 120; 128; 131; 163; 165; 169; 180; 265; 280; 283; 305-307; 310; 316-317; 321-322; 335; 338; 341; 343-344; 358; 361-362: 364: 372: 374: 376: 388: 457: 503: 529: 544: 580-581: 607: 609: 667: 671: 688: 691; 693; 695; 697; 699; 710; 731; 771; 774; 783; 785; 843; 873; 880; 883; 889; 891; 893; 911; 918; 936; 977; 980-981; 985; 1008-1009; 1029: 1031: 1034-1035: 1039: 1065: 1100: 1105; 1111; 1113; 1119-1121; 1131; 1133 Jericho, Vered 1131; 1133 Jerusalem XXVI; XXXIX; XLIII; XLVI; XLIX; LI-LIII; LVI; LVIII-LXII; 18; 29; 36; 45; 50; 53-54; 56-57; 60; 62-64; 68-70; 72-73; 76-79; 82; 86; 91-93; 97; 100; 103-107; 110-113; 117; 120; 127-128; 138; 141-142; 147-148; 155-156; 161-164; 174; 179-180; 186-187; 193-194; 197-198; 204; 221-224; 232; 237-238; 241; 243-245; 247-250; 253; 257; 264-265; 267-269; 272-273; 277-279; 283; 295; 297; 299-301; 303; 305; 313-314; 316-317; 320-322; 332-333; 341-344; 354-357; 362; 371-373; 380; 387-389; 394; 404; 406-408; 427; 429-430; 455-456; 458-459; 462; 466; 471-475; 487-489; 496; 506; 519; 523-530; 538-539; 549; 554-555; 580-584; 587; 591-592; 594-595; 603-604; 608; 610; 621-623; 637; 651; 658; 662; 665; 668-669; 675-676; 685-686; 699; 708-709; 715; 718; 720; 729; 731; 766-767; 769; 774; 779; 782; 784-785; 787; 791; 801-805; 808; 813-814; 818-819; 823; 829-832; 850; 854-857; 859-860; 862-864; 868; 875; 878-879; 883-884; 886; 888-889; 891-893; 897; 904-905; 909; 928-929; 933-935: 945: 947-948: 955-957: 959-960: 963-964; 968; 973-974; 980-983; 992-997; 1001-1005; 1010; 1026-1028; 1030-1032; 1034-1035; 1040; 1049-1051; 1054; 1059-1060; 1063-1064; 1069; 1072; 1074-1075; 1085; 1087; 1089-1094; 1101; 1103; 1105; 1108-1114; 1117-1122; 1135; 1138; 1142; 1144-1146; 1158; 1160 Jerwan 84-85 Jezer, Tell el-. See Gezer) Jezreel XXVI; XXXVIII; XLIII; XLVI; XLVIII; 1; 90; 118; 126; 141-142; 197; 221; 284; 288; 290-291; 298-299; 390; 661; 728; 731; 892; 988; 1003; 1029-1032; 1047; 1049-1050; 1082 Jezreel Valley XXVI; XXXVIII; XLVIII; 126; 141-142; 221; 284; 288; 290-291; 390; 988; 1003; 1050

Jib, el-. See Gibeon

- Jisr, el- 544
- Joppa. See Jaffa
- Jordan XXII-XXIII; XXVII-XXVIII; XXXII-XXXIII; XXXV; XXXVII; XLV-XLVII; LIII; LXIII; 1; 17; 28; 44; 49; 53; 56; 60; 69-72; 76; 78; 103; 132; 141-142; 155; 162; 171; 174; 180; 204; 216; 222; 233; 255; 257; 266; 270; 272; 280-284; 297; 312; 321-322; 331-332; 336; 376; 381; 388; 392; 394; 400; 406-407; 409-410; 415; 431; 455-458; 461; 468; 472; 475; 488; 496; 509; 522-523; 528; 562-563; 570; 579-580; 582-583; 597; 605; 622-623; 628-631; 633; 635; 637-641; 649; 651-652; 655; 657-659; 667; 671; 675; 683; 685; 688; 690; 693; 695-697; 700; 718; 720; 735; 744; 752; 766; 770; 773; 775; 777; 779; 791; 803-804; 808; 818; 820; 827-830; 832; 836; 842-844; 846; 850; 862-864; 880; 883-884; 887-888; 893; 900; 905; 929; 936-937; 955; 964; 977-978; 985; 992; 998; 1003-1006; 1008-1010; 1012; 1014; 1027-1028; 1047; 1049; 1063-1065; 1079-1080; 1082; 1090; 1095; 1100; 1103-1107; 1134; 1141-1142; 1144-1145 Judah XXIV-XXV; XXVIII; XLIII; XLVI-XLIX; LI-
- LII; LIX; LXI; LXIII–LXIV; 1; 9; 15; 28; 50; 54– 55; 60–61; 118; 147–148; 155; 163; 168; 178; 262–263; 265; 269; 281; 289–292; 298; 301; 303; 305; 332; 388; 390–392; 394; 404–407; 461; 465; 468; 471; 499; 509; 515; 524–525; 529–530; 568; 584; 589; 593; 620; 642; 672; 690; 703; 713; 728–729; 755–756; 766; 769; 773; 778; 803–805; 808; 810–811; 814; 817– 818; 854; 856; 859–860; 878; 904; 909; 913; 931–932; 934–935; 938; 947; 962; 974; 987; 992; 996–997; 1000–1001; 1003; 1005; 1031; 1033; 1049–1050; 1059–1063; 1069–1070; 1091–1092; 1096; 1114; 1136
- Judea LIII; LIX; 50; 277; 284; 321; 354; 410; 774; 802; 883; 948; 1061–1062
- Judeideh, Tell el- (Tel Goded) 928 Jursa 347
- Kabar, Khirbet 1061
- Kabri, Tel XXXVIII–XXXIX; 98; 101; 106; 137; 170; 291; 300; 302; 338; 661; 669–671; 675–676; 725; 732; 1100–1101
- Kadesh XL; L; 122; 298; 300; 302; 458; 811; 961; 964; 1053
- Kadesh-Barnea L; 298; 300; 302
- Kalhu 117; 549; 562; 982
- Kamid el-Loz 21–22; 28; 175; 216–217; 223; 300; 491; 534; 545; 618; 622; 714–716; 795; 804–805; 987; 1004; 1040
- Kanaf, Horvat (map) 957
- Kanish/Kültepe 618; 1044
- Karak 827
- Karatepe 678; 943

- Karnak XXVII; 284; 390; 475; 978; 1053
- Kar-Tukulti-Ninurta 672
- Kazel, Tell 206; 221
- Kebara Cave 15
- Kedar 962
- Kedesh (Jezreel Valley) (map)
- Kedesh, Tel (Galilee) 858-860
- Kefar Bir^cam. See Baram
- Kefar Ruppin 399; 1058
- Kefar Veradim LIV; LVIII
- Keilah 878
- Keisan, Tell XLVIII; 69; 184; 186; 457; 488; 598; 601; 603; 718; 720; 811; 819; 862; 1018; 1020–1021; 1023–1024; 1026; 1142; 1145
- Kelenderis 760–761; 767
- Kerak, Khirbet XXXVI; 466; 524; 695; 735; 925; 1053
- Ketef Hinnom LVIII; LXI; 34–35; 589; 594; 992; 994; 996; 1002; 1004; 1148; 1157
- Ketef Yeriho 268
- Kfar Galim 866
- Kfar Hahoresh XXXIII
- Kfar Monash 630; 639; 807
- Kfar Samir 709; 866
- Khadr, el- 1131
- Khalde 601
- Khalid, Jebel 354; 357
- Kheleifeh, Tell el- L; 72; 265; 298; 328; 331– 333; 1023–1024; 1027
- Khirbe, el- 301
- Khirokitia 775
- Khokh, Khirbet el-, Etam 1101
- Khorsabad 84–85; 96; 319; 391; 409; 549; 553; 672; 778; 781; 979
- Kidron 321; 582; 778; 996; 1113
- Kinet Höyük 882
- Kinneret (Tell el-Oreme) 142; 216; 222; 279; 301; 303; 370–371; 392; 415; 417; 535; 538; 583; 709; 827; 830; 867–868; 927; 931; 980; 1018– 1020; 1027; 1030; 1034–1035; 1142; 1145
- Kiriath-Sepher 948
- Kish 206; 319; 352; 597-598; 863
- Kishon 272
- Kishor, Horvat (map)
- Kitan, Tel XXXVIII; 513; 1063; 1079–1080
- Kition 21; 103–104; 106; 250; 367; 372; 517; 598; 601; 603; 942
- Kition-Bamboula. See Kition
- Kition-Kathari 517
- Knossos 185; 671; 675
- Kom el-Hisn 881
- Kom Ombo 604
- Kom, Khirbet el- LVIII; 265; 604; 995-996; 1003
- Körkün 943
- Kos 261
- Kudadi, Tell 302
- Kula, el- 1061

- Kuntillet 'Ajrud (Horvat Teiman) L; LXI; 105; 127; 204; 387; 455; 472; 488; 538; 589; 672; 675; 685; 720; 893; 960; 974 Kur, Horvat (map) Kurdane, Tell (map) Kurnub (map) Kürtül 943
- Kush 127
- Kypros 1031
- Lachish XLII; XLVIII-XLIX; LI; LXI; LXII; LXV; 10; 15; 18; 31; 42–43; 45; 57; 59; 71; 73; 75; 90; 92; 101-102; 104-105; 107; 118-120; 128; 148; 156; 170; 172-175; 195-196; 202; 212; 235-236; 240; 245-247; 271; 291; 298-302; 304-305; 312-313; 317; 328; 331; 333; 340-341; 344; 352; 362; 364-366; 370; 373; 376; 378; 383-384; 387; 389; 392-393; 395; 423; 431; 446; 455; 459; 461; 466; 474-475; 488; 506; 511; 513; 525; 528; 530; 533-535; 538; 545; 548-549; 561; 563; 571; 574; 578; 581; 584; 590; 594; 606-609; 618; 621; 670; 672; 676; 695; 726; 728; 730-731; 755; 769-770; 786-787; 795; 805-806; 808; 812; 820; 830-831; 854-855; 862; 869; 871-872; 874; 878-879; 890-891; 893; 900; 903-904; 928; 930-931; 933-936; 942; 978; 982-983; 986; 988; 992; 1000; 1015-1018; 1020-1024; 1027-1028; 1030; 1032; 1034-1036; 1039; 1053-1054; 1065; 1076-1077; 1079-1081; 1083-1085; 1087; 1093-1094; 1101-1102; 1133-1134; 1138; 1145; 1147; 1152; 1154; 1158 Lagash 319; 813 Lahav. See Halif, Tel Larsa XXII-XXIII; XXXVIII Lehun 144; 369; 372; 407 Leilan, Tell 101 Lejjun, el- 898; 903 Libil-hengalla-canal 84 Libya 542 Lisht 347; 356; 697 Lod 1062 Luxor LVII; 390; 409; 1038 Lydia 652; 806 Maacah 829; 873 Maadi 653; 659 Ma'agen Mikha'el 868 Ma'aleh Shaharut 1100 Maa-Palaeokastro 74
- Machaerus 76; 731; 1031; 1106 Madaba 282–283; 456; 510; 700; 864; 904; 992 Magass, Tell 629; 653; 658
- Magdala 274; 278; 783; 948
- Maghar, el- (map)
- Maghara, Wadi 652

- Mahruq, Khirbet el- 298; 930
- Ma^cin. See Meunim
- Makhrug, el- (map)
- Makhtesh 1014
- Makmish. See Tel Michal
- Malatya 123; 732; 943
- Malhata, Tel 65–66; 119; 291; 297–299; 301; 392; 467; 529; 818; 931
- Malkata 348; 350; 356
- Mallaha 337; 670; 918; 931
- Malta 866; 1059
- Maltai 940
- Mamre (map)
- Manahath 68; 580; 773; 1057
- Manasseh XXV; LI; 155; 162; 243; 305; 321; 829; 854; 1115; 1121
- Maon Nirim (map)
- Maon, Khirbet 525
- Ma^coz Havim (map)
- Maqari, Khirbet el- 1105
- Mar Saba (map)
- Maraş, Turkey (map)
- Mareshah LIII; 50; 60; 76; 265; 302; 313–314; 382; 405; 468; 471; 496; 511–512; 518–519; 576; 590; 673; 705; 858; 878; 928; 1031
- Mari (Tell Hariri) XXXVIII; 19; 21; 29; 56; 74; 78; 94; 101; 106; 242; 306; 319; 322; 324– 325; 333; 478; 489; 628; 639; 663; 671; 676; 694; 702; 806; 869–870; 916; 1044; 1074; 1077; 1127; 1129
- Marlik 350
- Masada 56; 76–77; 85; 273; 278; 293; 321; 389; 578; 580–581; 731; 869–870; 872; 876; 891; 931; 948; 980; 1106; 1112; 1142; 1145; 1152 Mashuta, Tell el- 37
- Masos, Tel (Khirbet el-Meshash) 120; 127; 281; 283; 291; 312; 316; 392; 400; 636; 718; 720; 931; 1014; 1020; 1027
- Matred, Ramat. See Ramat Matred
- Mazar, Tell el- 257; 633; 661; 998; 1005; 1142; 1144
- Mazor 1061
- Me^camer, Tel (map)
- Media LIV; LXIII; LXV–LXVII; LXX; LXXII–LXXIII; 29; 175; 236; 238–239; 241–243; 256; 306; 378; 382; 430–432; 451; 458; 460–461; 477;
 - 486; 554; 590–593; 663; 840; 858; 1092
- Medina, Deir el- 67; 506; 606; 670; 692; 694; 769
- Medinet Habu 78; 122; 174–175; 256; 377; 380; 781; 866–868; 894; 1053; 1130; 1160
- Mediterranean Sea XX–XXI; XXVI; XXVIII–XXIX; XXXII; XXXIV–XXXV; XXXVII–XXXIX; XLIII– XLVI; LI–LIII; LXX; LXXIII; 3; 7; 27; 56; 63; 127; 133; 135; 139; 143; 145; 149; 151; 153; 157; 163; 179; 186–187; 194; 222–223; 249– 250; 260; 278–279; 288; 295; 357; 372; 394;

- 397; 430; 473; 529; 554-555; 569; 608; 622; 625; 639-641; 658-659; 709; 715; 732; 753; 766-767; 793; 797; 868; 893; 933-934; 953; 981; 1028; 1045; 1050-1051; 1074; 1089; 1092; 1097; 1145
- Megadim, Tel 866; 958; 1135

Megara Hyblaea 75

- Megiddo XXVI; XXVIII; XXX; XXXV; XLII; XLIV; XLVIII; 10; 13; 17-18; 32; 34-35; 48; 51; 54; 59; 70-72; 75; 92; 98; 101-103; 105-106; 118-120; 128; 132; 142; 147-148; 155-156; 171; 174-175; 191-194; 196; 198; 200; 202; 204; 207; 212-213; 215; 217-220; 223; 235-236; 238; 240; 242; 245; 261; 272; 281-283; 297; 299-302; 305-306; 310-312; 316; 326-328; 330-331; 333; 335; 338; 341-343; 351; 356; 359; 361-362; 364-367; 369-372; 375-376; 378; 380-382; 388; 390-394; 399; 405; 409; 415; 423-424; 430; 434; 443; 448; 456-458; 462; 466; 473; 475; 491; 506; 509; 511; 513; 517; 519; 523; 527; 529; 533-535; 545-549; 554-555; 563; 568; 574-575; 580; 582; 605; 607-609; 618-619; 622; 624; 627; 634; 639-640; 644-645; 661; 678; 702; 709; 718; 720; 724-728; 732-733; 769; 787-788; 791-792; 802; 817; 820-821; 823-824; 827; 830; 853; 862; 873; 886; 888-890; 900; 905; 924; 930-931; 939-940; 945-946; 964; 967; 970; 974; 978; 981-983; 986; 991-992; 1008; 1010; 1014-1024; 1027; 1029-1030; 1034-1039; 1043; 1050; 1065; 1074; 1076-1077; 1080; 1082-1085; 1090; 1092-1093; 1101-1102; 1112; 1115–1116; 1119; 1121; 1130; 1136; 1141-1142; 1145; 1147; 1155; 1157-1158 Meiron 268; 405; 1114; 1121 Melos 865; 1042 Memphis 60; 74; 175; 517; 838; 1159 Me^cona (map) Megabelein 174; 661 Meshash, Khirbet el-. See Tel Masos Meskene (Emar) 28; 210-211; 221; 223; 598; 602; 946 Mesopotamia XX; XXII–XXIV; XLI; L; LXV; LXXI; 10; 19; 28; 30; 34; 37; 41; 44; 47; 52; 54; 64-65; 74; 82; 85-86; 118; 132; 137; 161; 165; 167-169; 174; 188; 190; 205; 219; 227-228; 231; 236-237; 239; 242-243; 248; 252; 256; 259; 271; 282; 318; 322; 327; 343-346; 348-350: 356-357: 361-362: 367: 371: 375: 388: 412; 420; 460-461; 479; 492; 504; 531; 539;
 - 541; 544; 546; 558; 560; 565; 569-570; 590; 592; 594; 597-598; 601; 603; 607; 609; 611-614; 622; 630; 639; 642-643; 647; 653; 660;
 - 663; 667; 670; 676; 678; 680-681; 683; 686; 689-691; 693-694; 696-697; 699-700; 702;
 - 709; 721-722; 734; 775-776; 781; 783; 787; 807; 811-813; 815-817; 832-833; 835; 843;

864; 873; 882; 886; 894; 905-907; 911-912; 917; 935-937; 939; 944; 947; 965-966; 969; 976; 978-979; 982; 1036; 1040; 1042-1043; 1049; 1051; 1057; 1094-1095; 1127; 1132; 1153-1155

- Mevorakh, Tel 107; 459; 524; 574; 605; 608; 622; 684; 686; 1015; 1025; 1028; 1077; 1079-1081; 1093
- Mezad Hashavvahu 811
- Mezad Hazeva 292; 298
- Mezer 1100
- Michal, Tel (Makmish) 33-34; 36-37; 240-241; 302; 336; 343; 511; 519; 530; 536; 828; 1017-1018; 1024-1027; 1084; 1087; 1089; 1091
- Midian 652; 658; 962; 1079
- Migdal, Horvat 792; 889; 955; 1028-1029; 1031
- Migdal-El 1028
- Migdal-Gad 1028
- Mikhmoret, Tel 811; 819
- Miletus 261
- Millo 90; 92
- Minet el-Beida 184; 376; 618; 1066
- Mishor ha-Ruah 1104
- Mishor Yamin 288
- Mitanni 57; 185; 217; 223; 343; 372; 544; 598
- Mizpah 147; 303; 305; 403; 496; 585; 928; 930; 1030-1031; 1058; 1109
- Mizpe Yamim LII; 292; 490; 492; 511; 517; 519; 523-524; 536; 618; 800; 828; 1087-1088
- Mo³a 72-73; 293
- Moab XLV; XLVII; L-LI; 91; 222; 243; 255; 257; 283; 301-302; 316; 332; 381; 385; 388; 392; 405; 407; 410; 456; 468; 472-473; 500; 515; 523; 528; 635; 720; 777; 779; 811; 828; 830; 862; 864; 886; 888; 900; 904; 1090; 1109; 1111; 1144; 1146
- Modein (map) 948
- Mohammed, Tell (Diyab) 21
- Mor, Tel 300; 574; 636; 1014
- Mount of Olives. See Olives, Mount of
- Mozah, Tel XLVI; XLIX; 381; 490; 494-496; 509; 523; 799; 932; 1085
- Mozan, Tell 21; 27; 721
- Mozia 517; 529; 902-903; 1092
- Mšaš, Khirbet el-. See Meshash, Khirbet el-Mu'arrajah, al- (map)
- Mudayna (Thamad), Khirbet al- 26; 28; 72; 120; 154; 158; 186-187; 196; 219; 222; 247; 257; 281; 283; 300; 302; 330-332; 370-371; 381; 388; 392; 394; 398; 406; 456; 486; 509; 528; 582; 608; 638; 717-718; 720; 777; 779; 788; 808; 818; 827; 830; 862; 886; 888; 891; 900; 903-904; 981; 1030-1031; 1046; 1082; 1085; 1090; 1134; 1141-1142; 1144-1146 Mudayna al-'Aliya, Khirbet al- 777; 779
- Mudayna al-Mu^carrajah (map)
- Mudayna Mujib (map)

1198

Mudeibi^c, Khirbet el- 44; 100; 103; 331; 1142 Mugharet al-Warda 633; 655 Muhafar, Tell (map) Mukabbar, Jebel 1118 Mu^cmmariya (map) Munbaqat, Tell 21; 210-211; 216; 598 Murabbaat, Wadi 376; 1152 Mureybit, Tell 880 Muşaşir 778 Na'aran (map) 1119 Nabataea 354 Nabi Salah 930 Nabratein 948; 950; 955-956 Nag Hammadi 63-64; 1149; 1159 Naga ed-Dir 614 Nagila, Tel 362 Nahal 'Iron 1030 Nahal Gerar 294 Nahal Hemar XXXIII; 70-72; 166; 182; 253; 257; 373; 503; 596; 602; 605; 608; 780; 782; 880; 883 Nahal Hever 62; 1141; 1144-1145; 1154 Nahal Mishmar XXXIV; 165; 533; 538; 630; 697; 894-895 Nahal Omer 72; 781 Nahal Oren 337 Nahal Patish XLVII Nahal Oanah XXXIV; 558; 569; 630; 652 Nahal Rephaim 399; 1057; 1063 Nahal Tanninim 410 Nahal Zimri 401 Nahariyeh 135; 504–505; 512–513; 525; 533; 624; 786; 1079 Nahas, Khirbet en- XLVIII; 636; 639; 654; 658-659 Nahor 1108 Nami, Tel 143; 218; 619; 621; 1101 Nagada XXII-XXIII; 691; 695; 697; 894 Nasbeh, Tell en- LI; 49; 120; 147; 186; 196; 297-298; 300; 303; 312; 327; 336; 338-339; 402-403; 576; 585; 592; 891; 1030-1031; 1058; 1105 Nazareth 78; 459; 693; 956 Nebo 154; 666; 768; 770; 992 Negev XXVII; XXXIV-XXXV; XXXVII; XXXIX-XL; XLIII; XLVII; XLIX-LI; 1; 9; 28; 45; 53; 59; 72; 127; 155; 201-202; 221; 224; 287-289; 291-294; 296; 298; 301; 305; 336; 372; 563; 606; 628; 630; 635; 639-640; 689-690; 699-700; 708; 718; 783; 864; 904; 960; 1007; 1009-1010; 1030; 1089; 1095; 1099-1100; 1104; 1111 Nessana 1152 Netiv Hagdud 166; 503; 688; 881; 918 Netophah 931 Nevalı Çori 597

Neve Yam 866

Nile XXXVIII; 37–38; 73; 271–273; 276–277; 279; 336; 410; 614; 653; 690; 695; 831; 863; 865; 867; 906; 920; 947; 986; 1094

Nimrin, Tell (map) 442; 456

- Nimrud 96; 115–117; 128; 218; 220; 235; 250; 253; 306; 319; 322; 351–352; 357; 361; 388; 391; 393; 424; 549; 553; 555; 562; 570; 618–619; 621–622; 672; 863; 872; 874; 939; 946
- Nineveh XLIX; 20; 27; 29; 57; 74; 77; 79; 84; 116; 119; 124; 172–174; 253; 256; 316; 319– 320; 346–347; 351; 391; 430; 475; 538; 561; 580; 586; 620; 713; 781; 872; 935; 1030; 1053–1054
- Nippur 352; 597; 813
- Nir David 1058-1059; 1145
- Nisa (Turkmenistan) 58; 63
- Nubia 336; 542; 559; 617; 652; 659
- Nueima, Wadi 1119
- Numeira 656; 1065

Numera, Wadi en- 410

- Nuzi 127; 217; 362; 672
- Oboda 292
- Ofarim 1061
- Ohalo 271; 688; 773-774
- Olives, Mount of 1; 13; 16; 71; 288; 291; 295; 320–321; 688; 693; 696; 709; 1044; 1050; 1064; 1068
- Ophel XLVI; 530; 611; 1087
- Ophir 620; 652; 867; 1049
- Oreme, Tell el-. See Kinneret
- Orontes 270; 542; 1094
- Ostia 947-948
- Ostrakine 782
- Oueili, Tell 696; 776
- Palaepaphos 119
- Palmyra (Tadmor) LX; 242; 244; 382; 389; 465; 474; 530; 590; 595; 638; 661–662; 667; 690; 699; 823; 831; 895; 897; 944; 945; 966; 970; 975; 1081; 1105; 1111

Panopolis 80

Paphos 517; 869; 872; 875; 879

Paran 956-957; 1031

- Pella 206; 213; 350; 354; 357; 458; 523; 574; 630; 787; 790; 792; 795–796; 799–800; 820; 832; 845–846; 988; 1009; 1080; 1083; 1089 Penuel 305
- Peqi^cin (Buqei^ca) 361; 952; 985; 1003
- Persepolis 60; 64; 173; 181; 378; 389; 473; 533; 581; 946
- Persia LXV; 193; 320; 354; 461
- Persian Gulf 336; 775
- Petra 60; 72; 76; 79; 321–322; 821–822; 831; 891; 903; 905; 1099; 1106–1107; 1111; 1152

Philadelphia LXXI; 17-18; 41; 106; 127-128; 187; 223; 316-317; 322; 343; 372; 407; 457-459; 472; 474; 569-570; 583-584; 641; 686; 804-805; 830-831; 864; 868; 888; 904; 917; 1004; 1026-1028; 1051; 1064; 1089-1091; 1093; 1121; 1145 Philistia XLIV; XLVI–XLVII; L–LI; LXI; 59; 198; 222; 243; 268; 387; 456; 498; 554; 638; 718; 766; 769; 808; 1058; 1066; 1093 Phocaea 261 Phoenicia XLVII; LI; LIV; LVIII-LIX; LXV; 30; 34; 57; 65; 91; 96; 104; 106; 147; 176; 180; 185-186; 196; 222; 264; 316; 341; 352; 354-356; 359; 369-370; 375; 400; 473; 499; 512; 516-517; 519; 536-537; 562; 648; 672; 693; 705; 718; 751; 760; 787; 791; 818; 828; 863; 965; 980-981; 984; 1047; 1049-1050; 1054 Pisidia 956 Poleg, Tel 890 Pompey XIX Poran, Tel (map) Priene 947 Ptolemais. See Akko Punon 658 Pylos 74; 868 Pyrgi 517; 1092 Oadi, Tell el- (Dan) 964 Qalandiya 1061 Qana (Lebanon) (map) Qana, Tel (Israel) (map) Qannas, Tell 217; 224 Qantir 347-348; 391; 393 Qarn, Khirbet el- (Jordan) (map) 134 Oarna 898; 904 Qarnayim, Tell 382 Qarqar XXIV; XLVI; 390 Qashish, Tel (map) Oasile, Tell XLIV; 75; 106; 214; 217-218; 223; 245; 299; 302; 376; 392; 415; 458; 467; 549; 555; 598; 601; 603; 620; 636; 644; 646; 718; 720; 796; 804; 891; 931; 979; 1014; 1019-1021; 1027; 1081-1083; 1092 Oatna 94; 98; 101; 184-185; 187; 217; 221; 246-247; 324; 346; 505; 542; 555; 618; 671; 675-676; 721-723; 727; 997 Qazrin (map) 954 Qeiyafa, Khirbet XLVI; 494; 640; 718; 720; 929; 1131: 1138 Qela 291 Qelt, Wadi 1119 Qeriho 1103 Qiri, Tell 18; 354; 356; 777; 779; 1058-1059; 1084 Qiryat Ata (map) Qishon (map) Qitaf, Tel 75; 79

Qitmit, Horvat 43; 45; 215; 221; 236-237; 385; 455; 467-468; 472; 487; 490; 509-510; 518; 527; 535; 583; 805; 820; 829; 862; 864; 1086-1087: 1089 Qseime 292 Qubeibeh 823; 830 Qubur al-Walaydah 727; 746; 1058 Qumran, Khirbet LVI; LIX-LX; 62-64; 66; 77; 110; 112-113; 115; 185; 187; 268; 583; 710; 716; 765; 907; 983; 1105; 1113; 1119-1121; 1148; 1152-1153; 1156 Qurayyah 748; 767; 1079 Rabah, Wadi XXXIII Rabbah Ammon. See Amman 96; 104; 315; 820; 827 Raddana, Khirbet 10; 49; 201; 636; 1058 Radum, Horvat 291 Rai, Khirbet et- XLVI Ramah 305 Ramat Aviv 955 Ramat Barnea 1104 Ramat ha-Nadiv 321; 322 Ramat Matred 1104 Ramat Rahel XLIX; LI-LII; 100; 103-104; 148; 172; 202; 320; 322; 381; 385; 464-465; 472-473; 496; 672; 729; 732; 855-857; 890; 928; 968 Ramoth 754 Rapiqu (Iraq) (map) Ras el-^cAin (Lebanon) (map) Ras Ibn Hani 58 Ras Shamra. See Ugarit Ras, er- (cemetery) 75 Ras, Khirbet er- 403 Rashidiyeh, Tell er- (Lebanon) (map) Rasm, Khirbet er- 1061; 1063 Rehov, Tel XXVIII; XLIV; XLVI; 49; 55-56; 175; 215; 219; 223; 312; 341; 465; 498; 523; 546; 698-700; 766; 820; 853; 968; 974; 1083; 1092; 1131-1132; 1138 Rehovoth 1108 Rephaim, Valley of 399; 774; 1057; 1063 Resafa (Syria) (map) Revadim 384; 465; 498; 570; 644 Rhodes LIII; 353; 358 Rhodos. See Rhodes Ribla (map) Rimah, Tell 190; 208; 223; 350; 598; 603 Rimmon, Horvat (map) Rome LXI; 128; 163; 247; 279; 314; 317; 357; 372; 387; 416; 455; 473; 527; 538; 569; 577; 587; 676; 805; 918; 936; 947-948; 960; 974; 978; 1090-1093; 1122 Rosh Zayit (Ras ez-Zeit), Horvat 44-45; 281; 283; 291; 298; 818; 1020-1022; 1027; 1059; 1131

1202

Rosh, Tel (Galilee) (map) Rujm el-'Abd 466; 827 Rujm el-Henu (East) (map) Rujm el-Kursi 491; 664; 819 Rumeilah, Tell 211 Rumeith, Tell er- 257; 887-888; 1144 Ruqeish, Tell 1048 Ruweiseh (Lebanon) (map) Sabhat Bardawil 782 Safadi, Bir es- 543-544; 547; 645; 653 Safi, Tell es-, see Gath Sahab 754; 769; 798 Sahure 693; 865 Sacidiyeh, Tell es- LXV; 60; 172; 196; 210; 311; 376; 402; 563; 619; 635; 768; 862; 880; 890; 982; 988; 990-991; 998; 1020-1025; 1066; 1084; 1135; 1142 Sakan, Tell es- XXXV Sakçagözü 728; 943 Sakka, Tell 671; 721 Salamis 38; 41; 119; 313; 316; 393-394; 549; 863; 956; 965 Salem 263 Salt Sea. See Dead Sea Samak, Wadi es- 503 Sam'al. See Zincirli Samaria XXIV; XLIII; XLVI; XLVIII-LIII; LVI; LIX; LXI; LXV; 1; 13; 36; 59; 62-63; 75; 90; 96; 103; 105; 120; 127; 142; 147-148; 155-156; 162-163; 172; 192; 194; 196; 202; 249; 257; 262; 265; 268-269; 284; 290-292; 298-299; 302; 305-306; 312; 316; 321; 332; 341; 351; 354; 356; 359; 369-372; 383; 385; 388; 405-406; 424-425; 430; 439; 456; 458; 465-467; 471-472; 474-475; 511; 519; 529-530; 538; 549-551; 553-554; 563; 581; 591-592; 595; 621; 661; 690; 696; 706; 708-709; 727-728; 730-731; 801; 815; 818; 829; 831; 858; 861; 864; 878; 891-892; 931; 943; 966; 968-970; 974-975; 981; 996-997; 1001; 1029-1031; 1049; 1059-1063; 1067; 1087; 1090; 1110; 1134; 1146; 1154 Samarina (Assyrian province) LII Samos 393; 882 Samra, Khirbet es- 1105 Samsat (Turkey, map) Sandahanna, Tell 590 Saggara 60; 67; 607; 624 Sarafand 583 Sardinia 34; 559 Sardis 617; 622; 659; 1048 Sarepta 184; 186–187; 517; 519; 583; 601; 604; 987; 1093; 1142; 1145 Sartaba, Jebel 1031 Sasa 291

Sawda, as- 898 Saww 780

Schedia 947

Scythopolis 982

Seba^c, Tell es-. *See* Tel Beer-Sheba

Sede Boqer 1104

- Sefire LVIII; 784 Seilun, Khirbet. *See* Shiloh
- Sela. Khirbet es- 468: 667: 828
- Sela, Khirbet es- (Jordan) 468; 667; 828
- Selbit. See Shaalbim
- Selenkahiye, Tell 882
- Sepphoris 46; 76; 310; 314; 685-686
- Sera^c, Tel (Shari^ca, Tell esh-) 289; 291; 294; 302; 365; 369; 372; 491; 574; 598; 635; 640; 667;
- 727; 894; 896-897; 1088
- Serabit el-Khadim XXXIX; 505; 534; 631; 652; 819; 823; 898
- Serinhasar 780
- Shaalbim 955
- Sha'ar ha-'Amaqim 13
- Sha'ar hag-Golan 1006
- Shalaf, Tel 823
- Shamiyah 118
- Shari'a, Tell esh-. See Sera', Tel
- Sharon plain 118; 284; 289; 511; 524; 851; 1072; 1155
- Sharuhen 41; 128
- Shavei Zion 519; 828
- Shechem XLIII; LIII; 21–22; 98; 105; 107; 138; 141–142; 147; 168; 170; 218; 261; 299; 305; 341; 457; 568; 585; 605; 725; 784; 792; 796; 899; 903; 905; 929; 936; 967; 1029; 1035; 1040; 1050; 1077; 1080–1081; 1088–1090; 1155
- Sheikh Fadl 1152
- Sheikh Hamad, Tell 672
- Shem, Tel 575
- Shema, Khirbet 409; 947–948; 957
- Shemshara 206; 222
- 200
- Shephelah XXVI; XLVI–XLVII; LI; 1; 15; 141; 155; 237; 284; 289; 291; 296; 403; 456; 511; 519; 593; 635; 752; 855–856; 873; 892; 986; 1011; 1062
- Sheva, Tell. See Tel Beer-Sheba

Shilhah, Horvat 957

- Shiloh. *See* also Khirbet Seilun XLIII; 72; 86; 90; 93; 96–97; 103–104; 106; 201; 279; 290–291; 399; 403; 407; 455–456; 506; 530; 801; 888– 890; 893; 982–983; 1058; 1075; 1093; 1143– 1145
- Shim at-Tasa 656
- Shinar, Land of 1031
- Shiqmim 630; 638–639; 653; 659
- Shiqmona, Tel 143; 151; 157; 159; 186-187;
- 302; 304–305; 365; 371; 382; 397; 405; 456; 470; 575; 583; 797; 1035

Shoham 1003 Shomron 262-263; 406; 589 Shuhara, Khirbet es- 1061 Shuna, Tell esh- 624; 695 Shunem 778 Siddim, Valley of 65 Sidon 91; 101; 106; 120; 127; 262; 264; 268; 271; 369; 372; 519; 574; 578; 581; 786; 803; 967; 985; 988; 999-1000; 1003; 1034; 1040 Siloam, Pool of (Silwan, Birket es-) XLIX; LVIII; 78; 890; 1108; 1113-1114; 1120-1122; 1146 Silwan 97; 142; 589; 995-996; 1005; 1120 Sin, Wilderness of (Wilderness of Zin) 699 Sinai, Mount 897 Sinai, Peninsula XXXV-XXXVI; XXXIX; L; LVII-LVIII; 156; 256; 288; 296; 337-338; 366; 372; 412; 458; 563; 628-629; 631; 652-653; 659; 672; 700; 782; 819; 822; 830; 832; 897-898; 904-905; 1089; 1141 Siphnos 652 Sippar 597; 863; 939-940; 942; 946 Siran, Tell 1095; 1148 Sitna 1108 Socoh, Tel 855; 928 Sodom 162; 937 Sorek, Valley of 45; 72 Spain 34; 273; 352; 559; 575; 701; 867; 1064 Stagira 261 Straton's Tower. See Caesarea Suhu, Land of 54 Sukas, Tell 104; 106; 601 Sultan, Tell es-. See Jericho Sumer 57; 229; 231-232; 322 Summaga, Horvat (map) Susa 20; 28; 204; 320; 979; 1033; 1135 Susiya, Khirbet (map) Sweyhat, Tell es- 882; 1139 Syene 336 Sykaminon 581 Svracuse 75 Syria XX; XXII–XXIII; XXVII–XXVIII; XXXVI–XL; XLV; XLVIII; LII; LIV; LVIII-LIX; LXII-LXIII; LXV; 22; 34; 36; 41; 57-58; 64-65; 74; 76; 78; 80; 82; 93-95; 101-102; 104-105; 107; 118; 122; 131-132; 137; 155; 161; 167; 169-170; 175; 187; 194; 217-218; 220-221; 223-224; 238; 242-244; 258-259; 268; 312; 316-317; 320; 324; 327; 332; 336-337; 340; 342; 346; 359: 367: 371: 375: 377: 381: 408: 410: 426: 457; 489; 499; 504; 507; 512-513; 521; 528; 531; 542-543; 555; 587-588; 595; 597; 604; 608; 628-630; 644; 647; 651; 660; 663; 667; 670-673; 675-676; 688-689; 693; 696; 703; 715; 719-720; 732; 736; 739; 743; 747-748; 751; 765; 773; 775-777; 779; 787; 791-792; 796; 813; 828; 833; 838; 843; 880-882; 893; 898; 927-928; 938-939; 944-946; 965-967;

969; 979-980; 1007-1008; 1012; 1014; 1025; 1028; 1032; 1042-1044; 1047-1048; 1057; 1076-1078; 1086; 1094; 1112; 1138; 1141; 1143-1145; 1154-1155 Taanach (Tell Ta'annek) 10; 17; 59; 63–64; 122; 126; 209; 213; 218; 240; 244; 457; 458; 467; 473; 520; 523; 535; 634; 640; 725; 862; 880; 929; 1015; 1020; 1027; 1028; 1066; 1074; 1083; 1084; 1085; 1089; 1091; 1100; 1112; 1142; 1145; 1155 Ta'annek, Tell. See Taanach Tabal (map) Tabaq, Horvat 314; 1105 Tabor 287-290; 292; 294-295; 978 Tadmor. See Palmyra Tamar 257; 295 Tamassos 92; 105; 119 Tanis 506; 514 Tarshish 867; 1049 Tarsus (map) Tas Silg (Malta) 517 Taurus 53; 641; 908; 937; 976 Tawahin, Wadi 655 Tawilan 523; 562; 570; 619; 622; 862-864; 1144 Tayinat, Tell 22; 220; 633; 640; 787; 790; 796; 799 Teima (Oasis) 667 Teiman, Horvat. See Kuntillet 'Ajrud Tel Aviv XXVI; 17-18; 29; 45; 54; 56; 92; 106-107; 127-128; 162-163; 221; 224; 237; 245; 249; 282-283; 296; 305; 316; 322; 332-333; 343; 369; 371-372; 387; 389; 394-395; 406; 431; 441; 446-447; 455-459; 472; 474; 527-529; 569; 578; 583-584; 594; 607-608; 621-622; 639; 658; 676; 686; 709; 720; 732; 766-767; 769; 7 Tel Te^co 985 Tell, et-. See Beth-Saida Telloh. See Girsu Teman. See Kuntillet 'Ajrud Tepe Sohz 131 Thamad, Wadi ath- 72; 120; 154; 158; 196; 222; 247; 281; 316; 330-332; 370-371; 376; 381; 388; 392; 394; 398; 406; 472; 486; 510; 528; 582; 608; 635; 718; 720; 808; 827; 830; 864; 886; 888; 891; 900; 981; 1030-1031; 1046; 1076; 1090; 1105; 1134; 1142; 1146 Thasos 261; 652 Thebes, Egypt XXI; 257; 350; 373; 377; 410; 412; 609; 617; 651; 689; 775; 782; 946; 979; 1038; 1127; 1148 Thebez 651; 778 Thera 671; 675-676 Thessaloniki 955-956 Tiberias 76; 274; 867

Tigris (river) 84; 270; 690; 1094 Til Barsip 94; 533; 549; 666; 673; 943; 982 Timna XXXIV; XLV; XLVIII; 13; 182; 186-187; 291; 297; 337; 339-340; 343; 363-366; 372; 376; 389; 458; 461; 509; 524; 531; 605-608; 623; 628-629; 631-632; 636-640; 652-659; 780; 782; 824; 830-831; 898; 903; 905; 960; 964; 1014; 1027; 1034; 1079; 1093; 1135 Tirat Yehuda 1061 Tiryns 74 Tirzah. See Tell el-Farah (N) Troy 773-774 Tureiba 288 Tushpa (map) Tuttul. See Tell Bi'a Tweini, Tell 601–602 Tyropoeon Valley 1114; 1121 Tyros XLVIII; 34; 55; 158; 194; 262; 264; 272; 320; 347; 537; 554; 581; 600-601; 620; 637; 731; 773; 781; 866-868; 876; 970; 980; 991; 1004 Ubaid, Tell el- (Iraq) XXII-XXIII; 131; 230; 247; 361; 696; 699; 1042 'Ubeidiyah 271 'Udmu 873 Ugarit LVII-LVIII; 2; 17-19; 21; 58-59; 101; 119; 122; 128; 141; 155; 162-164; 175; 177; 184; 187; 194; 205-206; 216-218; 220-221; 224; 237; 242-245; 250; 269; 280-281; 282; 283; 310-311; 322; 350; 367; 372; 376; 378; 388; 389; 390; 412; 414; 482; 488; 489; 491-493; 496; 504-506; 508; 514-515; 528; 533; 543; 554; 564; 598; 602; 604; 618; 651; 661-663; 702-703; 709; 711; 721-722; 775; 777; 779; 783; 785; 808; 815; 818; 873; 898; 934; 937; 962; 965; 1044; 1050; 1066; 1074; 1130 Ulu Burun LIX; LXII; 348; 357; 559; 570; 631; 637; 640; 710; 773-774; 865; 977; 1044; 1066; 1128-1129 'Umeiri, Tell el- 140; 160; 280; 400; 510; 766; 777; 820; 854; 862; 864; 899; 903 Umm ad-Dananir (map) Umm al-'Amed 105; 168; 430; 517; 656; 712; 716; 804 Umm al-Biyara 862–864 Umm al-Jimal 891 Umm al-Umdan 1061 Umm el-Qanatir (map) Umm Meshrat (survey site WT-40) 376; 388; 605; 978; 981 Umm Tuba 931 Uqair, Tell 670 Ur 37; 120; 205; 227; 346; 361; 462; 597; 617; 623; 663; 668; 680; 686; 775; 869; 1036 Urartu 673; 1053

Uruk (= Warka, Iraq) XIX; XXII-XXIII; LVII; 47; 131–132; 162; 168; 205; 597; 604; 689; 691; 694–695; 768; 807; 1040; 1042; 1051 Usdum, Jabal 782

- Uvdah, valley 490; 898; 1099–1100
- 'Uza, Horvat 291; 298; 1031; 1059–1060; 1105
- Wadi 'Ašur 537: 970
- Wadi Ben-Ya'ir 1106
- Wadi el-Bir (map)
- Wadi el-Bire 1155
- Wadi el-Jaya 1100
- Wadi el-Makuk 165
- Wadi Mujib 369
- Wadi Rajil 1099
- Wajh, al- 656
- Wawiyat, Tell el- 465; 473
- WT-13 (survey site in Jordan) 216; 312; 385; 468; 500; 510; 685; 718; 786; 820; 862; 864; 1076; 1086–1087
- WT-40 see Umm Meshrat
- Yahudiyeh, Tell el- 739
- Yarkon XLIV; 272; 1064
- Yarmouk, valley 503; 601
- Yarmut, Tel 132; 299; 702; 721; 1007; 1043
- Yaruham, Tel 630
- Yavneh XLVII; 25; 29; 215; 217; 219; 222; 224; 250; 467; 684; 1084
- Yavneh-Yam LVIII; 866; 890
- Yehud LII; 263; 268–269; 384; 460; 471; 473; 492; 496; 511; 528–530; 857; 860; 973–974; 1000
- Yeruham, Mount 639
- Yiftahel 693; 918
- Yin^cam, Tel 290
- Yoqneam 50; 369; 375; 978; 1019-1022; 1112
- Yosef, Tel 498
- Yotvata 292
- Zafit, Tel. See Gath (Tell es-Safi)
- Zagros (mountains) 46; 65; 690; 694; 697; 768; 937; 976
- Zakariya, Tell ez- 338; 644; 646
- Zakkur 304; 870; 873; 877
- Zara'a, Tell 174; 509; 530; 718; 720; 827
- Zarqa, Wadi 633; 640; 827; 1014
- Zawi Chemi Shanidar 607
- Zayit, Tell (Shephelah) XLVI; LIV
- Zeraqon, Khirbet ez- 132; 134; 309; 326; 504; 526; 773–774; 791; 844; 861
- Zeror, Tel 220; 385; 636; 807; 986; 1014
- Zin, Wilderness of 699
- Zincirli (Sam³al) LXII; 44; 77; 102–103; 107;
- 220; 260; 272; 489; 531; 533; 549; 660; 664– 665; 678–679; 722; 728; 781; 819; 825–826;

828; 832; 854; 894; 941; 943; 945–946; 982; 1004 Zion, Mount 77; 315; 974 Ziph 855

Zippor, Tel 507; 511; 518; 574; 602; 823; 828; 1088 Ziraʿa, Tell. *See* Zaraʿa, Tell Zorah (map) Zuweyid, Tell ez- (Sinai) 636; 656

4. Index of Subjects abyss 532; 916 acacia 287-294; 296; 373; 978 acid 183; 184; 687; 694-696; 768 acropolis 20; 25; 618; 787; 795; 796; 820; 982; 1028; 1030; 1077; 1081 adornment 164; 350; 352; 556; 564; 568; 834; 858; 1013 aerophone 677; 681-68 agate 334-342; 557 alabaster 195; 198; 335 alabastra 334; 336; 393; 557; 580; 644; 660; 712; 822; 1078; 1089 alcohol 79; 81; 238; 248; 690; 767-769 Aldebaran 909 almond 195; 280; 288; 290-291; 295; 487; 693-694; 698 alphabet 57-59; 431; 840 altar 969; 1086; 1084 amber 333-334; 336-338; 354; 557; 559; 1034 amino acid 687 anatomy 122; 598; 613 ancestor 19; 42; 241; 489-490; 503; 505; 596; 637; 985; 997; 1001 anchor 166; 490; 620; 756; 780; 866; 898; 903 aniconic 61; 517; 667; 788; 819; 829; 857; 899-900; 903; 968;1076; 1088 angel 110; 590; 911; 915 ankh 434; 448; 452; 462; 479; 481-482; 490-481; 505; 514; 534; 607 aphrodisiac 249; 614; 616 apotropaic 29; 116; 212; 228; 313; 353; 420; 449; 562; 564-566; 591-592; 685; 834; 852; 965; 1088 aqueduct 94; 319; 1112 arches 187-189; 192; 324; 739; 775 ark 44; 65; 116; 315; 428; 713; 866; 955; 963; 973; 1054 armor 124; 580; 874; 1124-1125; 1127; 1132; 1136; 1138 army 174; 390; 404; 567; 870; 873; 877-878; 911; 959; 1103; 1109; 1120; 1132-1137 arrow 243; 412; 435; 537; 816; 873; 997; 1079; 1123-1124; 1127; 1129 arrowhead(s) 483; 686; 874; 991; 1123; 1127; 1129; 1131-1136; 1147 ashlar 85; 88; 90-93; 95; 97; 101-104; 190-193; 889; 982; 1029; 1086; 1107 Aspatharia 861 astragalus 773 astralization 662; 912 astrolabes 910 astrology 918 astronomy 110; 906; 911; 915 Atef crown L; 175-176; 466; 490-491; 509-513; 531-537

autumn 12; 14; 107–109; 111; 116; 412; 690; 1072 awl 1017; 1023

axe 533; 630; 1011; 1016; 1020-1022

axle 117-123; 704

baboon 32; 361; 365; 369; 441; 453; 486; 693 ball 744; 833; 921; 1033

ballista 875

balsam 710; 771; 1119

- bamah 796; 801; 930
- banquet 120; 171; 311–312; 378; 435; 462; 481; 545; 678; 828; 1073; 1074
- barb 1123; 1135

barley 1; 10; 13–14; 60; 66–67; 80; 109; 112; 280; 282; 688–693; 697–698; 768;815; 929; 1002; 1069

- barrel 182; 324; 327; 337; 775; 852
- basalt 11; 19; 21; 67; 86; 89; 94; 96; 102–103; 176; 275; 284; 310–311; 334–336; 341; 503; 524; 649; 702; 719; 735; 777; 820; 827; 838; 887; 891; 897–900; 903;1007;1009;1077– 1078; 1099
- basin 76; 183; 186; 203; 205; 209; 211; 213; 485; 542; 617; 671; 703–704; 726; 899; 900; 1007; 1064; 1075–1079; 1084; 1087; 1107– 1109; 1118–1121; 1143
- bead 170; 334; 336; 338–339; 353; 361; 556– 557; 561; 565; 834; 843; 862
- bear 409; 415; 432
- beard 168; 172; 176; 234–235; 252; 368; 374– 378; 380; 387; 411; 460; 465–466; 494; 505– 506; 511–512; 596–597; 601–602; 672; 707; 772; 828; 973; 1086–1087
- bed 240–241; 282;307; 309–313; 315; 385; 465; 592; 703; 706; 778; 823; 1053; 1095
- bee 49-50; 443
- bell(s) 35; 119; 393; 487; 518; 682–683; 685; 1006; 1148

bema 948; 955

- bench 214; 308; 310; 575; 911; 986-987; 992
- bichrome 740; 743–744; 748; 751–752
- bit 118; 121–123; 334
- bit hilani 102; 105; 218; 319; 427; 731–732; 728; 732
- bitumen 64–65; 74; 246; 254; 374; 575; 596; 864; 936
- blessing 228; 381; 476; 478–479; 485; 493; 498; 523–524; 589; 566; 918; 933; 996; 1001; 1071–1073
- blood 335; 416; 687; 785
- blossom 477; 480; 483–484; 534; 537; 577; 943; 1084
- boat 274; 276; 365; 663; 666; 680; 867–968; 977; 968
- bone 30–31; 41–43; 48–49; 52; 118; 122; 165; 181; 195–196; 205; 228; 246; 252; 271; 273;

- 306; 312; 333; 376; 443; 445; 452; 543-
- 544; 556; 558; 581; 583; 597; 604–606; 660;
- 682; 806; 837–838; 843; 853; 885–887; 922;
- 985; 987; 1017; 1019; 1034–1036; 1123;
- 1127;1134; 1143; 1146
- bothros 601
- bovine 120; 122; 125; 225; 432–435; 442–449; 452–455; 485; 520; 591; 791; 843
- bow 42; 44; 122–123; 125; 172; 258; 412; 415; 461; 466; 535–537; 557; 843; 866; 895; 1023– 1024; 1127; 1131–1135; 1138
- bracelet 334; 518; 556; 561; 563–564; 566–568; 619–620; 862; 1088
- braid 70; 72; 375; 381-383
- brazier 218; 1075; 1078; 1082–1082
- bread 27; 66–69; 72; 80–81; 108–109; 230; 248; 260; 274; 278; 281–282; 500; 586–587; 690–692; 697–698; 708; 717–720; 767–769; 811; 815; 882; 933; 1067; 1073
- breast 469; 497-499; 517; 645; 1140
- brick 19; 74; 78; 85–90; 92; 96–97; 188–194; 362; 399; 583; 645–646; 783; 869–870; 940; 1031; 1081; 1085; 1155
- bridle 393
- bull 19; 30; 43–44; 51; 91; 97; 213; 215–217; 419–420; 429; 432–436; 439–440; 467; 486; 505; 510–511518; 520–523; 598; 618; 663– 664; 667; 670–671; 680–681; 788; 796; 820; 823; 869; 895; 900; 909; 965; 1082; 1088
- bull-man 426; 435; 938
- bulla/e 30; 164; 172; 426; 466; 665; 807; 832; 834–835; 850; 854; 858; 944; 968; 1035; 1152
- burial 37–38; 165; 181; 253; 321; 361; 525; 560–562; 571; 601; 621; 673; 713; 786; 819; 891; 984–988; 991–1002; 1085–1086; 1131– 1132; 1155
- burnish 141; 575; 661; 735–736; 738–739; 744; 748; 751; 755–756
- button 843; 1143
- buzz 1033-1034; 1093
- cache 13; 619; 1128–1129; 1131; 1143
- cake 16; 66; 68–69; 72; 467; 633; 912; 1155 calcite 88
- camel 48; 52; 115; 166; 182; 224; 228; 434; 439–440; 471; 813; 921; 1042; 1155
- canal 74; 83–84; 320; 979; 1099; 1107; 1113; 1118–1120
- cannabis 167; 238; 249; 772; 1082
- caper 288-289; 293; 880
- capital 84; 96–97; 101; 104–105; 137; 142; 148; 162; 156; 251; 303; 321; 409; 484; 549; 577; 661; 671; 801; 807; 986; 1044
- caprid 434–437; 439–440; 445; 448–450; 453– 454; 481–485; 498; 524; 843
- caravan 173; 542; 1044; 1047-1048
- caravanserai 958-959

- carbon 224; 373; 690–691; 768; 1013; 1056; 1155
- cardamom 710
- carnelian 348; 557; 562; 566; 618; 838; 843
- casemate 202; 297; 301–304; 323; 727; 980; 1029
- cassia 710; 879; 882
- cat 32–33; 37; 48; 52; 217; 365–366; 376; 420; 436; 476; 485; 520; 565; 543; 1034
- cattle 1; 37; 42–43; 48–51; 224–225; 232; 487; 504; 611; 689; 919; 1052; 1094; 1108–1109
- cavalry 124; 174; 390–391; 396; 1132; 1135; 1137
- cave 918; 984–987; 991–992; 994; 996–997; 1000; 1034; 1087; 1099; 1152
- cedar 88; 92; 290; 295; 321; 598; 693; 732; 781; 977–980; 1047
- cemetery 37; 75; 77; 271; 338; 562; 601; 606; 614; 620; 786; 985; 987–988; 991; 1083
- ceramic 43; 58; 66; 71; 186; 205–206; 209; 216; 219; 225; 281; 352–353; 476; 486; 510; 522; 572; 574; 576; 623; 633; 681; 684; 686; 691; 695–696; 711–712; 717; 733–734; 759; 765; 767–769; 776; 819–820; 862; 885–887; 947; 985; 1078; 1082–1083; 1087; 1140; 1143; 1150–1152
- chair 71; 171; 307–308; 311–312; 660; 939; 966–968; 970; 973
- channel 9; 22; 48; 65; 83; 186; 319–320; 576; 834; 1013; 1086; 1101–1102; 1104–1106– 1107; 1113–1114; 1118; 1121
- chariot 51; 84; 121; 123–129; 211; 323; 389– 394; 408; 434; 438; 440; 444; 453; 460–462; 466; 471; 541; 740; 894; 965; 968; 974; 987; 1033; 1052; 1054; 1127; 1132; 1135–1138
- cereal 11; 14; 230; 280; 649–650; 686–693; 697–698; 816; 919–920; 1005–1006; 1099
- chalice 215; 349; 365; 370–371; 574; 735; 735; 755–756; 759; 1078–1080; 1084
- cheese 47; 224-225; 228-232; 687; 783
- chert 340; 649; 1133
- cherub(im); cherubs 105; 418–420; 423–424– 429; 483–484; 486–487; 482; 829; 973
- chicken 49-50; 52; 201; 512
- chickpea 15; 280; 688; 691; 693; 698
- child 29; 32; 164–165; 173; 232; 234; 254; 278; 377; 460–461; 465; 468; 471; 477; 484–486; 492; 498–499; 510; 512; 516; 518; 535; 563; 567; 601; 607; 610; 641–646; 683–684; 783; 854; 909; 985–986; 1032–1036; 1053–1054; 1070; 1087
- childbed 613
- childbirth 563; 644; 646
- chisel 624; 630–631; 633; 980; 1012; 1016; 1021–1022; 1025
- chordophone 677-678; 680-681
- church 588; 656; 917; 946; 956

- cinnamon 197; 710; 882
- cistern 2; 9; 76–77; 85; 90; 199–201; 203; 239; 598; 781; 1096; 1099–1101; 1103–1105; 1109–1112
- clasp 258; 376; 871; 1026
- clay tablet(s) 57–59; 185; 609; 833; 1146; 1154– 1155
- climate 1; 48; 71; 118; 247; 253; 284; 306; 393; 415–416; 696–697; 700; 816; 918; 1064; 1094; 1141
- cloak 122; 173; 863
- club 30; 532-533; 535; 537; 562
- cobalt 348; 350-352; 354
- cobra 410; 418–420; 423; 425–427; 525; 531; 605; 667
- coffin 296; 373; 530; 617; 619; 988
- coil 70-71; 630; 734; 747; 780; 888
- coin(s) 30; 120; 164; 249; 260–267; 278; 355; 431–343; 435–440; 442; 444–445; 448; 451; 453; 455; 471; 486–487; 511–512; 519; 537; 577; 617; 637; 656; 667; 682; 806–807; 812; 819; 834; 858; 965; 1048
- collared-rim jar(s) 751-752
- colony 110; 352
- column 89; 91–92; 96–98; 101–105; 188–189; 193–194; 200–201; 212; 216–217; 307; 313; 532; 721–722; 725–726; 728; 731–732; 777; 906; 962; 976; 1151–1152; 1154
- comb 234; 347; 376; 415; 546;605; 884; 978
- contract LIX-LX; 58; 265; 706; 811; 903
- conus 861-862
- conoid 30; 33–35; 168; 434; 445; 447; 837; 843; 849; 857
- constellation 906491; 840; 907-910; 915
- contraceptive(s) 641
- contract 57; 265; 706; 811; 903
- cooking 16; 66–67; 69; 184; 279; 282; 650; 717– 719; 734–736; 739–740; 743; 748; 751–752; 755–756; 759; 975; 977; 1078; 1082; 1087
- coral 333-336; 339
- collar 245-246; 306; 365; 540; 561; 751; 920
- coriander 13; 692; 697; 880
- cornelian (see carnelian) 334-342
- cosmetic 195; 228; 335; 370; 383; 443; 445; 540; 545; 604–606; 618; 661–663;707; 711–712; 863
- covenant 38; 113; 315; 713; 784; 904; 1054; 1147
- cowrie 30; 565; 861-862
- craft 1; 71; 130–131; 141; 147; 190; 270; 373; 543–544; 546; 550; 557–560; 561; 564; 557– 558; 618; 620; 634; 680; 682; 703; 717; 731; 781; 783; 788; 833; 835; 837–840; 858; 1011; 1043–1044; 1056
- creation 111; 318; 556; 792; 869; 876; 910; 913–915; 939
- cremation 251-253; 991

- crescent 33; 35; 46; 114; 218; 433–434; 453; 485; 491; 499; 505; 510; 521; 564–565; 568; 596; 644–645; 662; 664; 688; 791; 826–827; 894–896; 899; 914; 960; 965; 1077
- crocodile 410; 433; 437; 439; 441; 444; 446; 448; 451–452; 476; 481; 643
- crown 33; 161; 167; 171; 173; 175–176; 236; 288–291; 293; 366; 452; 465–466; 471; 478– 479; 482; 485; 487; 490491; 506; 509–511; 513–514; 517; 524; 526; 531–537; 568; 592; 664; 1058–1059; 1062
- crucifixion 115; 251-252; 321
- cryptography 440-441; 446; 449; 453-454
- crystal 334–339; 341; 344; 348; 352; 355; 357
- cumin 13; 697; 880-882
- cuneiform 57–59; 65; 110; 181–182; 211; 242; 262; 605; 628; 642–643; 694; 697; 811; 832; 835; 838; 906; 908; 1036; 1148; 1155
- cup 171; 196; 212; 239–240; 243; 353; 365– 366; 371; 460; 493; 575; 702; 1080; 1086
- curse 30; 589; 594; 879; 1072-1073
- curtain 115; 246; 314; 964; 1144
- cylinder 55; 334; 336–337; 341–362; 367; 342; 382; 420; 435–436; 441; 446; 445; 447; 449; 451; 453; 461; 477; 480; 482; 486; 535–536; 596; 665; 667; 680; 832–838; 840; 843–844; 854; 858; 939; 968; 987; 1079–1080
- cymbal 214; 619; 677; 683-685; 1079-1080
- Cypraea annulus 361
- cypress 290-291; 295; 321; 485; 978-980
- dagger 194; 234; 483; 533; 540; 630; 632; 874; 1012; 1016; 1123; 1129; 1131–1132; 1134– 1135; 1147
- dam 1105; 1108
- dancer 462; 467; 682
- date(s) 54; 232; 248; 318; 691; 694; 783
- date palm 291; 478; 483-484; 486; 779; 978
- dea gravida/deae gravidae 176; 460; 468; 516; 518; 644–645
- decree 1148
- dedication LX; 492
- deer 411–412; 415–416; 436; 442; 451; 453; 520; 598; 680
- depression 21–22; 26–27; 307; 572; 1071; 1100; 1105
- desert 17; 58; 256; 287–288; 317–336; 318; 410–411; 429; 532; 568; 621; 628; 651; 667; 686; 1095; 1099; 1105; 1109
- diadem 171; 466; 532; 535; 537
- diaspora 156; 647-648; 955-956; 1042
- dice 238; 240; 262; 370-371; 1033; 1035; 1039
- dill 881-882
- disease(s) 195; 233; 604; 610–612; 616; 998– 999
- disk 33; 68; 113; 206; 213; 260; 275; 353;
 - 426;441; 448-450; 452-453; 460; 478-479;

485-486; 499-500; 505; 514; 523; 531; 535-536; 574-575; 649; 660; 662-663; 667; 736; 740; 759; 791; 828; 843; 855; 862; 895; 899; 928; 938-941; 943-945; 1033; 1051; 1053 dish 226; 232; 273; 863; 887 document 10; 57-63; 65; 110; 122; 185; 225; 265-266; 276; 375; 390; 414; 568; 583; 588; 642; 664; 702-703; 707-708; 814; 833; 920; 937; 940; 1044; 1151-1152 dog 37-38; 40; 47; 52; 101; 434-435; 439; 446; 591-592; 821; 824; 1034 dolmen 898; 985 domestication 42; 46-49; 55; 166; 225; 408; 649; 675; 689; 693; 697-698; 701-702; 1047 donkey 14; 47-48; 51; 224; 437; 439; 476; 504; 704; 921; 1044; 1085 dove 49; 214;320; 411; 444-445; 525; 591 drain 607 drainage 74; 89; 201; 392; 584; 777; 1105 dream 81; 916-917 drill 334; 581; 839; 1012; 1023 drum 214; 271; 466; 500; 514; 563; 677; 683-685; 703; 705-706 drummer 176; 382; 385; 500; 575; 678 duck 32; 196; 370; 445; 447; 453; 486; 545; 711; 808; 843; 1034 dung 69; 87; 89; 249; 579; 582-583; 593; 643; 770; 772; 815; 844; 919; 922; 977 dwarf 234; 287-288; 492; 643; 645 eagle 433; 435; 445; 894-895; 944 earring 335; 366; 518; 556-557; 561-563; 567-568; 618-620 earthquake 297; 611; 678; 776 ebony 543; 554; 977 eclipse 125; 907 electrum 557; 618-618; 660; 812; 843; 1013 elephant 409; 437; 541-543; 550; 553-554 embalming 65; 296; 373 emblem 441; 505; 534; 536; 662-664; 895 emmer 80; 82; 282; 688; 692; 769 Enuma Eliš 905; 908; 910; 912-913 ^oepod 239-241; 243 equid 37-38; 125 ethnographic 11; 14; 42-43; 66; 69; 564; 566; 648; 650; 677; 862; 924; 1011 exchange 49; 125; 164; 260; 266; 270; 348; 350; 539; 560; 617; 619; 627-629; 631; 637; 711; 731; 744; 765; 806; 812; 849; 918; 979; 1007; 1040-1043; 1049; 1050 exile 320; 461; 610; 907; 911; 913; 963; 1061 extispicy 242; 613 fabric 51; 116–116; 165–166; 172–178; 182; 185; 228; 253; 309; 344; 353; 540; 660; 733-

736; 739-740; 759; 884; 1011; 1139-1140;

1144

façade 94; 101; 103; 213; 792; 948; 966 faience 196; 221; 31; 176; 235; 240; 256; 341; 344-347; 349-350; 371; 375; 452; 503; 513-511; 523; 525; 556; 558-560; 592-593; 593; 601; 660; 711-712; 783; 838; 843; 985; 1034-1035; 1078; 1080; 1088 falcon 33; 411; 418-420; 423; 467; 441; 444-446; 449-454; 481; 487; 504; 520; 788; 824; 853-854:973 family 14: 58-59: 61-62: 69: 138: 188: 199: 211; 212; 241; 276; 288; 390; 395; 403; 405; 467; 471; 500; 557; 574; 590; 592-593; 641; 650; 694; 721; 770; 772-773; 776-777; 785; 881; 908; 917; 922; 931; 984; 993; 996-997; 1000; 1002; 1056 farm 51; 689; 1052 farmstead(s) 201; 1028; 1060 faunal 42; 206; 224 favissa 215; 490; 511; 525; 581; 602; 684; 1078; 1084-1085; 1087 feast 38; 116; 320; 974; 1072; 1074 feather(s) 236; 349; 437; 447-448; 499; 531; 966 fermentation 80; 224; 270; 690-691; 694; 768-769; 1066 fertility 96; 214; 318-319; 432; 434; 442; 449; 453; 476; 478; 481-484; 523; 563; 590-593; 686; 693 festival 108-109; 112-113; 115; 232; 296; 1072 fig(s) 294; 694; 1050 figurine(s) 47; 75; 170; 213; 218; 225; 241; 309; 359; 368-369; 382; 384-385; 432; 434; 436; 438; 442; 444; 448; 451; 461-462; 465; 467; 498; 503; 511; 513; 518; 533; 535; 573; 590-591; 624; 645; 681; 684-685; 820; 1079-1080; 1082-1083; 1086-1088; 1131 fittings 118; 247; 306; 313; 393; 540; 553; 621; 837; 97 flake 344 flax 10; 13; 15; 115; 166; 177; 182; 254; 412; 572; 577; 778-779; 884; 886-889; 919; 961 flint 11; 22; 65; 67; 275; 280; 288; 334-336; 342; 359; 607; 649; 1086 flood 38; 112; 611; 698; 701; 1099; 1107; 1113 flute 234; 465; 467; 499; 681; 684 fly 447; 532; 885 footstool 307; 315; 462; 965-967 fortress 44; 59; 85; 98; 156; 198; 273; 297; 301; 324; 326; 331; 363; 366; 369; 510; 585; 587; 728; 786; 792; 799; 958; 1030-1031; 1067; 1081; 1086-1087; 1105-1106 fossil 691; 751 four-room house(s) XLIII; XLVI; L-LI; 202; 396; 727; 777; 959; 995; 1058 frankincense 195; 710; 772

- fresco 168; 471; 669; 671
- frit 31; 344-347; 358-361; 367; 369; 596; 838

frog 32; 447; 843

- fruit 1; 9–10; 15–16; 54; 82; 109; 249; 255; 283; 295; 687; 690–691; 693–694; 696–698; 700–701;768; 921; 929; 1007; 1064–1065; 1069; 1110
- fumigation 770
- funeral 607; 965; 995; 1000-1001
- fur 166; 415
- furnace 617; 623-624; 627-628; 630-631; 633-636; 654
- galbanum 773
- garment 165; 137–138; 170–179; 243; 253–258; 260; 316; 534; 592; 619; 685; 707; 932; 968; 1086; 1143–1144
- gate shrine 490; 898; 900; 903
- gazelle 42–43; 409–411; 415; 431–432; 437; 439; 506; 520; 524; 532; 686; 689; 740; 744; 1153
- genizah 62; 582
- glass 31; 34; 68; 196; 275–276; 333; 336; 338; 344–356; 358–360–361; 445; 541; 543; 556; 558–559; 571;581–582; 592; 711–712; 717; 740; 783; 838; 987; 1034; 1041; 1044; 1078– 1080; 1088
- gluten 373; 690
- glycymeris 861–862
- glyptic 29; 367; 378; 381; 468; 470; 505; 512; 520; 525; 534–535; 663–664; 834–835; 837; 840; 844; 850; 858–859; 894; 896; 910; 914; 943; 965; 967; 971–972
- goat 1; 13; 42–43; 47–51115; 166–167; 182; 199; 207; 224–225; 227; 231; 240; 255–256; 287; 387; 411; 423; 504; 546; 591; 682; 689; 698; 740; 759; 772; 780; 853; 911; 921; 963; 1033; 1084; 1153
- naked goddess 164; 175; 205; 211; 213; 382; 449; 477; 480–484; 491; 497–498; 513; 524; 1081
- grain 1–2; 9–13; 15; 66–69; 71; 80–82; 205; 215; 231–232; 248; 265; 279–282; 359; 393; 479; 482; 485; 558; 648–650; 655; 686–689; 692; 698–700; 708; 776; 806; 815; 881; 919– 920–921; 924; 929; 931–932; 1047; 1064; 1067; 1070; 1072; 1084
- granary 132; 216; 391-392; 751; 890
- grape(s) 1; 10; 13; 15–16; 54; 66; 112; 181; 248; 280; 318; 320; 477; 618; 693–695; 697–698; 702; 767–768; 1064–1066; 1068–1072
- grapevine 475; 693–695; 702–703; 708; 1064– 106
- grave 10; 30; 37; 94; 105; 226; 236; 254; 338; 365; 374; 376; 572; 575; 598; 619–620; 661; 712; 904; 1066
- griffin 418–420; 423–426; 435; 439; 441; 448– 449; 453; 546; 857
- gypsum 88; 94; 189; 246; 669; 672; 1008

- hacksilber 260-261; 619; 807
- hair 51; 96; 167–166; 182; 195; 234; 240; 253– 255; 366; 374; 375–387; 563; 579; 589–590; 597; 601; 604–605; 660; 779–780; 822; 921; 963; 1000; 1034; 1073; 1144; 1153
- hammer 279-280; 649; 843; 889; 1026
- handle 532; 544; 575; 660; 704; 739; 743–744; 747; 755–756; 759–760; 832; 834; 843–844; 655–856; 921; 928–929; 1012–1013; 1015;
 - 1017; 1019–1024; 1129; 1131–1132; 1150
- harbor 262; 274; 581; 930; 947; 1066
- harness 117-118; 392
- harp 678; 680
- healing 38; 78; 195; 248; 468; 493; 566; 592; 607; 609–610; 613–616; 785; 936; 1034
- hedgehog 843
- helmet 174; 466; 469; 496; 531–532; 534; 1125; 1130–1135
- hematite 181–182; 186; 334–336; 338; 341–342; 557; 624; 628; 655; 807
- hemp 166–167; 183; 249; 255; 272; 279; 884; 886–887
- hero 122; 164; 409; 425; 433; 435; 440; 455; 471; 478; 486; 512; 536; 857; 1154
- heron 411; 437; 443; 447-448
- hide 121; 165; 228; 415; 542; 963; 966– 967;1006; 1011–1012
- hieroglyph 30–31; 58–59; 102; 365; 419; 434; 437; 443–446; 449; 452; 532; 544–545; 565; 642; 695; 823; 838; 849; 966; 1148; 1151; 1156
- hippopotamus 415; 437–438; 440; 444; 448; 541; 544; 549; 968
- hoard 215; 251; 510; 523; 533; 560–562; 565; 618; 630; 806–807; 812; 855; 858; 1085; 1088; 1131
- hoe 10; 14; 1017; 1023; 1025
- Holiness Code 904
- honey 16; 54; 66; 226–227; 229; 231; 246; 254; 416; 605; 614; 643; 587; 698; 708; 768–769; 783; 1050; 1070
- hook 275; 278; 415; 987
- horn 47; 51; 197; 273; 545; 682; 914; 1124
- horse 33; 38; 48; 51; 119; 125; 256; 365; 390; 437–438; 440; 449; 451; 453; 466; 468–469; 477; 482; 495; 509; 514; 523; 820; 870; 940; 1015; 1052; 1081; 1085; 1148
- horse and rider figurine(s) 174; 176; 213; 495; 991; 504; 997; 1087–1088
- host of heaven 909; 911-913
- hunt 47; 119; 373; 408–409; 434; 440; 514; 546; 670
- hut 116; 964
- hygiene 73; 77; 582; 784
- hyssop 589; 883
- ibex 42–43; 206; 410; 415; 644; 744; 1153 ibis 418; 441; 444; 447–448

idiophone 683-685

- idolatry 907
- impalement 251-252
- impression 71–72; 119–120; 172; 175; 181; 246; 254; 273; 309; 312; 437; 448–449; 451; 465; 480; 483; 503; 524; 656; 695; 735; 739; 777; 832; 844; 894; 896; 931; 943; 966; 968; 1083; 1151
- impurity 78; 615
- incantation(s) 243; 590; 604; 613; 642–643; 646; 1088
- incense 19–21; 25–27; 195; 205; 212–215;219; 221; 240; 249; 296; 432; 434–440; 442–444; 447; 452; 468; 487; 575; 710; 712; 770; 772; 778; 784; 824; 828; 907; 909; 911; 955; 1075; 1082; 1086–1088
- incised 98; 196; 206; 214–215; 219; 309; 442; 450–452; 468; 485; 541; 543–546; 553; 577; 601; 734; 736; 739; 827; 856; 863; 899; 1036; 1046; 1048; 1156
- infantry 121; 124; 878; 1132–1133; 1135– 1136
- ingot 347-350; 361; 461; 617; 620; 627; 630-631; 1044; 1127
- ink 58; 1147; 1151; 1154–1156
- intercalation 914
- irrigation XXXIII; 2; 9; 319; 656; 690; 697; 1095; 1099; 1105; 1107–1110
- jackal 410; 434; 442; 1038–1039
- jasper 334-337; 340-343; 557; 837; 843; 857
- javelin 120; 122; 125; 991; 1123; 1127; 1131
- juglet 195; 281; 349; 352; 361; 366; 448; 604; 683; 710–712; 735; 739; 743; 747; 756; 759– 760; 768; 1066; 1080; 1084; 1157
- kernos/kernoi 61; 211; 217; 443; 577; 1084
- kiln 81; 92; 346–349; 353–354; 356; 360; 636; 734–735; 783; 1077
- kitchen 231; 280; 318; 694; 718; 1085
- knife/knives 16; 540; 544; 576; 747; 1019; 1024; 1036; 1080; 1122–1123; 1153
- knucklebone(s) 1033–1035; 1039
- kohl 1195-197; 349; 442; 452; 606
- kosher 699; 785
- krater 119; 281; 442; 736; 740; 742–743; 748; 751–752; 755; 760; 987; 1066–1067; 1078; 1083
- lance 412; 415; 442; 1079; 1123
- lapis lazuli 31; 334–337; 338; 341–342; 346– 347; 557–558; 680; 843
- laurel 288; 290; 883
- lead 31; 33–35; 193; 195; 254; 260; 266–267; 271; 275; 348; 360; 434; 590; 617; 620–621; 631; 637; 651–652; 656–657; 807; 812; 1013; 1324; 1135

- leavening agents 68; 690-692; 767
- lentil 280; 688; 693; 987
- letter 1151-1155
- libation 19-20; 205; 211-212; 217-218; 220-
- 221; 1073; 1077; 1085
- library 1152
- lice 604–605
- lily 97; 320; 486–487
- lime 49; 58; 86; 88; 94; 181; 188–189; 193; 344; 351; 354; 373; 559; 669; 734; 776; 872; 975; 977
- limestone 20; 22–23; 25; 34; 67; 74; 86; 88–90; 94; 103–104; 107; 113; 186; 190–193; 195; 208; 219; 254; 275; 312–313; 334–336; 338; 340; 342; 385; 442; 465; 468; 486–487; 503; 505; 509; 511; 517; 596–598; 649; 702; 777; 807–808820; 828; 843; 849; 887; 899; 922; 1009; 1086; 1088; 1143; 1146–1147; 1154
- linen 30; 34; 166169; 177–179; 183; 254–255– 257; 276; 315; 428; 807; 887; 1015; 1141; 1144; 1146; 1151; 1153
- lithic 280; 597
- *lmlk* 449; 451; 460; 752; 756; 812; 814; 838; 844; 855–857; 928–929; 931
- loaf-shaped 67; 191; 899; 903; 1006
- locust 54; 412; 448
- loom 42; 254; 1131; 1139–1144
- loom weight 165; 254; 1139; 1143
- lotus 33; 97; 103–105; 173; 248; 337; 363; 365; 367; 368–370; 436; 448; 462; 465–466; 475–487; 491–492; 533–534; 536; 541; 553; 565; 672; 938–939; 943; 1084
- lunarization 662
- lunate 619
- lyre 214; 312; 382; 385; 438; 444; 449; 462; 467; 677; 678; 680; 684; 1084
- mace 351; 532–533; 597; 655; 895; 1123–1124; 1127
- malachite 182; 195; 334–338; 341–342; 557; 652
- malt 80-81;692
- market 49; 148; 263; 277; 353–355; 702; 808; 827; 924
- marzeah 1066; 1068; 1070; 1073; 1087
- masonry 84–85; 88; 90–91; 95; 97; 190–193; 198; 399; 889; 1113; 1115
- mat 70–72; 585
- Mazzaroth 914
- mazzeboth/massebot XLI; 88; 241; 513; 819;
- 829; 899–900
- measure 261; 266; 817
- membranophone 683
- menhir 898
- menorah 577; 707; 955
- Messiah 701; 708; 916
- midwife 642; 646; 784

- milk 47-48; 51; 54; 181; 224; 226-229; 231-232; 373; 389; 465; 645; 687; 689; 697-698; 744; 932 millstone(s) 65; 67-68; 87; 279-280; 701; 778; 899; 903; 1006; 1009 mine 628-629; 631; 652; 655-657 mineralization 652; 656 miniature 217; 311; 505; 596-597; 601; 606; 717; 819; 835; 1033; 1080-1082 mint 263-264; 266; 882 model 2; 96; 104; 206; 209; 216-217; 242; 309; 312; 445; 452; 498; 529; 592; 630; 684; 917; 1053 mold 90; 189; 191; 217; 350-351; 353-355; 359; 436; 439; 498; 513; 519; 535; 573-577; 611; 624; 630; 636; 919 monkey 32; 433; 437; 441–442; 444; 446; 453; 485; 824; 843 mortar 65; 68; 87; 92; 189; 194; 583; 701; 703; 706; 1007; 1066; 1084 mosaic 76; 91; 310; 314; 349; 351-352; 354; 936; 955; 1069 moth 919 mourning 164; 178-179; 374; 387; 907; 932; 1000-1001; 1083 mouse 47; 843; 919 mudbrick 20-21; 85; 87-88; 91; 94; 161; 188-194; 211; 215; 218; 246; 298-299; 301; 323-325; 328-329; 399; 694; 722; 734; 775-776; 791; 869; 984; 988; 1029; 1031; 1057; 1083; 1137 mummy 373; 531; 822; 1154172; 182 mural 19; 94; 101; 103; 168; 312; 415; 431; 461; 465-466; 478; 493; 532; 540; 557; 560; 596; 660; 669; 725; 965; 968 musician(s) 171; 214-215; 379-380; 460; 462; 465-467; 471; 483; 616; 665; 678; 680; 682-684; 1084 mulberry 618; 620-621 mustard 697; 881 Murex 183-184; 186; 861-862; 1144 myrrh 197; 707; 710; 771-772; 1156 nail 98; 124; 195; 333; 393; 634; 980; 1012-1013; 1017; 1024-1026 naos 216-217; 514 natron 348; 351; 360; 782 Nazirites 1073 necklace 334; 366; 563-564; 566-567; 618; 685; 862 necropolis 38; 888; 896; 1001 needle 165; 254; 258; 271; 273; 275; 604-607; 1012; 1017; 1022; 1025-1026 net 273; 276; 278; 362; 412-413; 546 newborn 77; 792; 641-643; 646-648; 784
- niche 16; 93; 217; 505; 542; 787; 890; 899; 903; 971; 1081; 1084; 1086

- nomad(s) 47; 225; 298; 376–377; 403; 698; 960–964 nomadism 47 nudity 164–165; 168; 491; 509; 517–518 oak 88; 185; 287–295; 579; 977–978 oasis 629; 667; 1155
- obelisk XLV; 115; 172; 205; 378; 409; 535; 898; 902–903; 961
- obsidian 334; 336–338; 605; 607; 660–661; 665; 865; 1008; 1041–1042
- ochre 181-182; 670
- olive(s) 2; 13–16; 69; 71; 88; 112; 185–186; 231; 280; 288–295; 320–321; 572; 576–577; 688; 690; 693; 695; 697–699; 710; 976–978; 1007; 1044; 1050; 1064–1065; 1067; 1069
- omen 58–59; 242; 906; 914
- onager 410; 875
- onion 17; 697; 1006
- opium 248
- oracle(s) 240–241; 912; 938; 1035
- orchard 9; 16; 82; 289–294; 865; 1095
- ore(s) 182; 587; 623–624; 627–629; 633–634; 637; 652–657; 843
- orion 907-909; 915
- orthostat 94–95; 98; 101–103; 190; 192; 247; 324; 524; 598; 664; 678; 722; 728; 777; 787; 824; 828; 889; 943; 1077–1132; 1078; 1132
- ostracon/ostraca 13; 58–60; 59–61; 265; 583; 620; 642; 706; 708; 811–813; 839–840; 931; 1067; 1151; 1153–1156
- ostrich 411; 435; 439; 447–448; 453–454; 510; 520; 532; 863
- oven 66; 68–69; 197; 199–201; 203; 279; 281– 282; 783; 958; 1143
- owl 433; 442; 446; 448-449; 454; 520
- paint 26; 98; 182; 195; 197; 214; 373; 518; 601; 669; 734–736; 740; 744; 747
- palette 195–196; 418; 420; 540; 566; 712; 894; 1007; 1156–1157
- palimpsest(s) 1150; 1152
- palm tree 26; 72; 82; 97; 101; 116; 276; 289; 291–293; 309; 321; 428; 441; 444; 478–479; 482–485; 487; 660; 674; 693; 696–697; 740; 779–780; 817; 821; 978; 1109
- panel 95; 98; 104–105; 172; 310–312; 378; 390; 445; 447; 540; 544–546; 553; 587; 681; 740; 743; 872; 939; 963
- papyrus 31–35; 57–58; 61–63; 65; 72–73; 81– 82; 96; 101; 122; 265; 311; 415; 476–483; 532–535; 537; 583; 604; 642; 832; 864–865; 936; 1047; 1146; 1148–1156
- parchment 31; 580; 1152–1153; 1156
- park 319-320; 409; 1095; 1107-1108
- Passover 82; 108-109; 114-115;769; 1074

- paste 231; 273; 334; 337; 339; 342; 358–361; 369; 373; 560; 733; 843; 863 pastoralism 47; 689; 919
- pea 15; 280; 688; 693
- 100, 200, 000, 095
- pen 199; 202; 545; 958; 1060; 1155–1156 pendant 30; 34–35; 96; 168; 2335–237; 309;
- 334; 337–339; 361; 336–337; 371; 383; 393; 408; 503; 513; 518; 556–559; 562–568; 593; 596; 601; 618–620; 644; 663; 819; 862; 908; 1079–1080; 1088–1089
- pest(s) 16; 919; 922
- pestle 67–68; 279–280; 605;649–650; 701; 703; 1006; 1009
- physician 82; 605; 609-610; 615-616; 936
- physiognomy 492; 771
- pier 93–94; 96–97; 101; 103–104; 193; 302; 323–324; 705–706; 775; 792; 1030
- pig 48–50; 52; 411; 689; 1034
- pigeon 47; 52
- pigment 181–182; 185; 192; 196; 361; 629; 649; 655; 669; 712; 1005–1006; 1008
- pilaster 94-95; 97-98; 101-102; 216
- pillar 14; 33; 51; 85; 90; 93–94; 96; 97–98; 103– 105; 116; 148; 186; 188; 192; 200–202; 215; 255; 307; 313; 391–392; 396; 403; 443; 445; 448; 483; 487; 504; 525; 592; 602; 776–778; 787; 792; 802; 823–824; 890; 900; 924; 933; 1077; 1079; 1085–1086; 1099
- pillar figurine(s) 176; 241; 375; 385; 460; 467; 471; 498–500; 510; 514–515; 590; 683–684; 991; 997; 1086–1087
- pin 165; 173; 246; 258; 338; 584; 886; 1018; 1144
- pine 247–248; 287; 291; 294–295; 321; 431; 475; 546; 693; 978–980; 1015
- pistachio/pistacia 88; 280; 287–289; 290–293; 295; 773; 1050
- pithos 65; 119; 168; 236; 281; 311; 381; 439; 442; 467–468; 672; 680; 719; 759; 1053
- plague 610; 611-612
- planet(s) 905-906; 906-911; 913-914; 916; 955
- plaque 170; 174; 176; 205; 217; 241; 311; 313; 345; 350–351; 366; 369; 383; 385; 423; 433; 442; 452; 462; 465–467; 482–483; 491; 498– 500; 503; 511; 519; 536; 513–514; 644–646; 681; 683; 843; 861; 895; 939; 970; 991; 1075; 1080–1081; 1086; 1147–1148
- plaster 76; 77; 87–92; 188–189; 193–194; 281; 299; 320; 373; 399; 406; 486; 583; 669; 671– 672; 776–777; 840; 874; 922; 936; 1100–1102; 1120
- Pleiades 908–910; 914
- plow 2; 10; 13–14; 47; 51; 686; 689; 906; 931; 1012
- podium 21–22; 90; 92–93; 95; 98; 101; 103; 116; 299; 574; 727–728; 787; 791; 796; 890; 900; 1085–1086

- pole 117; 119; 121; 123; 315; 319; 393; 415; 521; 526; 532; 602; 642; 791; 869–870; 874; 893–894; 897; 960–963
- pollen 249; 320-321; 701; 975-976
- pomegranate 35; 105; 217; 248; 295; 318; 475– 476; 479; 485–487; 510; 534; 565; 579; 671; 693–694; 698–699; 924; 1034; 1070
- pool 9; 73; 76; 78; 82; 203; 320–321; 627; 683; 783; 890–891; 1096; 1099–1100; 1103; 1105; 1107–1108; 1110; 1112–1114; 1117–1121; 1141
- postern 98; 775; 1030
- potash 360; 919
- potsherd 281; 465; 582; 602; 649; 694; 718; 734; 765; 887
- pounder 280
- prayer 467; 588; 604; 615; 938; 947; 1078
- press 16; 72; 186; 703; 705–706; 1068
- priest(s) 35; 61; 113–114; 167–168; 204; 206; 240; 242–243; 263; 315; 342; 471; 487; 491; 500; 530; 537; 564; 594; 647; 719; 854; 857; 940
- prison 587; 651; 854; 916; 1110
- proto-aeolic 97; 103-104; 148; 819
- protome 207; 602
- pulses 274; 280; 506; 688; 693; 697-698
- purity 114; 276; 404; 620; 945; 962
- purification 75; 77; 80; 616; 637; 647; 707; 710; 783–784; 883; 985
- purple 166; 183–186; 255; 258; 348; 351; 387; 428; 487; 568; 581; 740; 1144
- quartz 334–336; 339–340; 342; 344; 348; 358– 359; 838; 843
- queen(s) 68–69; 84; 321; 461–462; 462; 526; 531; 561; 564; 593; 619–620; 692; 694; 772; 910; 912
- quern 67; 80; 280–281; 649–650; 717; 719; 1006
- ram 211; 217; 304; 323; 370; 381; 439; 442; 447–450; 453; 511; 534; 682; 791; 843; 866; 869–871; 873–875; 877; 909; 911; 963; 1073
- ramp 304; 869; 872–877; 890
- rat 47; 919
- rattle 532; 683
- $1000 \text{ m} = 1000 \text{ m} = 10000 \text{ m} = 100000\text{ m} = 1000000\text{ m} = 100000000\text{ m} = 100000000000\text{ m$
- razor 605–606
- Rechabites 1073–1074
- reed 189; 246; 256; 309; 441; 478; 481–482; 735; 775–777; 817; 864–865; 966; 1124; 1156
- remedy/remedies 29; 607; 613-615
- repository 64; 215; 492; 828; 992; 996-998
- resin 195; 336; 338; 373; 694–695; 710; 770; 1082
- rib 1127; 1131; 1133–1134
- ring 68; 186; 211; 217; 248; 366; 533; 556; 561; 563; 567–568; 620; 717–719; 736; 744; 747–748; 760; 834; 858–859; 1019; 1140

- ritual 19–20; 22; 44; 73; 75–78; 82; 95; 108;
- 112; 123; 164; 168; 181; 195; 205–207; 212; 218; 231; 235; 238–244; 254; 319–321; 349– 350; 353; 405; 408–409; 485; 489; 513; 523; 549; 564; 556; 588–594; 596–598; 612; 615– 616; 629; 642; 649; 660; 675–676; 681; 684; 707–708; 733; 740; 765; 772; 781; 784–786; 883; 891; 898; 907; 939–940; 960; 962–963; 985; 988; 998; 1007; 1009; 1073; 1075; 1078; 1119; 1148; 1150; 1155
- rivet 311; 1013; 1015; 1018–1019; 1023; 1026; 1123; 1130; 1133
- road 297; 668; 957; 959; 979; 1049–1050; 1052; 1085
- roller 703; 777; 1051
- rosette(s) 75; 95; 97–98; 102–106; 215; 315– 352; 366; 475–487; 564; 866; 843–844; 857; 929; 1037
- rue 881
- rush 71; 189; 191; 963; 1156
- Sabbath 111; 914; 1050
- saddle 240; 256
- sandal 70–71; 105; 168; 173; 177; 179; 494; 579–580
- sandstone- 67; 86; 359; 649; 656; 898; 1007; 1099
- sapper(s) 304; 870; 874; 877; 1132–1134; 1137
- sarcophagus 205; 310-311; 424; 988
- scale weight 620
- scarab XLI; LXIII; 30–35; 173; 333–342; 358– 362; 367; 382; 420–425; 832–859; 927–928; 941–944; 971; 997; 1078–1079
- scaraboid 30; 32; 34; 120; 168; 174; 353; 441; 467; 503; 835; 839;843–844; 854; 968
- scepter 176; 205; 460; 466; 478; 480–484; 486– 487; 490–491; 493; 505–506; 514; 524; 531– 537; 895; 912
- school 58–59; 275; 500; 588; 1032; 1146; 1149; 1154
- scorpion 235; 418; 432; 435–436; 438–439; 445; 449–450; 453–454; 483; 520; 523–524; 691; 783; 875
- scraper 707
- screw 705-706; 1068-1069; 1099
- scroll 34; 62–63; 110–114; 185; 252; 580; 832; 955; 1072; 1148–1153
- sculpture 94–96; 98; 102; 104; 176; 351; 375; 381; 420; 427; 490; 504; 509; 540; 722; 728; 788; 791; 829; 869; 939; 965; 972; 995
- Sea People(s) 48; 58; 119; 122; 141; 174; 217; 260; 300; 302; 377; 865–866; 1021; 1130; 1136; 1141
- seed 14–15; 248–249; 254; 279; 318; 408; 565; 647; 688; 690; 693–694;697–698; 772–773; 808; 817; 880–883
- seraph(im) 418-419; 427; 429

- serpent 214; 410; 429; 432; 444; 450–451; 424– 425; 592; 605; 607; 828; 897
- sewer 1105
- sexuality 77; 165; 482-483
- shawl 171-172; 175-176; 178; 1143
- sheep 1; 13; 42–43; 46–51; 115; 166; 199; 224– 225; 227; 231–230; 255–256; 287; 442; 504; 591; 689; 1034; 1049; 1084; 1153
- shewbread 309-310; 314; 586; 784
- shield 122–123; 174; 380; 469; 496; 500; 506; 533; 535; 824; 1071; 1125–1126; 1133–1135
- shipwreck 348; 559; 628; 773; 808; 865–866; 1044; 1066; 1128–1129
- shoe 89; 165–167; 171–173; 176–177; 179; 245–247; 579–580; 706
- shrine 43; 117; 205; 208–209; 210–217; 240; 249; 438; 445; 452; 477; 479–480; 490; 498; 511; 517; 519–521; 564; 585; 617; 650; 670; 684–685; 691; 772; 785; 787; 802; 820; 824; 898–900; 903; 924; 929; 932; 940–942; 955; 961; 971; 1057; 1078–1080; 1085; 1087
- shrine model 97; 103-104; 215-216; 483; 1075
- sickle 461; 634; 662; 664; 667; 707; 1012; 1015–1016; 1020; 1024; 1026; 1123; 1129; 1131
- silo 13; 199–200; 690–691; 776; 920; 921–922; 924; 929–931; 1029
- silver 31; 34–35; 98; 168; 215; 255; 258; 260– 267; 366; 468; 503; 513; 520; 533; 557–559; 562–564; 567–568; 577; 589; 617–621; 651– 652; 657; 660; 680; 765; 783; 806–807; 811– 815; 867; 894–895; 964; 996; 1008; 1013; 1044; 1079–1080; 1086; 1148
- singer 462; 467
- situla 176; 492; 510-511; 620; 800; 998
- skeleton 37; 1119; 252; 336; 374; 393; 661; 773; 988
- skin 45; 47; 51; 66; 74; 77; 84; 165; 137; 178; 229–231; 234; 252; 256; 311; 373; 408; 440; 537; 578–579; 611; 613; 684–685; 709; 735; 768; 883; 919–921; 929; 932; 963; 1034; 1065; 1099; 1106; 1111; 1152–1153
- skull(s) 43; 171; 373; 503; 596–598; 601; 607; 778; 820; 985
- slag 583; 617; 624; 627–628; 630; 633–636; 654–656; 783
- sledge 11; 15; 120; 1051
- sling stone (s) 873-874; 1127; 1130; 1133; 1135
- smith 261; 587; 619; 623–624; 634–636; 1014– 1015; 1019; 1023; 1026
- snake 20; 48; 206; 209; 211–214; 218; 234–235; 249; 277–278; 410; 418; 420; 429; 480; 483; 514; 524–525; 532; 534; 591–592; 594; 607; 844; 849; 895; 1079
- snake-goddess 895
- socket 191; 245–246; 298; 597–598; 895; 899– 900; 1016–1017; 1022–1025

šofar 43-44; 682

- soldier 125; 167; 174; 177; 179; 301; 304; 312; 377–378; 460; 462; 468; 471; 564; 567; 580; 703; 869–871; 874; 876–877; 961–962; 1053; 1056; 1067; 1126; 1132–1133; 1135–1136
- Solomonic/Solomon's Temple 110; 247; 387; 817; 890
- spatula 196; 254; 506; 535; 604; 606; 710–712; 1143
- spear 122–123; 125; 271; 439; 466; 480; 533;
- 561; 633; 828; 991; 1080; 1123; 1127–1128; 1131; 1132; 1133–1138
- sphinx 19; 34; 97; 102; 1423–42404; 212–213; 216; 218; 237; 311; 417–420; 423–429; 435– 436; 439; 441; 446; 449–451; 453; 460; 462; 480; 486; 510; 512; 517; 536; 541; 545–546; 672; 791; 802; 828; 852; 965–967; 969; 971– 973; 995
- spindle 165–166; 234; 254; 540; 606; 704; 885– 887; 1007
- spoon 195–196; 383; 445; 475; 484; 545; 605– 606; 710–712
- spout 74–75; 79; 211; 217; 369–370; 435; 369– 370; 432; 435; 440; 572; 574–577; 769; 1084; 1101
- spring (season) 10; 13; 51; 108–110; 112; 115; 226; 411–412; 690
- spring (water) 20; 64; 77; 138; 272; 288; 785; 890; 936; 963; 1094–1096; 1099–1103; 1105– 1120
- stable 50-52; 148; 391-393; 400; 919; 924
- staff 465; 493; 532–535; 537; 667; 886; 938
- staircase 101; 194; 302; 792; 795; 1029; 1080; 1101–1102; 1115–1116
- stamp 236; 262; 273; 312; 337; 340–342; 385; 409; 435; 447–448; 451; 453–454; 476–477; 480–483; 535–536; 680; 832–837; 839–844; 849; 854–858; 921; 928–929; 931
- stand(s) 19–20; 22; 205–207; 211–216; 218– 219; 240; 306; 313–314; 366; 428; 438; 445; 450; 452; 454; 467–468; 483; 487; 498; 523– 524; 550; 577; 587; 602; 1007; 1047; 1075; 1078; 1082–1084; 1087
- statuette 216;235; 312; 367; 369; 371; 436; 465–466; 468; 504; 518; 525; 540; 544; 546; 618; 788; 819–828; 968; 1088
- steatite 333–337; 341–342; 345; 358–361; 557; 597; 838; 843
- stela/stelae XLV–XLVI; LVIII; LXIV; 20; 116; 171; 205; 272; 309; 377–378; 461–462; 478; 490–498; 504–507; 514; 521–523; 533–537; 663–667; 707; 712–716; 787–788; 819–829; 894; 898–904; 943; 967; 970–972; 1053; 1077; 1085–1087; 1127; 1146–1148

stoning 251; 414

stool 306–313; 315; 462; 592; 642; 965–968; 977; 1033

- stopper 254; 483; 832-833
- storax 288; 290; 292; 773
- strainer 42; 80; 619; 668; 767-769; 1066
- straw 12; 15; 49; 69–70; 81; 87; 89; 189; 193; 265; 414; 717; 733–734; 777; 919; 921; 931
- sugar 16; 54; 80; 614; 687; 690; 693–694; 696; 768; 1006
- summer 10; 108; 111; 167; 227; 284; 690; 707; 1066; 1106
- sword 450; 461; 521; 533; 664; 870; 911; 1026; 1086; 1122–1123; 1129–1136; 1138
- sycamore 296; 475
- Tabernacle 108–109; 117; 204; 309; 314; 428; 577; 662; 709; 963–964; 1144
- table 20–21; 27; 201; 205; 208–209; 211; 221; 306–310; 312–315; 481; 504; 586–587; 592; 736; 760; 778; 941; 955; 977; 1033; 1070; 1077; 1082; 1084; 1096; 1101; 1117; 1119
- tablet 30; 57–60; 107; 185; 318; 609; 642; 702; 707–708; 711–712; 832–833; 906; 939–940; 1036; 1072; 1143; 1146–1148; 1152; 1154– 1155
- tamarisk 122; 287-296; 980
- tarpaulins 963
- tax 2; 9; 13; 16; 55; 62; 131; 141; 147; 265; 271; 297; 302; 560; 703; 783; 814–815; 854; 856; 880; 920; 1053; 1154
- tempera 669–671
- temple boy(s) 468; 511; 828; 1034
- terapim 239–243; 602
- terebinth 694-695; 710; 773; 777-778; 1044
- terrace 84; 142; 690; 727–728; 891; 918
- textile 165–166; 183; 186; 253–257; 531; 597; 604; 606; 708; 884; 887; 919; 961; 1141; 1143
- thread 165–166; 182; 606; 884–888; 1139
- threshold 98; 239; 245-247; 565; 787
- tin 265; 348; 617; 619; 621; 623; 628–631; 633; 636; 653; 657; 1013; 1044; 1136
- tithe(s) 920
- tombstone(s) 660; 828
- Torah 34; 948; 955-956; 1152-1153
- treaty 663; 904; 1148
- tree of life 196; 424; 429; 479-480
- tree, sacred 206; 428; 476–484; 486–487; 534; 671; 940
- tribute 172–173; 260; 265; 313; 377–378; 437; 464; 539; 549–550; 621; 770; 856; 861; 1142
- *Tridacna* 196; 381; 444; 485; 712; 861; 863– 864; 939
- tripod 240; 307–308; 310–312; 314; 443; 449– 450; 654; 900; 1007–1009; 1084; 1086
- trumpet 44; 681–682
- tub 73–77; 467
- tube 76; 195; 197; 442; 452; 606; 681–682
- tunnel 775; 814; 870; 1071; 1101–1102; 1112– 1118; 1120

- turquoise 334–337; 339; 341; 348; 361–362; 370; 557; 653
- tuyere 623; 628; 633-636; 654
- tweezer(s) 604-606; 620; 1013; 1017
- twig 87–88; 373; 434; 441; 476–478; 487; 513; 518
- twig goddess 481-482; 513; 1081
- udjat 32-33; 235-236; 592; 843
- Unio 861; 863
- *uraeus* 420; 435; 442; 445–454; 481; 483; 499; 518; 520; 525
- urbanism 129–132; 137; 141–142; 147; 155– 156; 324; 1042–1043; 1062–1063
- urchin 862
- vat 16; 183; 186; 702–703; 705–706; 736; 768; 1035–1066; 1068; 1071
- vault 94; 188–189; 246; 324; 662; 775; 930
- vegetable(s) 1; 9; 13; 17; 65; 77; 181; 183; 185; 212; 225; 232; 254; 279–280; 687; 697; 779; 784; 888; 923; 1107; 1152–1153
- Via Maris 958; 1050
- volute 97; 212–213; 308–309; 311–312; 481; 483; 487; 546; 940
- vow(s) 374; 387; 814; 1076; 1085
- vulture 411; 429; 433; 435–437; 439; 444; 446; 448; 451–452; 531; 582; 670; 894–895
- vulva 477; 480; 524; 644
- wadi 287; 690; 1095; 1100; 1102; 1105–1106; 1118
- warehouse 924; 927; 930–932 warp 70; 976; 1131; 1139–1143
- w3s-staff 532; 534

- wax 55; 246; 254; 387; 533; 627; 630; 1154
- weaving 71; 164-165; 257; 271; 884; 1143
- wheat 10–11; 13–14; 60; 66–67; 112; 229; 280; 282; 688; 690–694; 697–698; 700; 769; 784; 815; 932; 1005; 1050; 1064; 1070
- wheel 117; 119–124; 360; 372; 393; 576; 598; 704; 734–736; 755–756; 839; 874; 885; 973; 1033; 1051–1054; 1096; 1099
- whorl 165; 540; 862; 885-888; 1007
- wig 240; 379; 385-386
- window 62; 93; 95; 98; 104–105; 194; 197; 205; 211–215; 217; 305; 385; 467; 516; 584; 732; 819; 927; 976
- winepress 15; 706; 933; 1066; 1068; 1070-1071
- wings 104; 235; 412; 418–420; 424–427; 525; 553; 672; 855; 938; 940; 945; 1017
- winter 111; 167; 284; 288; 321; 690; 695–696; 1106; 1107; 1113; 1119
- wire 275; 557-558; 590; 839; 1017
- woman at the window 96; 206; 213; 467; 516
- workshop 197; 199; 240; 355; 359; 367; 512; 543–544; 598; 631; 633–635; 734–735; 832; 837–839; 891; 1008; 1014; 1019; 1077– 1078
- yeast 66; 80-82; 690-692; 767-769
- voghurt 230; 689
- yoke 51; 117-124; 393; 637; 945; 1065

zinc 558; 656; 1013

- zodiac 906; 909; 914; 916-917; 955
- zoomorphic 212; 216; 218; 307; 310; 312; 314; 419; 442; 489–489; 503–504; 520; 524–525; 591; 593; 596; 618–619; 683; 807; 898; 1078; 1084; 1086